## Agenda



### **Planning and Zoning Commission**

#### January 15, 2019 6:00 PM City Hall Council Chambers, 200 W. Fifth Street

Assistive listening devices are available upon request for meetings held in the Council Chambers. If an interpreter is needed for deaf or hearing impaired citizens, please call 252-329-4422 (voice) or 252-329-4060 (TDD) no later than two business days prior to the meeting.

- I. Call Meeting To Order
- II. Invocation Michael Overton
- III. Roll Call
- **IV.** Approval of Minutes
  - 1. December 18th 2018

#### V. New Business

- 2. Closure of an Alleyway located on the east side of Cedar Lane and south of East Tenth Street.
- 3. Closure of an Alleyway located on the east side of East Rock Spring Road and south of East Tenth Street

#### **Rezonings**

- 4. Ordinance received from by Happy Trail Farms, LLC to rezone 10.066 acres located between Stantonsburg Road and the Norfolk Southern Railroad and west of the Southwest Bypass from RA20 (Residential-Agricultural) to I (Industry).
- 5. Ordinance requested by Craig F. Goess and Craig M. Goess to rezone 7.687 acres located on the northwestern corner of the intersection of West Arlington Boulevard and Dickinson Avenue from MCG (Medical-General Commercial) to MCH (Medical-Heavy Commercial).
- 6. Ordinance requested by Carolina Penn Investment Group, LLC to rezone a total of 0.939 acres located along West 3rd Street between South Pitt Street and the CSX

- Railroad from CDF (Downtown Commercial Fringe) and R6 (Residential [High Density Multi-family]) to CD (Downtown Commercial).
- 7. Ordinance requested by Bent Creek Farms, LLC to rezone 1.362 acres located along the western right-of-way of Allen Road and 400+/- feet north of Woodridge Park Drive from RA20 (Residential-Agricultural) to CH (Heavy Commercial).
- 8. Ordinance requested by Bobby W. Joyner to rezone 12.943 acres located along the northern right-of-way of East Fire Tower Road and adjacent to Meeting Place Subdivision from RA20 (Residential-Agricultural) to OR (Office-Residential [High Density Multi-family]).

#### Land Use Plan Map Amendment

9. Ordinance initiated by the Greenville City Council to amend the Greenville Future Land Use and Character Map for the area located adjacent to the East Carolina University (ECU) Main Campus roughly between East 5th Street and Shady Lane and 130+/- feet west of Maple Street containing 0.90+/- acres from University/Institutional (UI) to Traditional Neighborhood, Medium-High Density (TNMH).

#### VI. Adjournment

## DRAFT OF MINUTES PROPOSED FOR ADOPTION BY THE GREENVILLE PLANNING AND ZONING COMMISSION

December 18, 2018

The Greenville Planning and Zoning Commission met on the above date at 6:00 pm in Council Chambers of City Hall.

```
Mr. Michael Overton – Chair X

Mr. Doug Schrade – *
Mr. Les Robinson – *
Mr. Kevin Faison - X
Mr. Ken Wilson - *
Mr. Max Ray Joyner III - *
Mr. Michael Overton – Chair X
Ms. Chris Darden – *
Mr. John Collins - *
Mr. Hap Maxwell - *
Mr. Terry King - *
Mr. Chris West - *
```

The members present are denoted by an \* and the members absent are denoted by an X.

PLANNING STAFF: Chantae Gooby, Planner II and Camillia Smith, Secretary

<u>OTHERS PRESENT:</u> Emanuel McGirt, City Attorney; Cathy Meyer, Civil Engineer, and Kelvin Thomas, Communication Technician.

<u>MINUTES:</u> Motion made by Mr. Wilson, seconded by Mr. King, to accept the November 20, 2018 minutes. Motion passed unanimously.

#### **REZONINGS**

ORDINANCE REQUESTED BY BENT CREEK, LLC TO REZONE 2.002 ACRES LOCATED ALONG THE WESTERN RIGHT-OF-WAY OF PORT TERMINAL ROAD AND 750+/- FEET NORTH OF EAST 10TH STREET FROM RA20 (RESIDENTIAL-AGRICULTURAL) TO CH (HEAVY COMMERCIAL) - APPROVED

Ms. Gooby delineated the property. It is located adjacent to The Davis Apartment. Currently, there are two abandoned structures on the property. There are single-family dwellings to the south of the request. This request could generate a net increase in traffic of 42 trips per day. There is a community activity center at the intersection of East 10th Street and Port Terminal Road which is where commercial is anticipated. These areas serve a 3-mile area. The property is not located in a flood hazard area. Under the current zoning, the property could accommodate three (3) single-family residences. Under the proposed zoning, the property could accommodate 17,000 square of commercial space. Retail is not anticipated since the property does not front along East 10<sup>th</sup> Street. The Future Land Use and Character Map recommends commercial (C) at the northwestern corner of the intersection of East 10th Street and Port Terminal Road extending to the north and transitioning to potential conservation/open space (PCOS) toward the river. In staff's opinion, the request is in compliance with Horizons 2026: Greenville's Community Plan and the Future Land Use and Character Map. Staff recommends approval.

Mr. Robinson opened the public hearing.

Attachment Number 1 Page 1 of 4 Item #1

Mr. Mike Baldwin, Baldwin Design Consultants, spoke in favor, on behalf of the applicant. The anticipated use of this property would most likely be a boat or auto repair shop of some sort of flex space. Retail would not be likely due to lack of visibility from 10<sup>th</sup> Street. The area is not on major thoroughfare so there wouldn't be much increase in traffic and there are abandon structures on the property right now.

Mason Dorfman, spoke in opposition, stated that he is an adjacent property owner and doesn't see the need to rezone the property to commercial. It would disrupt the peace of the neighborhood. He doesn't see the need for development on a side street that leads to a boat ramp. I would like to see the homes that are there be repaired and have families in them.

Mr. Baldwin, spoke in rebuttal in favor, he informed the Commission that there is a pending agreement with GUC to bring sewer to the property and that commercial adjacent to residential would require a strict bufferyard, which could be 30 feet wide. The width can reduced to half if there is a 6-foot tall opaque fence.

Mr. Dorfman, spoke in rebuttal in opposition, he doesn't want commercial next door to his property. He is for progress but not on a side street.

Mr. Robinson closed the public meeting.

Motion made by Mr. Joyner, seconded by Mr. Schrade, to recommend approval of the proposed amendment to advise that it is consistent with the Comprehensive Plan and to adopt the staff report which addresses plan consistency and other matters. Voting in favor: Wilson, Joyner, King, Schrade, Darden, and West. Voting in opposition: Collins and Maxwell. Motion passed.

ORDINANCE REQUESTED BY ACP HOLDINGS, LLC TO REZONE A TOTAL OF 14.925 ACRES LOCATED AT THE CURRENT TERMINUS OF ALLEN RIDGE DRIVE FROM OR (OFFICE-RESIDENTIAL [HIGH DENSITY MULTI-FAMILY]) TO R6A-RU (RESIDENTIAL [MEDIUM DENSITY]) - RESTRICTED RESIDENTIAL OVERLAY DISTRICT AND OR (OFFICE-RESIDENTIAL [HIGH DENSITY MULTI-FAMILY]) - APPROVED

	CURRENT ZONING	PROPOSED ZONING	ACREAGE
TRACT 1	R9S	R6A-RU	14.408
TRACT 2	R9S	OR	0.321
TRACT 3	OR	R6A-RU	0.196

Ms. Gooby delineated the property. It is located at the end of Allen Ridge Subdivision. The area is a mix of duplexes and single-family. Commercial is to the north. Since the request is going

Attachment Number 1 Page 2 of 4 Item #1

from single-family to duplexes, a net increase in traffic of 110 trips per day is anticipated. There is a neighborhood activity center at Allen Road and Woodridge Park Road, which is where commercial is anticipated. These areas serve a 1-mile area. It is not located in the Special Flood Hazards Area. The R6A-RU zoning district contains the restricted residential overlay. Since the R6A district allows single-family, duplex and multi-family, the overlay district eliminates the multi-family option. Under the current zoning, the property could accommodate 40 single-family lots. Under the proposed zoning, the property could accommodate 44 duplex lots or (88 units). The Future Land Use and Character Map recommends industrial/logistics (IL) to the north and commercial © to the south along Dickinson Avenue with residential in between. High density residential (HDR) is recommended in the area around the rezoning. The requested R6A-RU is part of the HDR character. In staff's opinion, the request is in compliance with Horizons 2026: Greenville's Community Plan the Future Land Use and Character Map. Staff recommends approval.

Mr. Robinson opened the public hearing.

Mr. Mike Baldwin, Baldwin Design Consultants, spoke in favor, on behalf of the applicant. The requested zoning is compatible to the existing uses. There are duplexes adjacent to the rezoning to the east and single-family to the south. Multi-family is not allowed under the requested R6A-RU zoning district.

Mr. Mike Barnum, spoke in opposition. He stated that he had concerns about the environmental impacts the rezoning would have on the area and what protective measure should be taken.

Mr. Robinson closed the public meeting.

Motion made by Mr. Schrade, seconded by Mr. Collins, to recommend approval of the proposed amendment to advise that it is consistent with the Comprehensive Plan and to adopt the staff report which addresses plan consistency and other matters. Motion passed unanimously.

ORDINANCE RECEIVED FROM BY HAPPY TRAIL FARMS, LLC TO REZONE 10.066 ACRES LOCATED BETWEEN STANTONSBURG ROAD AND THE NORFOLK SOUTHERN RAILROAD AND WEST OF THE SOUTHWEST BYPASS FROM RA20 (RESIDENTIAL-AGRICULTURAL) TO I (INDUSTRY).

Motion made by Mr. Wilson, seconded by Ms. Darden, to continue the item to January 15, 2019. Motion passed unanimously.

Motion to adjourn by Mr. King, seconded by Mr. Maxwell. Motion passed unanimously.

Meeting adjourned at 6:45pm

Attachment Number 1 Page 3 of 4 Item #1

Respectfully

Chantae Gooby, Chief Planner

Attachment Number 1 Page 4 of 4 Item #1



## City of Greenville, North Carolina

Meeting Date: 1/15/2019 Time: 6:00 PM

<u>Title of Item:</u> Closure of an Alleyway located on the east side of Cedar Lane and south of East

Tenth Street.

**Explanation:** Abstract: This item is to consider the closure of an alleyway located on the east

side of Cedar Lane and south of East Tenth Street.

**Explanation:** This item is to consider the closure of an alleyway located on the east side of Cedar Lane and south of East Tenth Street. The street closure map has been reviewed by City staff and Greenville Utilities Commission (GUC). GUC requests an easement over and upon the alleyway for maintenance of

utilities.

**Fiscal Note:** The City receives no Powell Bill funds for maintenance of alleyways. Budgeted

funds for annual maintenance of this alleyway will no longer be required upon the effective date of the Resolution to Close by City Council. The City has incurred the expense of \$4,700 for the preparation of the street closing map.

**Recommendation:** Recommend to City Council the closure of the alleyway located on the east side

of Cedar Lane and south of East Tenth Street.

#### **ATTACHMENTS:**

....

Cedar\_Lane\_Alleyway\_closing\_resolution\_1098894 Cedar Lane Alley

# RESOLUTION NO. \_\_\_\_\_ RESOLUTION OF THE CITY COUNCIL OF THE CITY OF GREENVILLE DECLARING ITS INTENT TO CLOSE AN ALLEYWAY LOCATED ON THE EAST SIDE OF CEDAR LANE AND SOUTH OF E. TENTH STREET

WHEREAS, the City Council intends to close an Alleyway in accordance with the provisions of G.S. 160A-299;

THEREFORE, BE IT RESOLVED by the City Council of the City of Greenville, North Carolina, that it is the intent of the City Council to close said alleyway, more particularly described as follows:

To Wit: Being 20 foot wide alleyway as shown on that plat entitled "Street Closing

Map For 20' Alley - Map Book 8, Page 34", prepared by Rivers &

Associates, Inc.

Location: Lying and being in the City of Greenville, Pitt County, North Carolina and

being located on the east side of Cedar Lane and 172.5 feet south of E.

Tenth Street, and being more particularly described as follows:

Description: BEGINNING at an iron pipe set at the intersection of the eastern right of

way of Cedar Lane with the northern line of a 20' alleyway, with side iron being referenced as N 33°12'43" E to an existing iron pipe located at the intersection of the eastern right of way of Cedar Lane with the southern right of way of East Tenth Street; thence from said BEGINNING POINT and running along the northern boundary of the 20' alleyway,  $S60^{\circ}33'55"E - 206.05'$ to an existing iron pipe; thence  $S60^{\circ}33'55"E -$ 75.00'to an existing iron pipe; thence  $S60^{\circ}33'55"E - 50.01'$ to a mag nail set in the common line with the Tash Dellagatta, et al, property as recorded in Deed Book 3138, Page 356; thence running along the common line with the Dellagatta property, S30°45'43"W - 20.00 feet to an iron pipe set in the southern boundary of the alleyway; thence running along the southern boundary of the alleyway, N60°30'24"W - 115.98'to an existing iron pipe; thence,  $N60^{\circ}24'26''W - 89.93'$ to an existing iron pipe; thence, N60°47'20"W – 126.02'to an iron pipe set in the eastern right of way of Cedar Lane; thence running along the eastern right of way of Cedar Lane, N33°11'10"E - 20.16' to the POINT OF BEGINNING

containing 6,584.2 square feet.

BE IT FURTHER RESOLVED that a public hearing will be held in the Council Chamber, City Hall, Greenville, North Carolina, on the 14<sup>th</sup> day of February, 2019, at 6:00 p.m., to consider the advisability of closing the aforesaid alleyway. At such public hearing, all

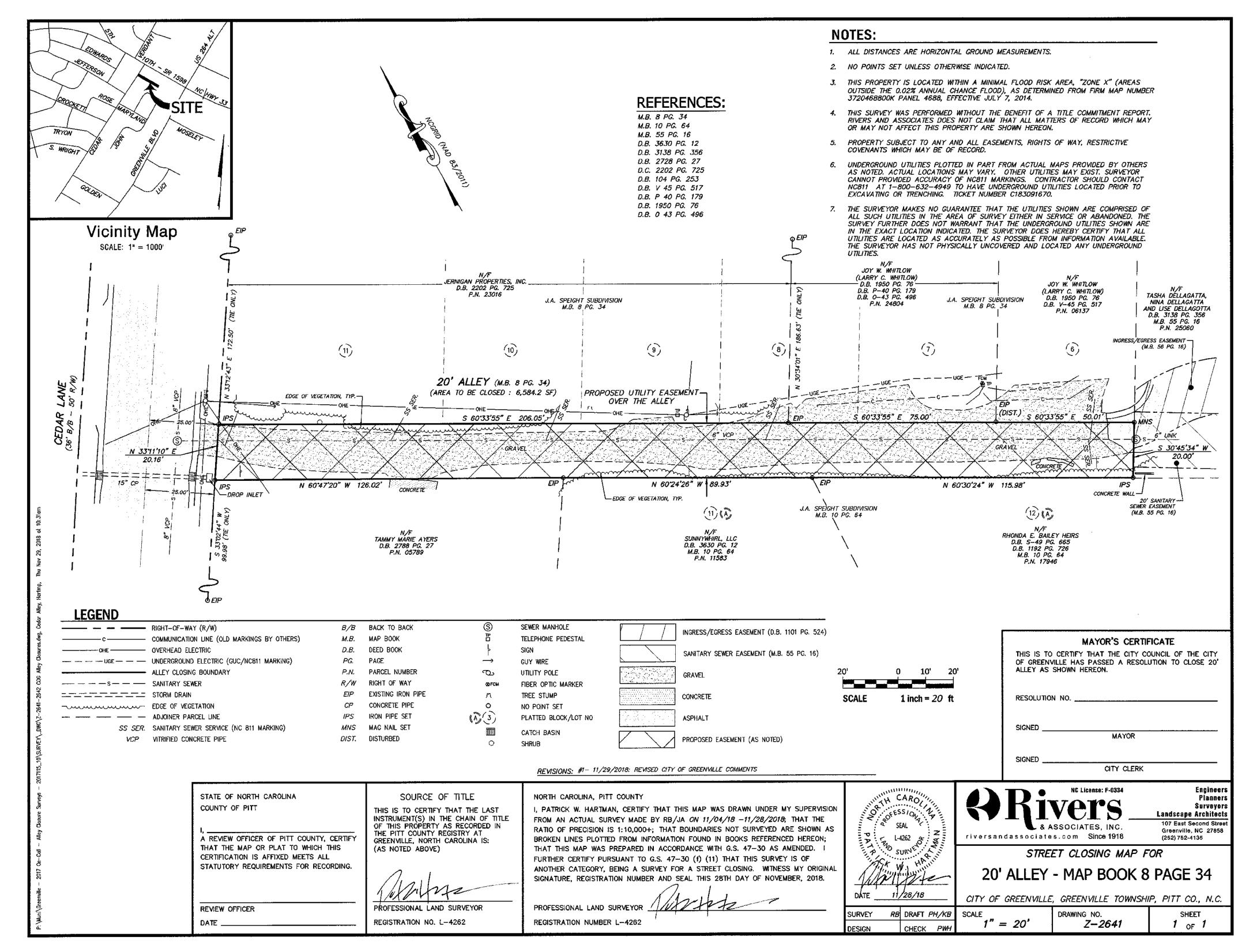
Attachment Number 1 Page 1 of 2 Item #2

objections and suggestions will be duly considered.

BE IT FURTHER RESOLVED that a copy of this resolution be published once a week for four (4) consecutive weeks in The Daily Reflector; that a copy of this resolution be sent by certified mail to the owners of property adjacent to the above described street, as shown on the County tax records, and that a copy of this resolution be posted in at least two (2) places along the portion of the street to be closed.

Duly adopted this the 7th day of January, 2019.	
	P.J. Connelly, Mayor
ATTEST:	
Carol L. Barwick, City Clerk	

Attachment Number 1 Page 2 of 2 Item #2





## City of Greenville, North Carolina

Meeting Date: 1/15/2019 Time: 6:00 PM

**Title of Item:** Closure of an Alleyway located on the east side of East Rock Spring Road and

south of East Tenth Street

**Explanation:** Abstract: This item is to consider the closure an alleyway located on the east

side of East Rock Spring Road and south of East Tenth Street.

**Explanation:** This item is to consider the closure an alleyway located on the east side of East Rock Spring Road and south of East Tenth Street. The street

closure map has been reviewed by City staff and Greenville Utilities Commission (GUC). Staff and GUC request a utility, drainage, and

ingress/egress easement over and upon the alleyway.

**Fiscal Note:** The City receives no Powell Bill funds for maintenance of alleyways. Budgeted

funds for annual maintenance of this alleyway will no longer be required upon the effective date of the Resolution to Close by City Council. The City has paved the alleyway as part of the 2018 resurfacing project at the estimated cost of \$10,000 and has incurred the expense of \$4,600 for the preparation of the

street closing map.

**Recommendation:** Recommend to City Council the closure of the alleyway located on the east side

of East Rock Spring Road and south of East Tenth Street.

#### **ATTACHMENTS:**

.

East\_Rock\_Spring\_Road\_Alley\_Closing\_Resolution\_1098915
East Rock Spring Alley

#### RESOLUTION NO.

## RESOLUTION OF THE CITY COUNCIL OF THE CITY OF GREENVILLE DECLARING ITS INTENT TO CLOSE AN ALLEYWAY LOCATED ON THE EAST SIDE OF EAST ROCK SPRING ROAD AND SOUTH OF E. TENTH STREET

WHEREAS, the City Council intends to close an Alleyway in accordance with the provisions of G.S. 160A-299;

THEREFORE, BE IT RESOLVED by the City Council of the City of Greenville, North Carolina, that it is the intent of the City Council to close said alleyway, more particularly described as follows:

To Wit: Being 20 foot wide alleyway as shown on that plat entitled "Street Closing

Map For 20' Alley - Map Book 3, Page 141", prepared by Rivers &

Associates, Inc.

Location: Lying and being in the City of Greenville, Pitt County, North Carolina and

being located on the east side of East Rock Spring Road and about 360 feet south of E. Tenth Street, and being more particularly described as

follows:

Description: BEGINNING at an existing iron pipe at the intersection of the eastern

right of way of East Rock Spring Road with the northern line of a 20' alleyway, with side iron being referenced as S14°26'24"E from an existing iron pipe located at the northwestern corner of Lot 18, Block B, Rock Spring Park Subdivision; thence from said BEGINNING POINT and running along the northern boundary of the 20' alleyway, N75°24'48"E - 144.05'to an existing iron pipe; thence N75°24'48"E -24.95'to a drill hole set in a concrete parking pad; thence S73°12'55"E – 83.32'to an existing iron pipe in concrete; thence S73°12'55"E – 80.13'to an iron pipe set in, a common corner with the property of East Carolina University; thence running along the common line with East Carolina University, S26°50'55"W – 20.31 feet to an iron pipe set in the southern boundary of the alleyway; thence running along the southern boundary of the alleyway, N73°12'56"W - 153.28'to a mag nail set in the asphalt pavement; thence, S75°24'48"W – 162.96'to an existing iron pipe in the eastern right of way of East Rock Spring Road; thence running along the eastern right of way of East Rock Spring Road, N15°48'15"E – 20.00' to

the POINT OF BEGINNING containing 6,476.9 square feet.

BE IT FURTHER RESOLVED that a public hearing will be held in the Council Chamber, City Hall, Greenville, North Carolina, on the 14<sup>th</sup> day of February, 2019, at 6:00 p.m., to consider the advisability of closing the aforesaid alleyway. At such public hearing, all

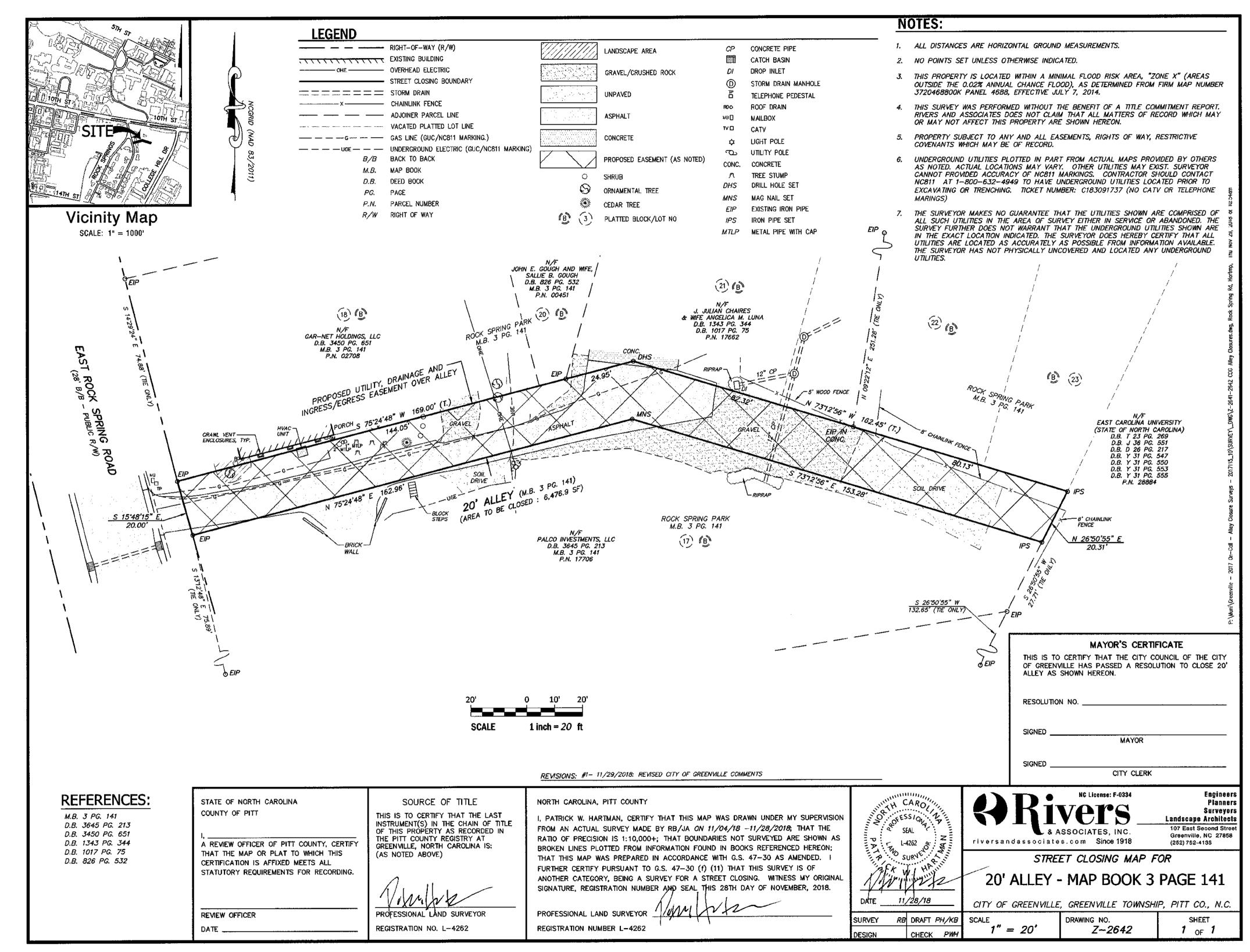
Attachment Number 1 Page 1 of 2 Item #3

objections and suggestions will be duly considered.

BE IT FURTHER RESOLVED that a copy of this resolution be published once a week for four (4) consecutive weeks in The Daily Reflector; that a copy of this resolution be sent by certified mail to the owners of property adjacent to the above described street, as shown on the County tax records, and that a copy of this resolution be posted in at least two (2) places along the portion of the street to be closed.

Duly adopted this the 7th day of January, 2019.	
	P.J. Connelly, Mayor
ATTEST:	
ATTEST.	
Carol L. Barwick, City Clerk	

Attachment Number 1 Page 2 of 2 Item #3





## City of Greenville, North Carolina

Meeting Date: 1/15/2019 Time: 6:00 PM

#### Title of Item:

Ordinance received from by Happy Trail Farms, LLC to rezone 10.066 acres located between Stantonsburg Road and the Norfolk Southern Railroad and west of the Southwest Bypass from RA20 (Residential-Agricultural) to I (Industry).

#### **Explanation:**

**Abstract:** The City has received a request from by Happy Trail Farms, LLC to rezone 10.066 acres located between Stantonsburg Road and the Norfolk Southern Railroad and west of the Southwest Bypass from RA20 (Residential-Agricultural) to I (Industry).

\*\* This item was continued from the December 18, 2018 Planning and Zoning Commission.

#### **Required Notices:**

Planning and Zoning meeting notice (property owner and adjoining property owner letter) mailed on December 31, 2018.

On-site sign(s) posted on December 31, 2018.

City Council public hearing notice (property owner and adjoining property owner letter) mailed - N/A at this time.

Public hearing legal advertisement published - N/A at this time.

#### **Comprehensive Plan:**

The Future Land Use and Character Map recommends office/institutional (OI) at the southwestern corner of the intersection of Stantonsburg Road and the Southwest Bypass transitioning to industry/logistic (IL) to the south and potential conservation/ open space (PCOS) to the west.

#### Office/Institutional

\_

These areas serve as a transition between more intense commercial areas and surrounding neighborhoods. The form of future development should take a more walkable pattern with shorter blocks, buildings near streets, shared parking, and connections to surrounding development.

#### Intent:

- Provide connectivity to nearby uses (paths, streets)
- Locate new buildings near street on at least one side and accommodate parking to the side or rear of buildings; cluster buildings to consolidate and share surface parking
- Improve/provide public realm features such as signs, sidewalks, landscaping
- Reduce access-points into development for pedestrian and vehicular safety

Primary uses:

Office

Institutional/civic

#### Industrial/Logistics

Area is characterized by warehouses and light manufacturing operations and related office uses. It includes the Greenville Industrial Park, airport area, and Southwest Bypass Corridor.

#### Intent:

- Encourage expansion of light industrial, assembly and research uses
- Encourage the use of higher-quality building materials and landscaping for highly-visible sites

Primary uses:

Industrial

Light industrial

Research and assembly

Warehousing

Secondary uses:

Office

Commercial

#### Potential Conservation/Open Space

Potential conservation/open space land is typically located in areas that contain existing parkland, needed land buffers, exhibit potential for flooding, or are deemed inappropriate for development due to physical or environmental barriers. Some land within this area may not contain barriers to development, or there may be reasonable mitigation. Site analysis is needed to determine development capabilities in these areas.

The Future Land Use and Character Map identifies certain areas as potential conservation/open space. Much of this area is designated based upon data on flood-prone land and environmental constraints that may not correspond precisely with conditions on the ground. Seeing an area designated this way is the beginning of a conversation. When considering rezoning requests or other development proposals, some areas classified as potential conservation/open space may be determined not to contain anticipated limitations on development, or that existing concerns can reasonably be mitigated. In such cases, the future preferred land use should be based on adjacent Land Use and Character designations, contextual considerations, and the general policies of the comprehensive plan.

#### Intent:

- Conserve environmentally-sensitive land
- Buffer incompatible land uses with open space
- Provide open space network through the city for recreation
- Conservation/open space buffers adjacent to industrial development should be maintained at a width based on the type of industry and its potential to create compatibility problems
- Greenways and greenway connectors should be maintained to be consistent with the Greenway Plan.

#### **Thoroughfare/Traffic Report Summary (PWD - Engineering Division):**

Based on the analysis comparing the existing zoning (335 daily trips) and requested rezoning, the proposed rezoning classification could generate approximately 209 trips to and from the site on Stantonsburg Road, which is a net *decrease* of 126 trips per day. Since the traffic analysis for the requested rezoning indicates that the proposal would generate less traffic then the existing zoning, a traffic volume report was not generated.

During the review process, measures to mitigate traffic impacts will be determined.

#### **History/Background:**

In 2001, the subject property was part of a large-scale extra-territorial jurisdiction (ETJ) extension and was zoned its current zoning.

There was a Future Land Use and Character Map Amendment associated with this request to amend the Future Land Use and Character Map for 10.066 acres from the Office/Institutional (OI) land use character to the Industry/Logistics (IL) land use character for the property located between Stantonsburg Road and the Norfolk Southern Railroad and west of the Southwest Bypass.

At its December 13, 2018 meeting, City Council denied the amendment.

#### **Present Land Use:**

Farmland

#### Water/Sewer:

Water will be provided by Bell Arthur Water Corporation. However, sanitary sewer is not currently available.

#### **Historic Sites:**

There are no known effects on historic sites.

#### **Environmental Conditions/Constraints:**

The property is located in the Greens Mill Run Watershed. If stormwater rules applies, it would require 10-year detention and nitrogen and phosphorous reduction. It is not located in the Special Flood Hazards Area. Therefore, development is not subject to the Flood Damage Prevention Ordinance.

#### **Surrounding Land Uses and Zoning:**

North: RA20 - Four (4) vacant lots East: I - Pitt County Landfill West: RA20 - One (1) vacant lot

#### **Density Estimates:**

Under the current zoning, the site could accommodate 30-35 single-family lots.

Under the proposed category, the site could yield 58,800+/- square feet of industrial/warehouse space.

The anticipated build-out time is 2-3 years.

#### **Fiscal Note:** No cost to the City.

#### **Recommendation:**

In staff's opinion, the request is <u>not in compliance</u> with <u>Horizons 2026:</u> <u>Greenville's Community Plan</u> and the Future Land Use and Character Map. Therefore, staff recommends denial.

"Not in compliance with the comprehensive plan" should be construed as meaning the requested zoning is (i) is specifically noncompliant with plan objectives and recommendations including the range of allowable uses in the

proposed zone, etc... and/or is of a scale, dimension, configuration or location that is not objectively in keeping with plan intent and (ii) does not promote or preserve the desired urban form. The requested zoning is considered undesirable and not in the public interest, and <u>staff recommends</u> denial of the requested rezoning.

If the Planning and Zoning Commission determines to recommend approval of the request, in order to comply with statutory requirements, it is recommended that the motion be as follows:

"Motion to recommend approval of the proposed rezoning, to advise that, although the proposed amendment is not consistent with the comprehensive plan, in this instance it is an appropriate zoning classification, and to adopt the staff report which addresses plan consistency."

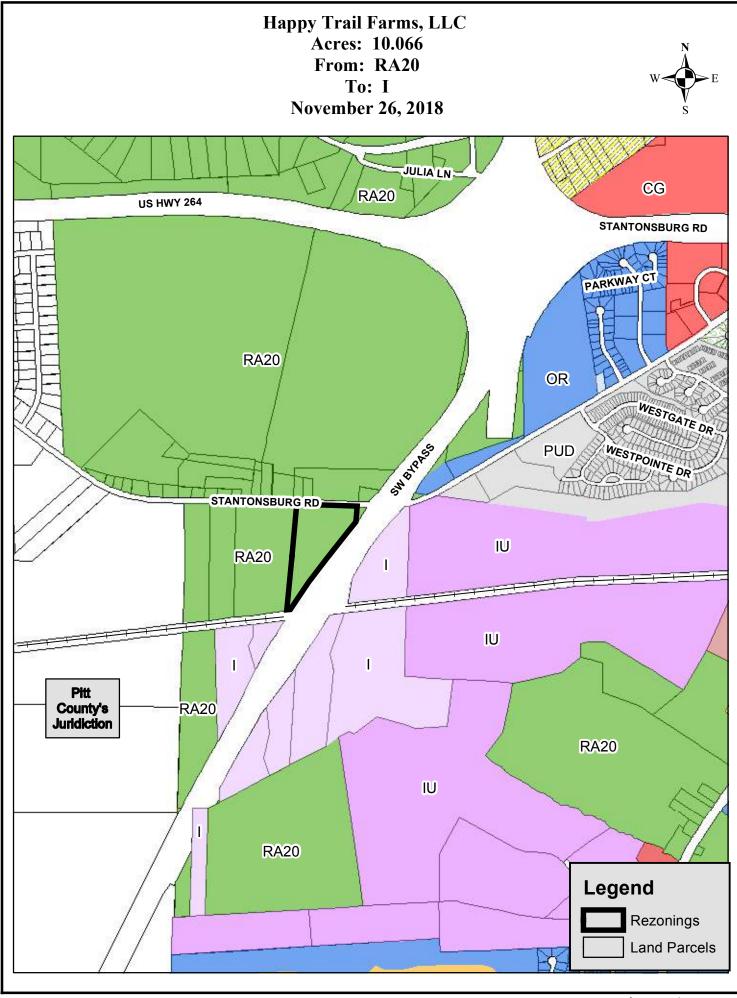
If the Planning and Zoning Commission determines to recommend denial of the request, in order to comply with statutory requirements, it is recommended that the motion be as follows:

"Motion to recommend denial of the proposed rezoning, to advise that it is inconsistent with the comprehensive plan, and to adopt the staff report which addresses plan consistency and other matters."

Note: In addition to the other criteria, the Planning and Zoning Commission and City Council shall consider the entire range of permitted and special uses for the existing and proposed zoning districts as listed under Title 9, Chapter 4, Article D of the Greenville City Code.

#### **ATTACHMENTS:**

Attachments



Attachment Number 1 Page 1 of 11 Item #4

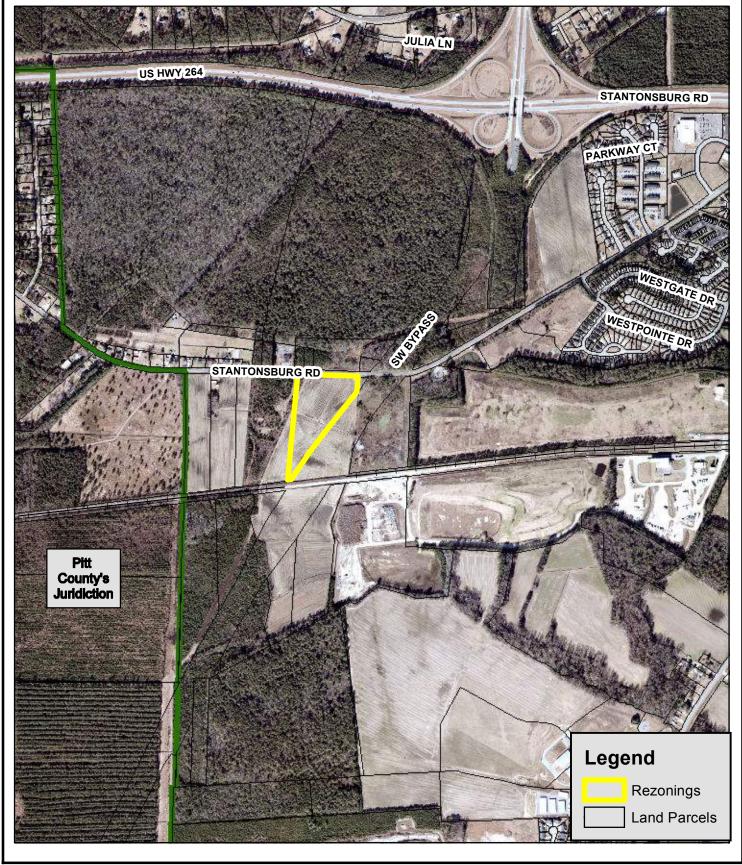
Happy Trail Farms, LLC

Acres: 10.066 From: RA20

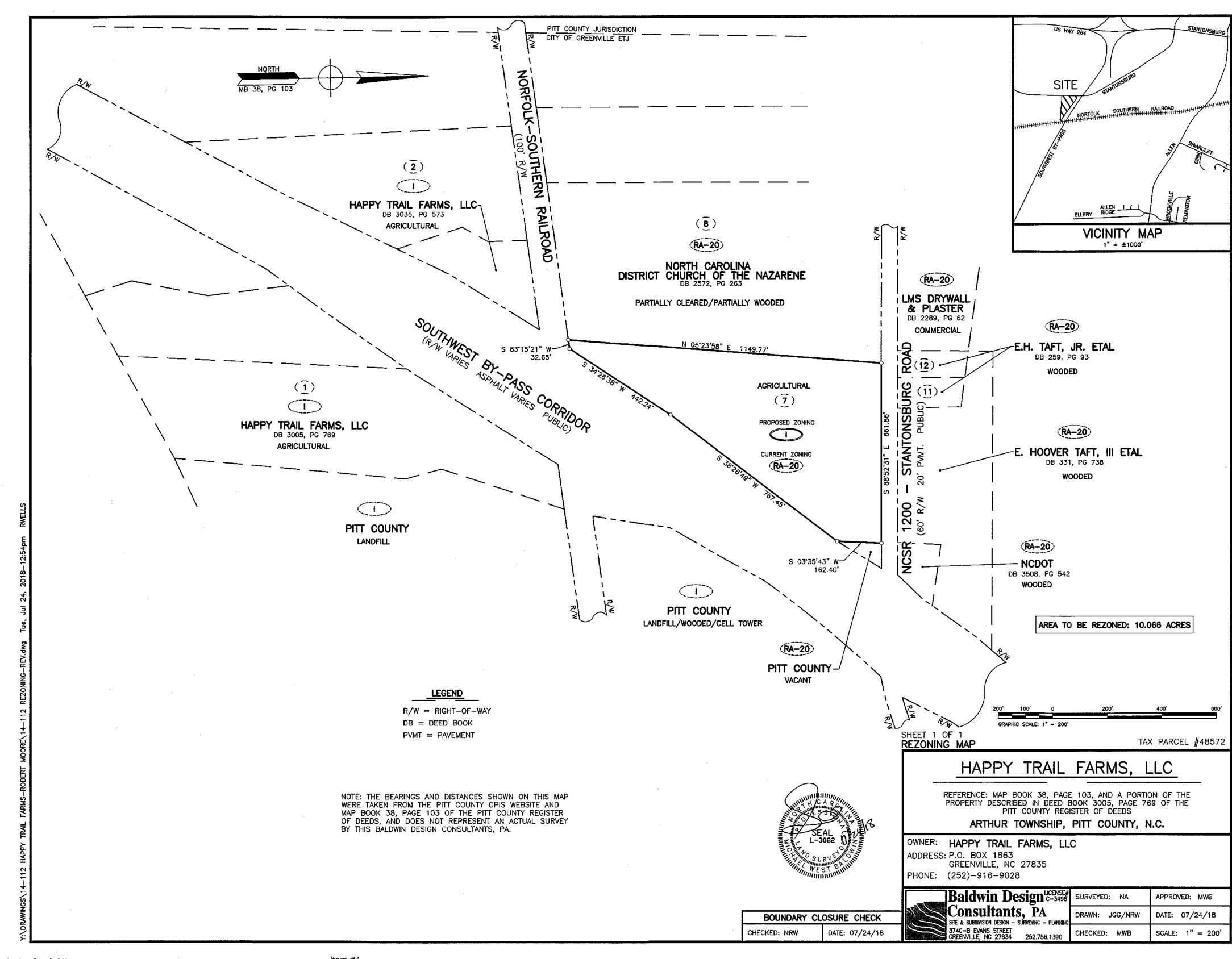
To: I

**November 26, 2018** 





Attachment Number 1 Page 2 of 11 Item #4



	EXISTING ZONING
	RA20 (RESIDENTIAL-AGRICULTURAL) - PERMITTED USES
(1) General	
	Accessory use or building
	On-premise signs per Article N
(2) Residential	, , , , , , , , , , , , , , , , , , , ,
a.	Single-family dwelling
b(1).	Master Plan Community per Article J
f.	Residential cluster development per Article M
k.	Family care homes (see also 9-4-103)
q.	Room renting
(3) Home Occupation	ns - None
(4) Governmental	
b.	City of Greenville municipal government building or use (see also section 9-4-103)
(5) Agricultural/Mini	ng
a.	Farming; agricultural, horticulture, forestry (see also section 9-4-103)
C.	Wayside market for farm products produced on-site
	Kennel (see also section 9-4-103)
	Stable; horse only (see also section 9-4-103)
	Stable; per definition (see also section 9-4-103)
	Animal boarding not otherwise listed; outside facility, as an accessory or principal use
I.	Beekeeping; minor use (see also section 9-4-103)
(6) Recreational/Ent	
	Public park or recreational facility
g.	Private noncommercial park or recreational facility
(7) Office/Financial/I	Medical - None
(8) Services	
0.	Church or place of worship (see also section 9-4-103)
(9) Repair - None	
(10) Retail Trade - No	one
(11) Wholesale/Rent	al/Vehicle-Mobile Home Trade - None
(12) Construction	
C.	Construction office; temporary, inclding modular office (see also section 9-4-103)
(13) Transportation -	- None
(14) Manufacturing/	Warehousing - None
(15) Other Activities	(not otherwise listed - all categories) - None
	RA20 (RESIDENTIAL-AGRICULTURAL) - SPECIAL USES
(1) General - None	
(2) Residential	
b.	Two-family attached dwelling (duplex)
g.	Mobile home (see also section 9-4-103)
n.	Retirement center or home

Attachment Number 1 Page 4 of 11 Item #4

0	Nursing, convalescent or matenity home; major care facility
	Nursing, convalescent or materity home; minor care facility
(3) Home Occupation	
	Home occupation; not otherwise listed
	Home occupation; barber and beauty shop
	Home occupation; manicure, pedicure or facial salon
(4) Governmental	Home occupation, manicule, pealoure or rudial salon
<u> </u>	Public utility building or use
(5) Agricultural/Minir	
	Greenhouse or plant nursery; including acessory sales
	Beekeeping; major use
	Solar energy facility
(6) Recreational/Ente	
	Golf course; 18-hole regulation length (see also section 9-4-103)
a(1).	Golf course; 9-hole regulation length (see also section 9-4-103)
c(1).	Tennis club; indoor and outdoor facilities
(7) Office/Financial/N	Medical - None
(8) Services	
a.	Child day care facilities
b.	Adult day care facilities
d.	Cemetery
g.	School; junior and senior high (see also section 9-4-103)
h.	School; elementary (see also section 9-4-103)
i.	School; nursery and kindergarten (see also section 9-4-103)
(9) Repair - None	
(10) Retail Trade - No	ne
(11) Wholesale/Renta	al/Vehicle-Mobile Home Trade - None
(12) Construction - N	one
(13) Transportation -	None
(14) Manufacturing/\	Warehousing - None
(15) Other Activities (	not otherwise listed - all categories) - None
	PROPOSED ZONING
	I (INDUSTRY) - PERMITTED USES
(1) General	
a.	Accessory use or building
b.	Internal service facilities
C.	On-premise signs per Article N
d.	Off-premise signs per Article N
	Temporary uses; of listed district uses
	Retail sales; incidental
g.	Incidental assembly of products sold at retail or wholesale as an accessory to principal
	uses
(2) Residential - None	
(3) Home Occupation	s - None
(4) Governmental	
a.	Public utility building or use

Attachment Number 1 Page 5 of 11 Item #4

b.	City of Greenville municipal government building or use (see also section 9-4-103)
C.	County or state government building or use not otherwise listed; excluding outside
C.	storage and major or minor repair
Ь	Federal government building or use
	County government operation center
(5) Agricultural/Mini	
	Farming; agricultural, horticulture, forestry (see also section 9-4-103)
b.	Greenhouse or plant nursery; including accessory sales
e.	Kennel (see also section 9-4-103)
f.	Stable; horse only (see also section 9-4-103)
g.	Stable; per definition (see also section 9-4-103)
h.	Animal boarding not otherwise listed; outside facility, as an accessory or principal use
i.	Livestock sales pavilion, auditorium, yard, distribution or transhipment facility
j.	Quarrying, mining, excavation and works including material storage and distribution; sand, stone gravel
I.	Beekeeping; minor use (see also section 9-4-103)
(6) Recreational/Ente	ertainment
f.	Public park or recreational facility
g.	Private noncommercial park or recreational facility
m(1).	Dining and entertainment establishment (see also section 9-4-103)
n.	Circus, carnival, or fair
(7) Office/Financial/N	
	Operation/processing center
	Office; customer service, not otherwise listed, including accessory service delivery
	vehicle parking and indoor storage
σ	Catalogue processing center
(8) Services	Catalogue processing center
	Auditorium
	Hotel, motel bed and breakfast inn; limited stay lodging (see also residential quarters
3.	for resident manager, supervisor or caretaker and section 9-4-103)
y.	TV and/or radio broadcast facilities, including receiving and transmission equipment and towers or cellular telephone and wireless communication towers
	and towers or cellular telephone and wireless communication towers
Z.	Printing or publishing service including graphic art, maps, newspapers, magazines and
	books
aa.	Catering service including food preparation (see also restaurant; conventional and fast
	food)
gg.	Vocational rehabilitation center
nn.	Industrial laundries
(9) Repair	
	Major repair; as an accessory or principal use
	Minor repair; as an accessory or principal use
	Upholsterer; automobile, truck, boat, or other vehicle, trailer or van

Attachment Number 1 Page 6 of 11 Item #4

d.	Upholsterer; furniture
e.	Furniture refinishing, stripping, or repair facility
f.	Appliance; household and office equipment repair
h.	Appliance; commercial and industrial equipment repair not otherwise listed
(10) Retail Trade	
b.	Gasoline or automotive fuel sales; accessory or principal use, retail
h.	Restaurant; conventional
i.	Restaurant; fast food
CC.	Farm supply and commercial implement sales
dd.	Industrial implement, machinery or tool sales
(11) Wholesale/Rent	al/Vehicle-Mobile Home Trade
a.	Wholesale; durable and nondurable goods, not otherwise listed
d.	Rental of automobiles, noncommercial trucks or trailers, recreational vehicles,
	motorcycles and boats
e.	Rental of tractors and/or trailers, or other commercial or industrial vehicles or
	machinery
(12) Construction	
b.	Licensed contractor; general electrical, plumbing, mechanical, etc including outside
	storage
C.	Construction office; temporary, including modular office (see also section 9-4-103)
d.	Building supply; lumber and materials sales, plumbing and/or electrical supply
	including outdoor sales
(13) Transportation	
	Railroad freight or distribution and/or passenger station
d.	Truck terminal or distribution center
e.	Parcel delivery service
f.	Ambulance service
g.	Airport and related activities; private
h.	Parking lot or structure; principal use
(14) Manufacturing/	Warehousing
a.	Ice plant and freezer lockers
b.	Dairy; production, storage, and shipment facilities
C.	Bakery; production, storage, and shipment facilities
d.	Stone or monument cutting, engraving
e.	Mobile home repair or rework facility; no sales allowed
g.	Cabinet, woodwork or frame shop; excluding furniture manufacturing or upholstery
h.	Engraving; metal, glass or wood
	Moving and storage; including outside storage
	Mini-storage warehouse, household; excluding outside storage
	Warehouse or mini-storage warehouse, commercial or industrial; including outside
	storage
m.	Warehouse; accessory to approved commercial or industrial uses within the district;
	excluding outside storage
n.	Petroleum (bulk) storage facility; excluding retail sales

Attachment Number 1 Page 7 of 11 Item #4

0.	Feed and grain elevator, mixing, redrying, storage or sales facility
p.	Tobacco redrying or processing plant
q.	Fertilizer or lime manufacture or bulk storage
r.	Manufacturing of acid, toxic chemicals or other hazardous materials or explosive
	products not otherwise listed
S.	Manufacture of nonhazardous products; general, including nonhazardous and nontoxic
	chemicals and/or materials not otherwise listed
t.	Manufacture of nonhazardous medical supplies or medical products, including
	distribution
u.	Tire recapping or retreading plant
V.	Bottling or packing plant for nonhazardous materials or products
W.	Bottling or packing plant for hazardous, flammable or explosive materials or products
у.	Recycling collection station or facilities
Z.	Metallurgy, steel fabrication, welding
	Meat, poultry, or fish processing or packing plant
bb.	Slaughterhouse
CC.	Manufacture of pharmaceutical, biological, botanical, medicinal, and cosmetic
	products, and related materials
(15) Other Activities	(not otherwise listed - all categories) - None
	I (INDUSTRY) - SPECIAL USES
(1) General - None	,
(2) Residential	
i.	Residential quarters for resident manager, supervisor or caretaker; excluding mobile
	home
j.	Residential quarters for resident manager, supervisor or caretaker; including mobile
	home
(3) Home Occupation	ns - None
(4) Governmental	
f.	Correctional facility
(5) Agricultural/Minii	ng
m.	Beekeeping; major use
(6) Recreational/Ente	
e.	Miniature golf or putt-putt course
	Commercial recreation; indoor and outdoor, not otherwise listed
	Firearm ranges; indoor ot outdoor
(7) Office/Financial/N	
	Office; professional and business, not otherwise listed
(8) Services	
	Child day care facilities
	Adult day care facilities
	Convention center; private
	Hotel, motel bed and breakfast inn; extended stay lodging (see also residential
]	quarters for resident manager, supervisor or caretaker and section 9-4-103)
	, , , , , , , , , , , , , , , , , , , ,
(9) Repair - None	
1-,	

Attachment Number 1 Page 8 of 11 Item #4

(10) Retail Trade	
j.	Restaurant and/or dining and entertainment establishment; regulated outdoor
	activities
(11) Wholesale/Rent	al/Vehicle-Mobile Home Trade - None
g.	Mobile home sales including accessory mobile home office
(12) Construction - N	one
(13) Transportation -	None
(14) Manufacturing/	Warehousing
f.	Junkyard, automobile graveyard or materials reclamation facility
X.	Sanitary landfill or incinerator; public or private
(15) Other Activities	(not otherwise listed - all categories)
C.	Other activities; commercial services not otherwise listed
e.	Other activities; industrial uses not otherwise listed

Attachment Number 1 Page 9 of 11 Item #4

#### BUFFERYARD SETBACK AND VEGETATION SCREENING CHART

For Illustrative Purposes Only

Bufferyard Requirments: Match proposed land use with adjacent permitted land use or adjacent vacant zone/nonconforming use to determine applicable bufferyard.

PROPOSED LAND USE CLASS (#)		ADJACENT	PERMITTED LAND U	SE CLASS (#)		The Control of the Co	ACANT ZONE OR FORMING USE	PUBLIC/PRIVATE STREETS OR R.R.
	Single-Family Residential (1)	Multi-Family Residential (2)	Office/Institutional, light Commercial, Service (3)	Heavy Commercial, Light Industry (4)	Heavy Industrial (5)	Residential (1) - (2)	Non-Residential (3) - (5)	
Multi-Family Development (2)	С	В	В.	В	В	С	В	А
Office/Institutional, Light Commercial, Service (3)	۵	D	В	В	В	D	В	А
Heavy Commercial, Light Industry (4)	E	E	В	В	В	Е	В	А
Heavy Industrial (5)	F	F	В	В	В	F	В	А

Lot Size	Width	For every 100 linear feet
Less than 25,000 sq.ft.	4'	2 large street trees
25,000 to 175,000 sq.ft.	6'	2 large street trees
Over 175,000 sq.ft.	10'	2 large street trees

Bufferyard B (no scr	een required)
Lot Size	Width
Less than 25,000 sq.ft.	4.
25,000 to 175,000 sq.ft.	6'
Over 175,000 sq.ft.	10'

Bufferyard C (screen required)		
Width	For every 100 linear feet	
10'	3 large evergreen trees 4 small evergreens 16 evergreen shrubs	

Where a fence or evergreen hedge (additional materials) is provided, the bufferyard width may be reduced to eight (8) feet.

Width	For every 100 linear feet	
30'	6 large evergreen trees 8 small evergreens 26 evergreen shrubs	

Bufferyard width may be reduced by fifty (50%) percent if a fence, evergreen hedge (additional material) or earth berm is provided.

Bufferyard D (screen required)			
Width	For every 100 linear feet		
20'	4 large evergreen trees 6 small evergreens 16 evergreen shrubs		

Bufferyard width may be reduced by fifty (50%) percent if a fence, evergreen hedge (additional material) or earth berm is provided.

Width	For every 100 linear feet
	8 large evergreen trees
50'	10 small evergreens
	36 evergreen shrubs

Bufferyard width may be reduced by fifty (50%) percent if a fence, evergreen hedge (additional material) or earth berm is provided.

Parking Area: Thirty (30) inch high screen required for all parking areas located within fifty (50) feet of a street right-of-way.

RESIDENTIAL DENSITY CHART						
Density Level	Future Land Use and Character Type	Applicable Zoning District(s)	Units per Acre***			
High -	Uptown Edge (UE)	CDF and CD*	CDF: 17 units per acre			
	Mixed Use, High Intensity	OR	17 units per acre			
	(MUHI)	R6	17 units per acre			
	Residential, High Density	R6	17 units per acre			
	(HDR)	R6MH	17 units per acre			
	Medical-Transition (MT)	MR	17 units per acre			
High to Medium	Mixed Use (MU)	OR	17 units per acre			
		R6	17 units per acre			
		R6A	9 units per acre			
	Uptown Neighborhood (UN)	R6S	7 units per acre			
	Traditional Neighborhood, Medium-High Density (TNMH)	R6	17 units per acre			
		R6A	9 units per acre			
		R6S	7 units per acre			
Medium to Low	Traditional Naishbanband Law	R9	6 units per acre			
	Traditional Neighborhood, Low- Medium Density (TNLM)	R9S	5 units per acre			
	•	R15S	3 units per acre			
		R9S	5 units per acre			
	Residential, Low-Medium	R15S	3 units per acre			
	Density (LMHR)	RA20	4 units per acre			
		MRS	4 units per acre			

<sup>\*</sup> The residential density of the CD zoning district is based on the size of the mechanically conditioned floor area. See Section 9-4-153 in the City Code for development standards.

Attachment Number 1 Page 11 of 11 Item #4

<sup>\*\*\*</sup> Maximim allowable density in the respective zoning district.



## City of Greenville, North Carolina

Meeting Date: 1/15/2019 Time: 6:00 PM

#### **Title of Item:**

Ordinance requested by Craig F. Goess and Craig M. Goess to rezone 7.687 acres located on the northwestern corner of the intersection of West Arlington Boulevard and Dickinson Avenue from MCG (Medical-General Commercial) to MCH (Medical-Heavy Commercial).

#### **Explanation:**

**Abstract:** The City has received a request from Craig F. Goess and Craig M. Goess to rezone 7.687 acres located on the northwestern corner of the intersection of West Arlington Boulevard and Dickinson Avenue from MCG (Medical-General Commercial) to MCH (Medical-Heavy Commercial).

#### **Required Notices:**

Planning and Zoning meeting notice (property owner and adjoining property owner letter) mailed on December 31, 2018.

On-site sign(s) posted on December 31, 2018.

City Council public hearing notice (property owner and adjoining property owner letter) mailed - N/A at this time.

Public hearing legal advertisement published - N/A at this time.

#### **Comprehensive Plan:**

The Future Land Use and Character Map recommends mixed use (MU) northwestern corner of the intersection of West Arlington Boulevard and Dickinson Avenue.

#### Mixed Use

Small-scale activity centers that contain places to live, work, and shop integrated in a walkable pattern. Mixed use buildings are located close together and near the street. Buildings tend to be smaller than mixed use center, high intensity

(MUHI), supporting primarily locally-oriented uses and serving as a transition in intensity to nearby neighborhoods.

#### Intent:

- Vertical mixed use buildings (residential or office above commercial) as well as various single-use buildings that are integrated in a walkable street pattern
- Accommodate parking on-street, behind or to one side of buildings, or in parking structures; limit curb cuts that break main pedestrian ways; wrap parking structures with other uses or decorative elements; light parking well for safety
- Provide pedestrian and vehicular connection to surrounding development

Primary uses:
Office
Commercial
Multi-family residential

Secondary uses: Institutional/Civic

There is a designated neighborhood activity center at the northwestern corner of the intersection of West Arlington Boulevard and Dickinson Avenue. These centers are intended to provide 20,000-50,000 square feet of commercial space serving an area within one mile.

#### Thoroughfare/Traffic Report Summary (PWD- Engineering Division):

Based on the analysis comparing the existing zoning (10,188 trips) and requested rezoning, the proposed rezoing could generate approximately 8,736 trips to and from the site on Arlington Boulevard and Dickinson Avenue, which is a *decrease* of 1,452 less trips per day. The traffic analysis for the requested rezoning indicates that the proposal would generate approximately 15% less traffic than the existing rezoning. Therefore a traffic volume report was not generated.

During the review process, mestures to mitigate traffic impacts will be determined.

#### **History/Background:**

In 1972, the subject properties were incorporated into the City's ETJ (extraterritorial jurisdiction) and zoned RA20 (Residential-Agricultural). In 2007, the property was rezoned to MO (Medical-Office). In 2016, the property was rezoned to its current zoning (MCG).

A portion of the properpty is included in the approved preliminary plat for Arlington West Office Park.

#### **Present Land Use:**

Vacant

#### Water/Sewer:

Water and sanitary sewer are available to the properties.

#### **Historic Sites:**

There are no known effects on historic sites.

#### **Environmental Conditions/Constraints:**

The property is located in the Greens Mill Run Watershed. If stormwater rules apply, it would require 25-year detention and nitrogen and phosphorous reduction.

It is not located in the Special Flood Hazards Area. Therefore, development is not subject to the Flood Damage Prevention Ordinance.

#### **Surrounding Land Uses and Zoning:**

North: O - Arlington West Office Park; MCG and MCH - One (1) vacant lot

South: OR - Two (2) vacant lots; RA20 - Two (2) vacant lots East: O - Bowman, Padgett and Associates Denistry

West: RA20 - One (1) single-family residence and farmland;

#### **Density Estimates:**

Under the current zoning, the site could accommodate 60,800 +/- square foot mixed retail/restaurant/service development including: one (1) conventional restaurant (5,600 sq. ft.), personal service (5,000 sq. ft.), fast food restaurants (10,000 sq. ft.), and office space (5,000). The remaining area would be used for miscellaneous retail.

Under the proposed zoning, the site could accommodate 60,800 +/- square foot mixed retail/restaurant/service development including: one (1) convenience store with gasoline sales (3,600 square feet), one (1) conventional restaurant (5,600 sq. ft.), personal service (2,000 sq. ft.), two (2) fast food restaurant (4,000 sq. ft.), and office space (2,000 sq. ft.). The remaining area would be used for miscellaneous retail.

The anticipated build-out is within 2-3 years.

#### **Fiscal Note:** No cost to the City.

#### **Recommendation:**

In staff's opinion, the request is <u>in compliance</u> with <u>Horizons 2026</u>: <u>Greenville's Community Plan</u> and the Future Land Use and Character Plan Map.

<u>"In compliance</u> with the comprehensive plan" should be construed as meaning the requested zoning is (i) either specifically recommended in the text of the Horizons Plan (or addendum to the plan) or is predominantly or completely surrounded by the same or compatible and desirable zoning and (ii) promotes the desired urban form. The requested district is considered desirable and in the public interest, and staff recommends approval of the requested rezoning.

If the Planning and Zoning Commission determines to recommend approval of the request, in order to comply with statutory requirements, it is recommended that the motion be as follows:

"Motion to recommend approval of the proposed rezoning, to advise that it is consistent with the comprehensive plan and to adopt the staff report which addresses plan consistency and other matters."

If the Planning and Zoning Commission determines to recommend denial of the request, in order to comply with statutory requirements, it is recommended that the motion be as follows:

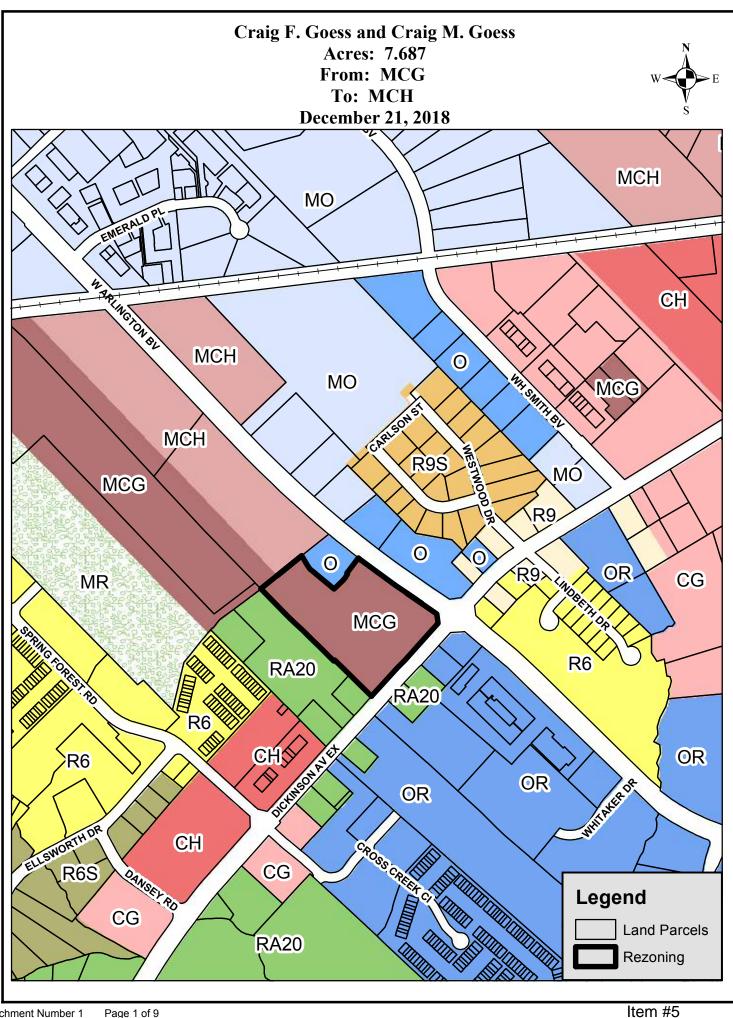
"Motion to recommend denial of the proposed rezoning, to advise that, although the proposed amendment is consistent with the comprehensive plan, there is a more appropriate zoning classification, and to adopt the staff report which addresses plan consistency."

Note: In addition to the other criteria, the Planning and Zoning Commission and City Council shall consider the entire range of permitted and special uses for the existing and proposed zoning districts as listed under Title 9, Chapter 4, Article D of the Greenville City Code.

#### **ATTACHMENTS:**

Attachments

Pre Plat

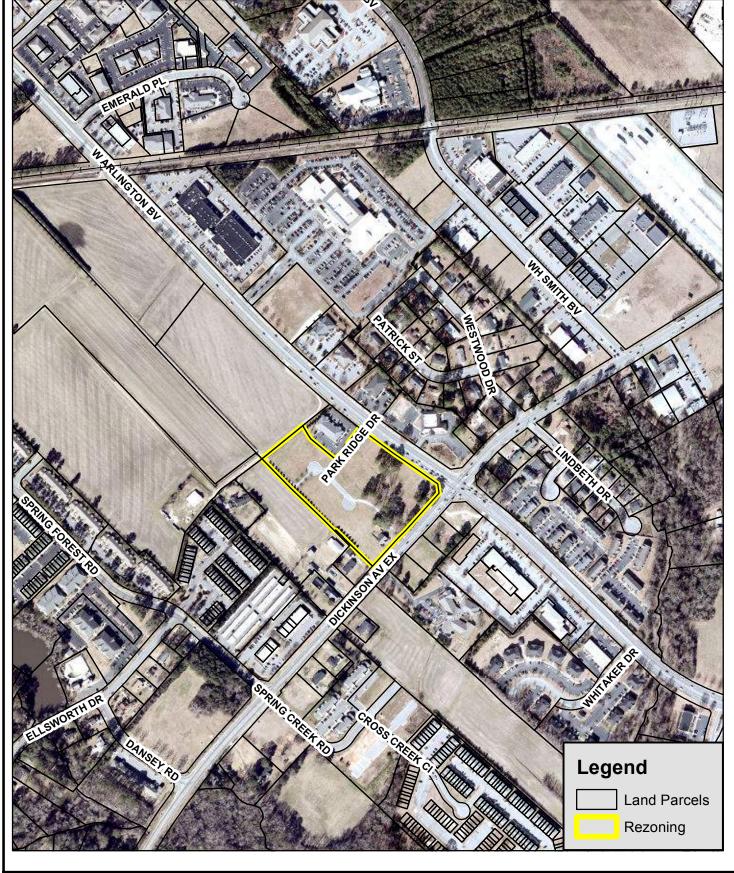


Attachment Number 1 Page 1 of 9

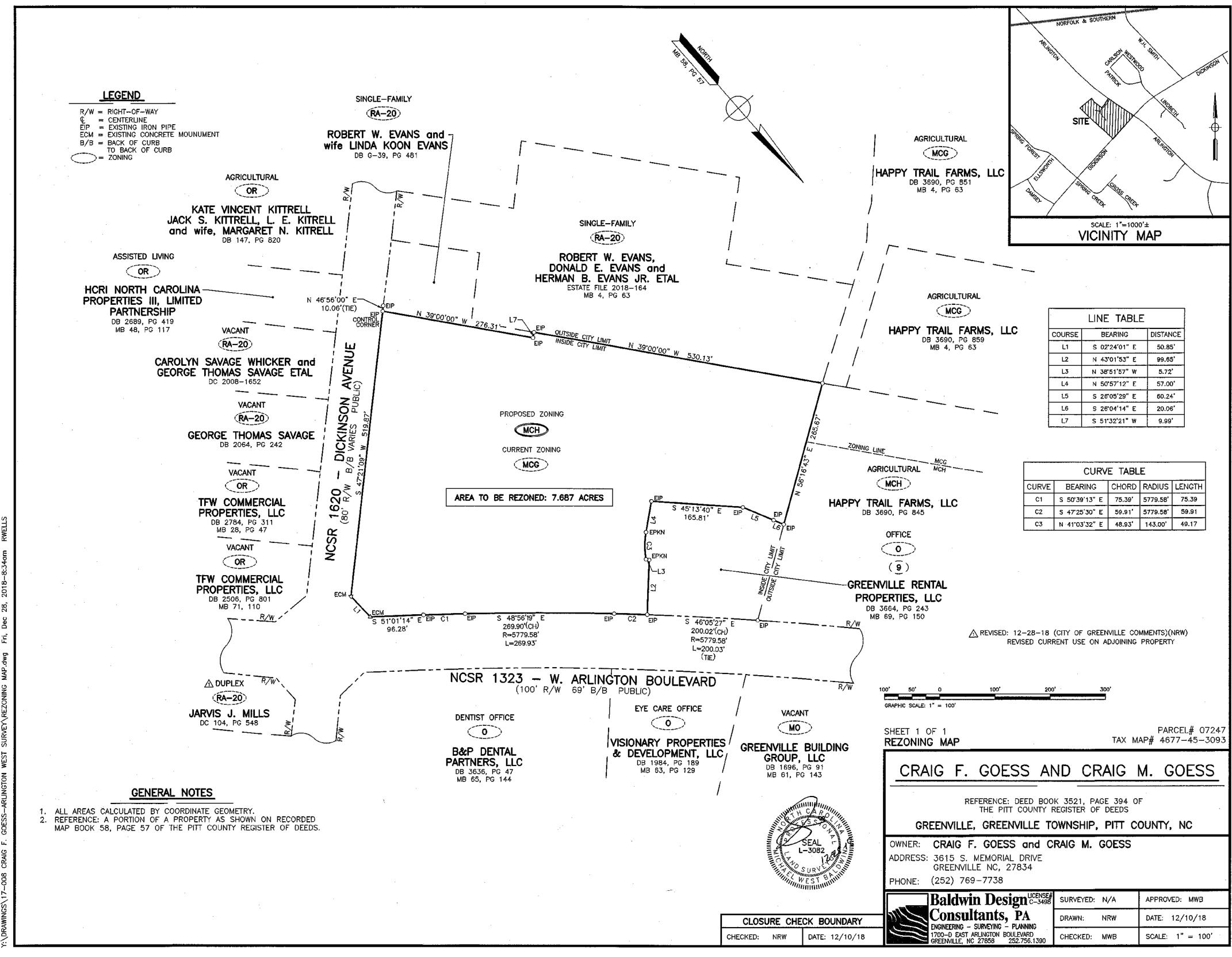
Craig F. Goess and Craig M. Goess

Acres: 7.687 From: MCG To: MCH December 21, 2018





Attachment Number 1 Page 2 of 9 Item #5



Attachment Number 1 Page 3 of 9

Item #5

	EXISTING ZONING
	MCG (MEDICAL-GENERAL COMMERCIAL) - PERMITTED USES
(1) General	
	Accessory use or building
b.	Internal service facilities
C.	On-premise signs per Article N
f.	Retail sales; incidental
(2) Residential -	· None
(3) Home Occup	pations - None
(4) Governmen	tal
b.	City of Greenville municipal government building or use (see also section 9-4-103)
C.	County or state government building or use not otherwise listed; excluding outside storage and major
	or minor repair
d.	Federal government building or use
(5) Agricultural,	/Mining
a.	Farming; agricultural, horticulture, forestry (see also section 9-4-103)
(6) Recreationa	l/Entertainment
f.	Public park or recreational facility
S.	Athletic club; indoor only
(7) Office/Finar	icial/Medical
a.	Office; professional and business, not otherwise listed
	Bank, savings and loans or other savings or investment institutions
(8) Services	
	Barber or beauty salon
	Manicure, pedicure or facial salon
	Photography studio including photo and supply sales
	TV and/or radio broadcast facilities, including receiving and transmission equipment and towers or
/(-/	cellular telephone and wireless communication towers not exceeding 80 feet in height
Z.	Printing or publishing service including graphic art, maps, newspapers, magazines and books
aa.	Catering service including food preparation (see also restaurant; conventional and fast food)
	Exercise and weight loss studio; indoor only
	Wellness center, indoor and outdoor facilities
	Launderette; household users
II.	Dry cleaners; household users
(9) Repair	
	Jewelry, watch, eyewear or other personal item repair
(10) Retail Trad	e
a.	Miscellaneous retail sales; non-durable goods, not otherwise listed
d.	Pharmacy
f.	Office and school supply, equipment sales
h.	Restaurant; conventional
i.	Restaurant; fast food
k.	Medical supply sales and rental of medically-related products including uniforms and related
	accessories

Attachment Number 1 Page 4 of 9 Item #5

I. Electronic; stereo, radio, computer, TV, etc sales and accessory repair
s. Book or card store, news stand
t. Hobby or craft shop
v. Video or music store; records, tape, CD and the like sales
w. Florist
(11) Wholesale/Rental/Vehicle-Mobile Home Trade - None
(12) Construction
c. Construction office; temporary, including modular office (see also section 9-4-103)
(13) Transportation - None
(14) Manufacturing/Warehousing
c. Bakery; production, storage, and shipment facilities
(15) Other Activities (not otherwise listed - all categories) - None
MCG (MEDICAL-GENERAL COMMERCIAL) - SPECIAL USES
(1) General - None
(2) Residential
i. Residential quarters for resident manager, supervisor or caretaker; excluding mobile home
(3) Home Occupations - None
(4) Governmental
a. Public utility building or use
(5) Agricultural/Mining - None
(6) Recreational/Entertainment
m(1). Dining and entertainment establishment (see also section 9-4-103)
t. Athletic club; indoor and outdoor facilities
(7) Office/Financial/Medical - None
(8) Services
a. Child day care facilities
b. Adult day care facilities
ff(1). Mental health, emotional or physical rehabilitation day program facility
jj. Health services not otherwise listed
(9) Repair - None
(10) Retail Trade
c. Wine shop; including on-premise consumption (see also section 9-4-103)
j. Restaurant and/or dining and entertainment establishment; regulated outdoor activities
(11) Wholesale/Rental/Vehicle-Mobile Home Trade - None
(12) Construction - None
(13) Transportation - None
(14) Manufacturing/Warehousing - None
(15) Other Activities (not otherwise listed - all categories) - None
PROPOSED ZONING
MCH (MEDICAL-HEAVY COMMERCIAL) - PERMITTED USES
(1) Canaral

# MCH (MEDICAL-HEAVY COMMERCIAL) - PERMITTED USES (1) General a. Accessory use or building b. Internal service facilities c. On-premise signs per Article N f. Retail sales; incidental (2) Residential - None

Attachment Number 1 Page 5 of 9 Item #5

(3) Home Occup	pations - None
(4) Governmen	tal
b.	City of Greenville municipal government building or use (see also section 9-4-103)
c.	County or state government building or use not otherwise listed; excluding outside storage and major
	or minor repair
d.	Federal government building or use
(5) Agricultural,	/Mining
a.	Farming; agricultural, horticulture, forestry (see also section 9-4-103)
b.	Greenhouse or plant nursery; including accessory sales
(6) Recreationa	I/Entertainment
f.	Public park or recreational facility
S.	Athletic club; indoor only
(7) Office/Finan	icial/Medical
a.	Office; professional and business, not otherwise listed
	Bank, savings and loans or other savings or investment institutions
	Medical, dental, ophthalmology or similar clinic, not otherwise listed
	3,
f.	Veterinary clinic or animal hospital (see also animal boarding; outside facility, kennel and stable)
(8) Services	
	Barber or beauty salon
	Manicure, pedicure or facial salon
	Auditorium
	Church or place of worship (see also section 9-4-103)
	Art gallery
	Hotel, motel bed and breakfast inn; limited stay lodging (see also residential quarters for resident
	manager, supervisor or caretaker and section 9-4-103)
U.	Art studio including art and supply sales
	Photography studio including photo and supply sales
	TV and/or radio broadcast facilities, including receiving and transmission equipment and towers or
,,,,,	cellular telephone and wireless communication towers not exceeding 80 feet in height
aa.	Catering service including food preparation (see also restaurant; conventional and fast food)
hh.	Exercise and weight loss studio; indoor only
	Wellness center, indoor and outdoor facilities
	Launderette; household users
	Dry cleaners; household users
(9) Repair	
σ	Jewelry, watch, eyewear or other personal item repair
(10) Retail Trad	
	Miscellaneous retail sales; non-durable goods, not otherwise listed
b.	Gasoline or automotive fuel sales; accessory or principal use, retail
	Pharmacy
	Convenience store (see also gasoline sales)
	Office and school supply, equipment sales
	Restaurant; conventional
i .	Restaurant; fast food
ı.	inestaurant, last 1000

Attachment Number 1 Page 6 of 9 Item #5

g and
ent

Attachment Number 1 Page 7 of 9 Item #5

a.	Minor repair; as an accessory or principal use
(10) Retail Trade	
c.	Wine shop; including on-premise consumption (see also section 9-4-103)
у.	Auto part sales (see also major and minor repair)
ff.	Tobacco shop (Class 1) (see also section 9-4-103)
(11) Wholesale/	Rental/Vehicle-Mobile Home Trade - None
(12) Constructio	n - None
(13) Transportat	ion - None
(14) Manufactur	ring/Warehousing
m.	Warehouse; accessory to approved commercial or industrial uses within the district; excluding outside
	storage
t.	Manufacture of nonhazardous medical supplies or medical products, including distribution
(15) Other Activi	ities (not otherwise listed - all categories) - None

Attachment Number 1 Page 8 of 9 Item #5

# BUFFERYARD SETBACK AND VEGETATION SCREENING CHART

For Illustrative Purposes Only

Bufferyard Requirments: Match proposed land use with adjacent permitted land use or adjacent vacant zone/nonconforming use to determine applicable bufferyard.

PROPOSED LAND USE CLASS (#)		ADJACENT	PERMITTED LAND U	SE CLASS (#)		The Control of the Co	ACANT ZONE OR FORMING USE	PUBLIC/PRIVATE STREETS OR R.R.
	Single-Family Residential (1)	Multi-Family Residential (2)	Office/Institutional, light Commercial, Service (3)	Heavy Commercial, Light Industry (4)	Heavy Industrial (5)	Residential (1) - (2)	Non-Residential (3) - (5)	
Multi-Family Development (2)	С	В	В.	В	В	С	В	А
Office/Institutional, Light Commercial, Service (3)	۵	D	В	В	В	D	В	А
Heavy Commercial, Light Industry (4)	E	E	В	В	В	Е	В	А
Heavy Industrial (5)	F	F	В	В	В	F	В	А

Lot Size	Width	For every 100 linear feet
Less than 25,000 sq.ft.	4'	2 large street trees
25,000 to 175,000 sq.ft.	6'	2 large street trees
Over 175,000 sq.ft.	10'	2 large street trees

Bufferyard B (no scr	een required)
Lot Size	Width
Less than 25,000 sq.ft.	4.
25,000 to 175,000 sq.ft.	6'
Over 175,000 sq.ft.	10'

Bufferyard C (screen required)		
Width	For every 100 linear feet	
10'	3 large evergreen trees 4 small evergreens 16 evergreen shrubs	

Where a fence or evergreen hedge (additional materials) is provided, the bufferyard width may be reduced to eight (8) feet.

For every 100 linear feet
6 large evergreen trees 8 small evergreens 26 evergreen shrubs

Bufferyard width may be reduced by fifty (50%) percent if a fence, evergreen hedge (additional material) or earth berm is provided.

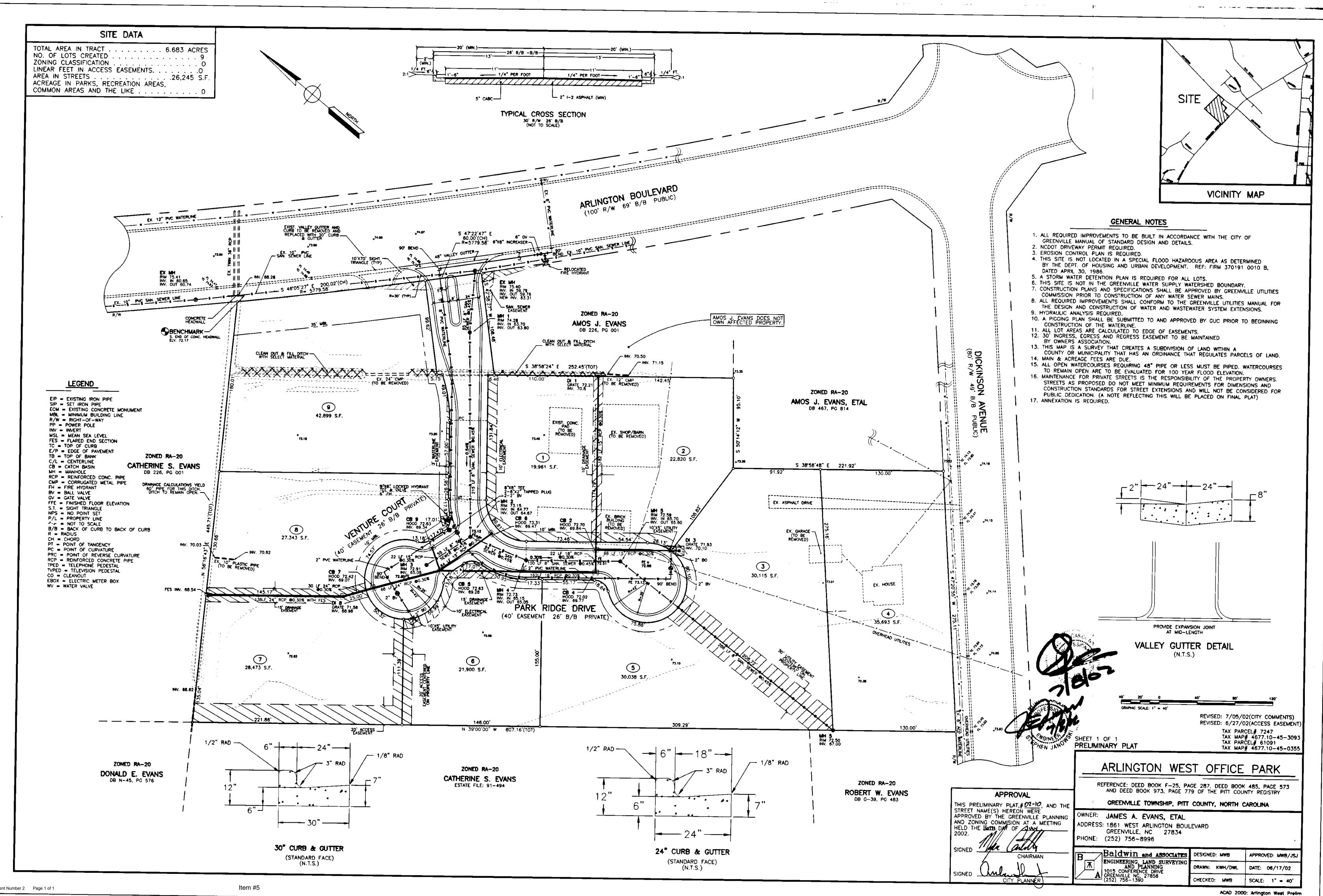
Bufferyard D (screen required)		
Width	For every 100 linear feet	
20'	4 large evergreen trees 6 small evergreens	
20'	16 evergreen shrubs	

Bufferyard width may be reduced by fifty (50%) percent if a fence, evergreen hedge (additional material) or earth berm is provided.

Width	For every 100 linear feet
	8 large evergreen trees
50'	10 small evergreens
	36 evergreen shrubs

Bufferyard width may be reduced by fifty (50%) percent if a fence, evergreen hedge (additional material) or earth berm is provided.

Parking Area: Thirty (30) inch high screen required for all parking areas located within fifty (50) feet of a street right-of-way.





# City of Greenville, North Carolina

Meeting Date: 1/15/2019 Time: 6:00 PM

**Title of Item:** 

Ordinance requested by Carolina Penn Investment Group, LLC to rezone a total of 0.939 acres located along West 3rd Street between South Pitt Street and the CSX Railroad from CDF (Downtown Commercial Fringe) and R6 (Residential [High Density Multi-family]) to CD (Downtown Commercial).

**Explanation:** 

**Abstract:** The City has received a request from Carolina Penn Investment Group, LLC to rezone a total of 0.939 acres located along West 3rd Street between South Pitt Street and the CSX Railroad from CDF (Downtown Commercial Fringe) and R6 (Residential [High Density Multi-family]) to CD (Downtown Commercial).

# **Required Notices:**

Planning and Zoning meeting notice (property owner and adjoining property owner letter) mailed on December 31, 2018.

On-site sign(s) posted on December 31, 2018.

City Council public hearing notice (property owner and adjoining property owner letter) mailed - N/A at this time.

Public hearing legal advertisement published - N/A at this time

# **Comprehensive Plan:**

The Future Land Use and Character Map recommends uptown edge (UE) for the area bounded by South Pitt Street, West 5th Street, the CSX Railroad and north of West 3rd Street.

Further, the Future Land Use and Character Map recommends potential conservation/open space (PCOS) to the north of Tract 1.

#### Uptown Edge:

Uptown Edge surrounds the Uptown Core and continues the urban street grid. It includes the Warehouse District and the area near the future ECU Millennial Campus. Development should extend the mixed use and walkable pattern of the core. With parcels generally larger than in Uptown Core, this area offers opportunity for larger-scale infill and redevelopment projects.

#### Intent:

- Infill and redevelopment with a mix of uses
- Adapt and reuse existing buildings for non-industrial uses
- Improve public realm with sidewalks and street trees
- Reduce/consolidate surface parking

Primary Uses: Commercial Institutional/Civic Neighborhood-scale commercial

Secondary uses: Multi-family residential

# Potential conservation/open space (PCOS)

The Future Land Use and Character Map identifies certain areas as potential conservation/open space. Much of this area is designated based upon data on flood-prone land and environmental constraints that may not correspond precisely with conditions on the ground. Seeing an area designated this way is the beginning of a conversation. When considering rezoning requests or other development proposals, some areas classified as potential conservation/open space may be determined not to contain anticipated limitations on development, or that existing concerns can reasonably be mitigated. In such cases, the future preferred land use should be based on adjacent Land Use and Character designations, contextual considerations, and the general policies of the comprehensive plan.

#### Intent:

- Conserve environmentally-sensitive land
- Buffer incompatible land uses with open space
- Provide open space network through the city for recreation
- Conservation/open space buffers adjacent to industrial development should be maintained at a width based on the type of industry and its potential to create compatibility problems
- Greenways and greenway connectors should be maintained to be consistent with the Greenway Plan.

# Thoroughfare/Traffic Report Summary (PWD-Engineering Division):

Based on the analysis comparing the existing zoning (59 trips) and requested rezoning, the proposed rezoing could generate approximately 93 trips to and from the site on West 3rd Street. Since the increase is small and there are several roadways in th surrounding network for the traffic to disperse, a traffic volume report was not generated.

During the review process, mestures to mitigate traffic impacts will be determined.

# **History/Background:**

In 1969, the subject property was zoned to its current zoning.

## **Present Land Use:**

Vacant

#### Water/Sewer:

Water and sanitary sewer are available.

#### **Historic Sites:**

There are no known effects on designated properties.

# **Environmental Conditions/Constraints:**

The property is located in the Harris Mill Run / Schoolhouse Branch Watershed. Since the property is less than 0.5 acres, stormwater rules will not apply. If stormwater rules apply, 10-year detention would be required. Since its located in the West Greenville Revitalization Area, it is exempt from water quality requirements.

It is not located in the Special Flood Hazards Area. Therefore, development is not subject to the Flood Damage Prevention Ordinance.

# **Surrounding Land Uses and Zoning:**

North: R6 - Greenville Uititilites Commission property; CD - one (1) vacant lot

South: CDF - Three (3) vacant lots and one (1) single-family dwelling

East: CD - One (1) vacant lot and Instigator Marketing; CDF - one (1)

commercial building

West: R6 - Two (2) vacant parcels and one (1) multi-family building

## **Density**

#### Tract 1

Gross Acreage: 0.270 (11,761 sq. ft.)

Current Zoning: R6 (Residential [High Density Multi-family])

Proposed Zoning: CD (Downtown Commercial)

Under the current zoning, the site could accommodate one (1) duplex building. Under proposed zoning, the site could accommodate the site could accommodate one (1) duplex building.

#### Tract 2

Gross Acreage: 0.414 (18,034 sq. ft.)

Current Zoning: CDF (Downtown Commercial Fringe)
Proposed Zoning: CD (Downtown Commercial)

Under the current zoning, the site could accommodate no more five (5) multifamily units (1 and 2 bedroom units).

Under proposed zoning the site could accommodate 10 multi-family units (1, 2 and 3 bedroom units).

#### Tract 3

Gross Acreage: 0.255 (11,108 sq. ft.)

Current Zoning: CDF (Downtown Commercial Fringe)
Proposed Zoning: CD (Downtown Commercial)

Under the current zoning, the site could accommodate one (1) duplex building.

Under proposed zoning, the site could accommodate the site could accommodate one (1) duplex building.

The anticipated build-out time is 2-3 years.

# **Fiscal Note:** No cost to the City.

# **Recommendation:** In staff's opinion, the request is <u>in compliance</u> with <u>Horizons 2026: Greenville's</u> Community Plan and the Future Land Use and Character Map.

"In compliance" with the comprehensive plan" should be construed as meaning the requested zoning is (i) either specifically recommended in the text of the Horizons Plan (or addendum to the plan) or is predominantly or completely surrounded by the same or compatible and desirable zoning and (ii) promotes the desired urban form. The requested district is considered desirable and in the public interest, and staff recommends approval of the requested rezoning.

If the Planning and Zoning Commission determines to recommend approval of the request, in order to comply with statutory requirements, it is recommended that the motion be as follows: "Motion to recommend approval of the proposed rezoning, to advise that it is consistent with the comprehensive plan and other applicable plans, and to adopt the staff report which addresses plan consistency and other matters."

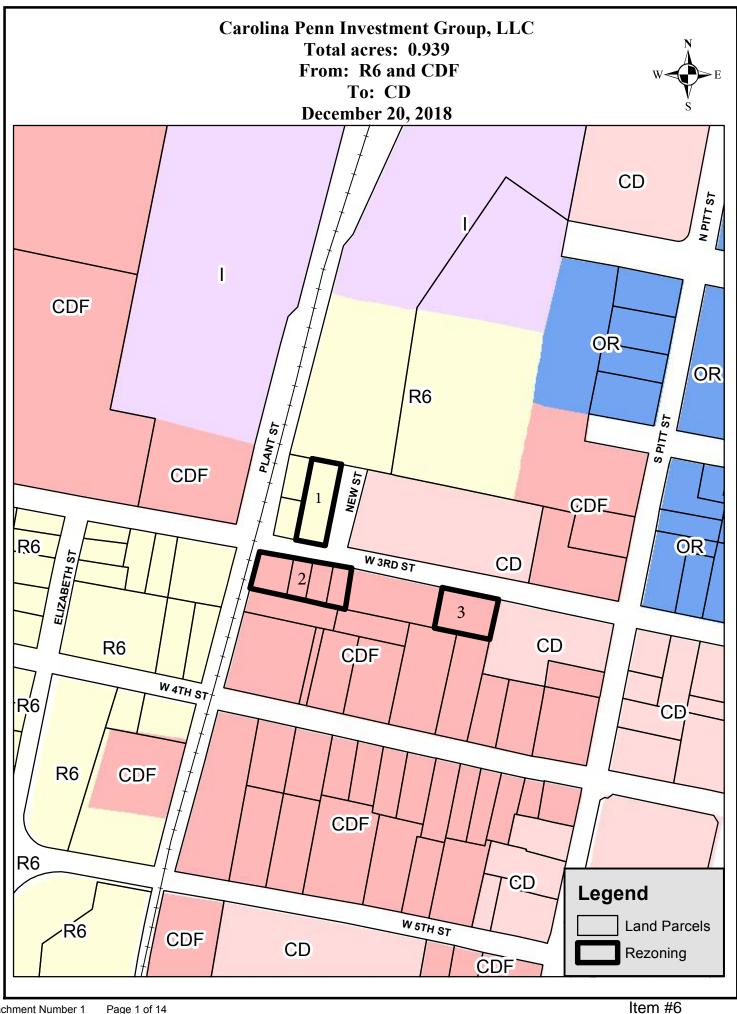
If the Planning and Zoning Commission determines to recommend denial of the request, in order to comply with statutory requirements, it is recommended that the motion be as follows:

"Motion to recommend denial of the proposed rezoning, to advise that, although the proposed amendment is consistent with the comprehensive plan, there is a more appropriate zoning classification, and to adopt the staff report which addresses plan consistency."

Note: In addition to the other criteria, the Planning and Zoning Commission and City Council shall consider the entire range of permitted and special uses for the existing and proposed zoning districts as listed under Title 9, Chapter 4, Article D of the Greenville City Code.

# **ATTACHMENTS:**

Attachments



Attachment Number 1 Page 1 of 14

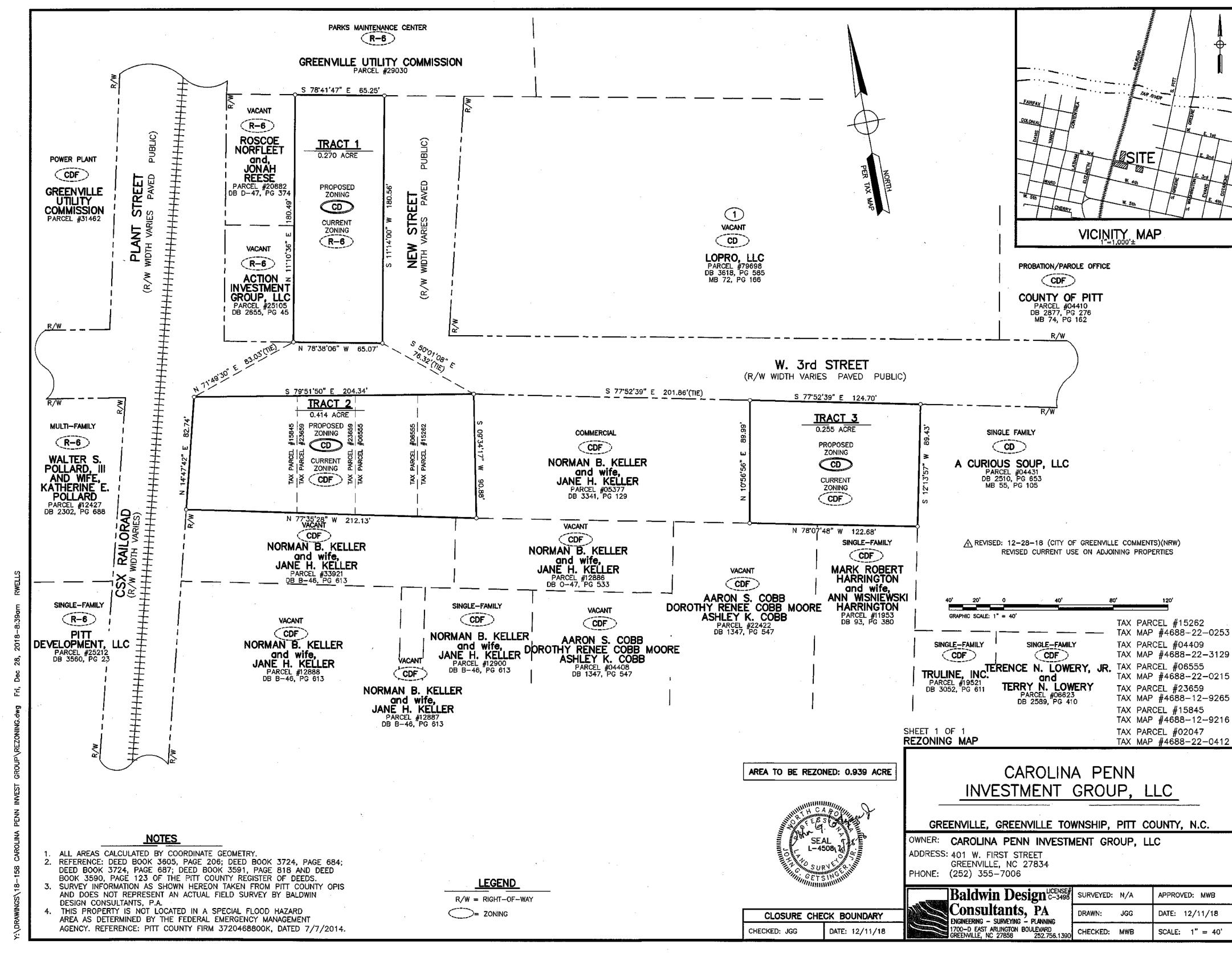
# Carolina Penn Investment Group, LLC

Total acres: 0.939 From: R6 and CDF To: CD





Attachment Number 1 Page 2 of 14 Item #6



	EXISTING ZONING						
	R6 (RESIDENTIAL) - PERMITTED USES						
(1) General							
a.	Accessory use or building						
C.	On-premise signs per Article N						
(2) Residential							
a.	Single-family dwelling						
b.	Two-family attached dwelling (duplex)						
b(1).	Master Plan Community per Article J						
C.	Multi-family development per Article I						
f.	Residential cluster development per Article M						
k.	nily care homes (see also 9-4-103)						
q.	Room renting						
(3) Home Occup	ations - None						
(4) Government							
b.	City of Greenville municipal government building or use (see also section 9-4-103)						
(5) Agricultural/	Mining						
	Farming; agricultural, horticulture, forestry (see also section 9-4-103)						
l.	Beekeeping; minor use (see also section 9-4-103)						
(6) Recreational	/Entertainment						
f.	Public park or recreational facility						
g.	Private noncommercial park or recreational facility						
(7) Office/Finance	cial/Medical - None						
(8) Services							
0.	Church or place of worship (see also section 9-4-103)						
(9) Repair - Non	e						
(10) Retail Trade	e - None						
(11) Wholesale/	Rental/Vehicle-Mobile Home Trade - None						
(12) Constructio	n						
C.	Construction office; temporary, including modular office (see also section 9-4-103)						
(13) Transportat	ion - None						
	ring/Warehousing - None						
	ities (not otherwise listed - all categories) - None						
	R6 (RESIDENTIAL) - SPECIAL USES						
(1) General - No							
(2) Residential							
	Land use intensity multi-family (LUI) development rating 50 per Article K						
	Land use intensity multi-family (LUI) development rating 67 per Article K						
	Group care facility						
	Retirement center or home						
-	Nursing, convalescent or maternity home; minor care facility						
	Board or rooming house						
	Fraternity or sorority house						
(3) Home Occup							
•	Home occupation; not otherwise listed						
	Home occupation; harber and beauty shop						
<u> </u>	ment of the property was as a second of the property of the pr						

Attachment Number 1 Page 4 of 14 Item #6

C.	Home occupation; manicure, pedicure or facial salon
(4) Government	al
a.	Public utility building or use
(5) Agricultural/	Mining - None
(6) Recreational	/Entertainment
a.	Golf course; 18-hole regulation length (see also section 9-4-103)
a(1).	Golf course; 9-hole regulation length (see also section 9-4-103)
c(1).	Tennis club; indoor and outdoor facilities
(7) Office/Finance	cial/Medical - None
(8) Services	
	Child day care facilities
	Adult day care facilities
	Cemetery
	School; junior and senior high (see also section 9-4-103)
	School; elementary (see also section 9-4-103)
	School; nursery and kindergarten (see also section 9-4-103)
	Multi-purpose center
	Guest house for a college or other institution of higher learning
(9) Repair - Non	
(10) Retail Trade	
	Rental/Vehicle-Mobile Home Trade - None
(12) Constructio	n - None
(13) Transportat	
	ing/Warehousing - None
(15) Other Activ	ities (not otherwise listed - all categories) - None
	CDF (DOWNTOWN COMMERCIAL FRINGE) - PERMITTED USES
(1) General	
	Accessory use or building
	Internal service facilities
	On-premise signs per Article N
	Temporary uses; of listed district uses
	Retail sales; incidental
g.	Incidental assembly of products sold at retail or wholesale as an accessory to principal uses
(2) Residential	
a.	Single-family dwelling
b.	Two-family attached dwelling (duplex)
C.	Multi-family development per Article I
	Family care homes (see also 9-4-103)
q.	Room renting
(3) Home Occup	ations - None
(4) Government	al
b.	City of Greenville municipal government building or use (see also section 9-4-103)
C.	County or state government building or use not otherwise listed; excluding outside storage and major or minor repair
Ь	Federal government building or use
	U

Attachment Number 1 Page 5 of 14 Item #6

g.	Liquor store, state ABC
(5) Agricultural/I	Mining
a.	Farming; agricultural, horticulture, forestry (see also section 9-4-103)
I.	Beekeeping; minor use (see also section 9-4-103)
(6) Recreational,	/Entertainment
f.	Public park or recreational facility
g.	Private noncommercial park or recreational facility
n.	Theater; movie or drama, indoor only
(7) Office/Finance	cial/Medical
a.	Office; professional and business, not otherwise listed
c.	Office; customer service, not otherwise listed, including accessory service delivery vehicle parking
	Bank, savings and loans or other savings or investment institutions
e.	Medical, dental, ophthalmology or similar clinic, not otherwise listed
(8) Services	
C.	Funeral home
e.	Barber or beauty salon
f.	Manicure, pedicure or facial salon
g.	School; junior and senior high (see also section 9-4-103)
h.	School; elementary (see also section 9-4-103)
i.	School; nursery and kindergarten (see also section 9-4-103)
k.	Business or trade school
n.	Auditorium
0.	Church or place of worship (see also section 9-4-103)
p.	Library
q.	Museum
r.	Art gallery
S.	Hotel, motel bed and breakfast inn; limited stay lodging (see also residential quarters for resident
	manager, supervisor or caretaker and section 9-4-103)
u.	Art studio including art and supply sales
	Photography studio including photo and supply sales
w.	Recording studio
Z.	
	Printing or publishing service including graphic art, maps, newspapers, magazines and books
aa.	
	Catering service including food preparation (see also restaurant; conventional and fast food)
kk.	Launderette; household users
	Dry cleaners; household users
	Commercial laundries; linen supply
	Clothes alteration or shoe repair shop
	Automobile wash
(9) Repair	
	Upholsterer; furniture
	Appliance; household and office equipment repair
	Jewelry, watch, eyewear or other personal item repair
(10) Retail Trade	
	Miscellaneous retail sales; non-durable goods, not otherwise listed
	Pharmacy
<u>u.</u>	

Attachment Number 1 Page 6 of 14 Item #6

e.	Convenience store (see also gasoline sales)
f.	Office and school supply, equipment sales
g.	Fish market; excluding processing or packing
h.	Restaurant; conventional
	Restaurant; fast food
	Electronic; stereo, radio, computer, TV, etc sales and accessory repair
	Appliance; household use, sales and accessory repair, excluding outside storage
	Appliance; commercial use, sales and accessory repair, excluding outside storage
	Furniture and home furnishing sales not otherwise listed
•	Floor covering, carpet and wall covering sales
	Antique sales, excluding vehicles
	Book or card store, news stand
	Video or music store; records, tape, CD and the like sales
	Florist
	Sporting goods sales and rental shop
	Auto part sales (see also major and minor repair)
	Christmas tree sales lot; temporary only (see also section 9-4-103)
	Rental/Vehicle-Mobile Home Trade
	Rental of clothes and accessories; formal wear, and the like
	Rental of automobiles, noncommercial trucks or trailers, recreational vehicles, motorcycles and
	boats
f.	Automobiles, truck, recreational vehicle, motorcycles and boats sales and services (see also major
	and minor repair)
(12) Construction	
a.	T
	Licensed contractor; general electrical, plumbing, mechanical, etc excluding outside storage
C	Construction office; temporary, including modular office (see also section 9-4-103)
e.	Building supply; lumber and materials sales, plumbing and/or electrical supply excluding outdoor
- t	Sales Hardware store
(13) Transportat	
	Bus station; passenger and related freight  Taxi or limousine service
	Parcel delivery service Ambulance service
	ring/Warehousing
	Bakery; production, storage, and shipment facilities
(15) Other Activ	ities (not otherwise listed - all categories) - None  CDF (DOWNTOWN COMMERCIAL FRINGE) - SPECIAL USES
(1) Conoral No	,
(1) General - No (2) Residential	
	Land use intensity multi-family (LLII) development rating 50 per Article K
	Land use intensity multi-family (LUI) development rating 50 per Article K
	Land use intensity multi-family (LUI) development rating 67 per Article K
'.	Residential quarters for resident manager, supervisor or caretaker; excluding mobile home
	Shelter for homeless or shused (see also seeting 0.4.102)
m.	Shelter for homeless or abused (see also section 9-4-103)

Attachment Number 1 Page 7 of 14 Item #6

	Retirement center or home
	Nursing, convalescent or maternity home; minor care facility
0.	Nursing, convalescent or maternity home; major care facility
r.	Fraternity or sorority house
(3) Home Occup	ations
a.	Home occupation; not otherwise listed
b.	Home occupation; barber and beauty shop
	Home occupation; manicure, pedicure or facial salon
(4) Government	
	Public utility building or use
(5) Agricultural/	
(6) Recreational	
	Game center
	Commercial recreation; indoor and outdoor, not otherwise listed
	Billiard parlor or pool hall
	Public or private club
	Dining and entertainment establishment (see also section 9-4-103)
	Athletic club; indoor only
	cial/Medical - None
(8) Services	
	Child day care facilities
b.	Adult day care facilities
l.	Convention center; private
X.	Dance studio
bb.	Civic organizations
CC.	Trade or business organization
ff(1).	Mental health, emotional or physical rehabilitation day program facility
hh.	Exercise and weight loss studio; indoor only
(9) Repair	
a.	Major repair; as an accessory or principal use
b.	Minor repair; as an accessory or principal use
(10) Retail Trade	
	Gasoline or automotive fuel sales; accessory or principal use, retail
	Wine shop; including on-premise consumption (see also section 9-4-103)
	Fish market; excluding processing or packing
	Restaurant and/or dining and entertainment establishment; regulated outdoor activities
J.	nestaurant and/or uning and entertainment establishment, regulated outdoor activities
t.	Hobby or craft shop
u.	Pet shop (see also animal boarding; outside facility)
ff.	Tobacco shop (Class 1) (see also section 9-4-103)
hh.	Hookah café (see also section 9-4-103)
(11) Wholesale/	Rental/Vehicle-Mobile Home Trade - None
(12) Constructio	n
	Building supply; lumber and materials sales, plumbing and/or electrical supply including outdoor
	sales
(13) Transportat	ion
. ,	

Attachment Number 1 Page 8 of 14 Item #6

h.	Parking lot or structure; principal use
(14) Manufactu	ring/Warehousing
g.	Cabinet, woodwork or frame shop; excluding furniture manufacturing or upholstery
(15) Other Activ	ities (not otherwise listed - all categories)
a.	Other activities; personal services not otherwise listed
b.	Other activities; professional services not otherwise listed
C.	Other activities; commercial services not otherwise listed
d.	Other activities; retail sales not otherwise listed
	PROPOSED ZONING
	CD (DOWNTOWN COMMERCIAL) - PERMITTED USES
(1) General	

u.	PROPOSED ZONING
(1) 0	CD (DOWNTOWN COMMERCIAL) - PERMITTED USES
(1) General	
	Accessory use or building
	Internal service facilities
	On-premise signs per Article N
	Temporary uses; of listed district uses
	Retail sales; incidental
g.	
4-1	Incidental assembly of products sold at retail or wholesale as an accessory to principal uses
(2) Residential	
	Multi-family development per Article I
i.	Residential quarters for resident manager, supervisor or caretaker; excluding mobile home
n.	Retirement center or home
0.	Nursing, convalescent or maternity home; major care facility
q.	Room renting
(3) Home Occup	ations - None
(4) Government	al
a.	Public utility building or use
	City of Greenville municipal government building or use (see also section 9-4-103)
C.	County or state government building or use not otherwise listed; excluding outside storage and
	major or minor repair
d.	Federal government building or use
	Liquor store, state ABC
(5) Agricultural/	
	Farming; agricultural, horticulture, forestry (see also section 9-4-103)
(6) Recreational	
	Public park or recreational facility
	Private noncommercial recreation; indoor only, not otherwise listed
	Commercial recreation; indoor only, not otherwise listed
i.	Bowling alley
0.	Theater; movie or drama, including outdoor facilities
	Athletic club; indoor only
(7) Office/Finance	,
	Office; professional and business, not otherwise listed
	Operation/processing center
D.	Operation/processing center

Attachment Number 1 Page 9 of 14 Item #6

c.	Office; customer service, not otherwise listed, including accessory service delivery vehicle parking
	and indoor storage
d.	Bank, savings and loans or other savings or investment institutions
	Medical, dental, ophthalmology or similar clinic, not otherwise listed
	· · · · · · · · · · · · · · · · · · ·
f.	Veterinary clinic or animal hospital (see also animal boarding; outside facility, kennel and stable)
g.	Catalogue processing center
(8) Services	
C.	Funeral home
e.	Barber or beauty salon
f.	Manicure, pedicure or facial salon
j.	College and other institutions of higher learning
k.	Business or trade school
n.	Auditorium
0.	Church or place of worship (see also section 9-4-103)
p.	Library
q.	Museum
r.	Art gallery
S.	Hotel, motel bed and breakfast inn; limited stay lodging (see also residential quarters for resident
	manager, supervisor or caretaker and section 9-4-103)
u.	Art studio including art and supply sales
	Photography studio including photo and supply sales
W.	Recording studio
	Dance studio
y.	TV and/or radio broadcast facilities, including receiving and transmission equipment and towers or
	cellular telephone and wireless communication towers
Z.	
	Printing or publishing service including graphic art, maps, newspapers, magazines and books
	Catering service including food preparation (see also restaurant; conventional and fast food)
	Civic organizations
	Trade or business organizations
	Exercise and weight loss studio; indoor only
	Launderette; household users
	Dry cleaners; household users
	Clothes alteration or shoe repair shop
(9) Repair	
	Appliance; household and office equipment repair
	Jewelry, watch, eyewear or other personal item repair
(10) Retail Trade	
	Miscellaneous retail sales; non-durable goods, not otherwise listed
	Pharmacy
	Convenience store (see also gasoline sales)
	Office and school supply, equipment sales
h.	Restaurant; conventional
i.	Restaurant; fast food

Attachment Number 1 Page 10 of 14 Item #6

l.	Electronic; stereo, radio, computer, TV, etc sales and accessory repair
m.	Appliance; household use, sales and accessory repair, excluding outside storage
p.	Furniture and home furnishing sales not otherwise listed
q.	Floor covering, carpet and wall covering sales
r.	Antique sales, excluding vehicles
S.	Book or card store, news stand
t.	Hobby or craft shop
u.	Pet shop (see also animal boarding; outside facility)
V.	Video or music store; records, tape, CD and the like sales
W.	Florist
X.	Sporting goods sales and rental shop
y.	Auto part sales (see also major and minor repair)
ee.	Christmas tree sales lot; temporary only (see also section 9-4-103)
(11) Wholesale/	Rental/Vehicle-Mobile Home Trade
C.	Rental of clothes and accessories; formal wear, and the like
d.	Rental of automobiles, noncommercial trucks or trailers, recreational vehicles, motorcycles and
	boats
(12) Construction	n
a.	
	Licensed contractor; general electrical, plumbing, mechanical, etc excluding outside storage
C.	Construction office; temporary, including modular office (see also section 9-4-103)
	Hardware store
(13) Transportat	
b.	Bus station; passenger and related freight
C.	Taxi or limousine service
	Parcel delivery service
	Parking lot or structure; principal use
	ring/Warehousing
g.	Cabinet, woodwork or frame shop; excluding furniture manufacturing or upholstery
h.	Engraving; metal, glass or wood
(15) Other Activ	ities (not otherwise listed - all categories) - None
	CD (DOWNTOWN COMMERCIAL) - SPECIAL USES
(1) General - No	ne
(2) Residential	
e(1).	Dormitory Development
(3) Home Occup	ations - None
(4) Government	al - None
(5) Agricultural/	·
(6) Recreational	
	Game center
I.	Billiard parlor or pool hall
m.	Public or private club
m(1).	Dining and entertainment establishment (see also section 9-4-103)
t.	Athletic club; indoor and outdoor facilities

Attachment Number 1 Page 11 of 14 Item #6

(7) Office/Financ	cial/Medical - None
(8) Services	
a.	Child day care facilities
b.	Adult day care facilities
i.	School; nursery and kindergarten (see also section 9-4-103)
I.	Convention center; private
ff(1).	Mental health, emotional or physical rehabilitation day program facility
(9) Repair	
b.	Minor repair; as an accessory or principal use
(10) Retail Trade	
b.	Gasoline or automotive fuel sales; accessory or principal use, retail
C.	Wine shop; including on-premise consumption (see also section 9-4-103)
g.	Fish market; excluding processing or packing
j.	Restaurant and/or dining and entertainment establishment; regulated outdoor activities
n.	Appliance; commercial use, sales and accessory repair; excluding outside storage
aa.	Pawnbroker
ff.	Tobacco shop (Class 1) (see also section 9-4-103)
hh.	Hookah café (see also section 9-4-103)
ii.	Microbrewery (see also section 9-4-103)
(11) Wholesale/	Rental/Vehicle-Mobile Home Trade - None
(12) Constructio	n - None
(13) Transportat	ion - None
(14) Manufactur	ring/Warehousing
y.	Recycling collection station or facilities
(15) Other Activi	ities (not otherwise listed - all categories)
a.	Other activities; personal services not otherwise listed
b.	Other activities; professional services not otherwise listed
C.	Other activities; commercial services not otherwise listed

Attachment Number 1 Page 12 of 14 Item #6

# BUFFERYARD SETBACK AND VEGETATION SCREENING CHART

For Illustrative Purposes Only

Bufferyard Requirments: Match proposed land use with adjacent permitted land use or adjacent vacant zone/nonconforming use to determine applicable bufferyard.

PROPOSED LAND USE CLASS (#)	5	ADJACENT	PERMITTED LAND U	ADJACENT VACANT ZONE OR NONCONFORMING USE		PUBLIC/PRIVATE STREETS OR R.R.		
	Single-Family Residential (1)	Multi-Family Residential (2)	Office/Institutional, light Commercial, Service (3)	Heavy Commercial, Light Industry (4)	Heavy Industrial (5)	Residential (1) - (2)	Non-Residential (3) - (5)	
Multi-Family Development (2)	С	В	В.	В	В	С	В	А
Office/Institutional, Light Commercial, Service (3)	D	D	В	В	В	D	В	А
Heavy Commercial, Light Industry (4)	E	E	В	В	В	Е	В	А
Heavy Industrial (5)	F	F	В	В	В	F	В	А

Lot Size	Width	For every 100 linear feet	
Less than 25,000 sq.ft.	4'	2 large street trees	
25,000 to 175,000 sq.ft.	6'	2 large street trees	
Over 175,000 sq.ft.	10'	2 large street trees	

Bufferyard B (no scr	een required)
Lot Size	Width
Less than 25,000 sq.ft.	4.
25,000 to 175,000 sq.ft.	6'
Over 175,000 sq.ft.	10'

Bu	fferyard C (screen required)	
Width	For every 100 linear feet	
10'	3 large evergreen trees 4 small evergreens 16 evergreen shrubs	

Where a fence or evergreen hedge (additional materials) is provided, the bufferyard width may be reduced to eight (8) feet.

Width	For every 100 linear feet
30'	6 large evergreen trees 8 small evergreens 26 evergreen shrubs

Bufferyard width may be reduced by fifty (50%) percent if a fence, evergreen hedge (additional material) or earth berm is provided.

Bufferyard D (screen required)		
Width	For every 100 linear feet	
20'	4 large evergreen trees 6 small evergreens 16 evergreen shrubs	

Bufferyard width may be reduced by fifty (50%) percent if a fence, evergreen hedge (additional material) or earth berm is provided.

Width	For every 100 linear feet
	8 large evergreen trees
50'	10 small evergreens
	36 evergreen shrubs

Bufferyard width may be reduced by fifty (50%) percent if a fence, evergreen hedge (additional material) or earth berm is provided.

Parking Area: Thirty (30) inch high screen required for all parking areas located within fifty (50) feet of a street right-of-way.

RESIDENTIAL DENSITY CHART				
Density Level	Future Land Use and Character Type	Applicable Zoning District(s)	Units per Acre***	
High	Uptown Edge (UE)	CDF and CD*	CDF: 17 units per acre	
	Mixed Use, High Intensity (MUHI)	OR	17 units per acre	
		R6	17 units per acre	
	Residential, High Density	R6	17 units per acre	
	(HDR)	R6MH	17 units per acre	
	Medical-Transition (MT)	MR	17 units per acre	
	Mixed Use (MU)	OR	17 units per acre	
High to Medium		R6	17 units per acre	
		R6A	9 units per acre	
	Uptown Neighborhood (UN)	R6S	7 units per acre	
	Traditional Neighborhood, Medium-High Density (TNMH)	R6	17 units per acre	
		R6A	9 units per acre	
		R6S	7 units per acre	
Medium to Low	Traditional Neighborhood, Low- Medium Density (TNLM)	R9	6 units per acre	
		R9S	5 units per acre	
		R15S	3 units per acre	
	Residential, Low-Medium Density (LMHR)	R9S	5 units per acre	
		R15S	3 units per acre	
		RA20	4 units per acre	
		MRS	4 units per acre	

<sup>\*</sup> The residential density of the CD zoning district is based on the size of the mechanically conditioned floor area. See Section 9-4-153 in the City Code for development standards.

Attachment Number 1 Page 14 of 14 Item #6

<sup>\*\*\*</sup> Maximim allowable density in the respective zoning district.



# City of Greenville, North Carolina

Meeting Date: 1/15/2019 Time: 6:00 PM

**Title of Item:** 

Ordinance requested by Bent Creek Farms, LLC to rezone 1.362 acres located along the western right-of-way of Allen Road and 400+/- feet north of Woodridge Park Drive from RA20 (Residential-Agricultural) to CH (Heavy Commercial).

**Explanation:** 

**Abstract:** The City has received a request from Bent Creek Farms, LLC to rezone 1.362 acres located along the western right-of-way of Allen Road and 400+/- feet north of Woodridge Park Drive from RA20 (Residential-Agricultural) to CH (Heavy Commercial).

# **Required Notices:**

Planning and Zoning meeting notice (property owner and adjoining property owner letter) mailed on December 31, 2018.

On-site sign(s) posted on December 31, 2018.

City Council public hearing notice (property owner and adjoining property owner letter) mailed - N/A at this time.

Public hearing legal advertisement published - N/A at this time.

## **Comprehensive Plan:**

The Future Land Use and Character Map recommends industrial/logistics (IL) at the intersection of Allen Road and Woodridge Park Road.

Further, the Future Land Use and Character recommends potential conservation/open space (PCOS) along Greens Mill Run.

# **Industrial/Logistics**

Area characterized by warehouses and light manufacturing operations and related to office uses. It includes the Greenville Industrial Park, airport area, and Southwest Bypass Corridor.

#### Intent:

- Encourage expansion of light industrial, assembly and research uses
- Encourage the use of higher-quality building materials and landscaping for high-visible sites

Primary Uses: Industrial Light Industrial Research and assembly Warehousing

Secondary uses: Office Commercial

# Potential conservation/open space (PCOS)

The Future Land Use and Character Map identifies certain areas as potential conservation/open space. Much of this area is designated based upon data on flood-prone land and environmental constraints that may not correspond precisely with conditions on the ground. Seeing an area designated this way is the beginning of a conversation. When considering rezoning requests or other development proposals, some areas classified as potential conservation/open space may be determined not to contain anticipated limitations on development, or that existing concerns can reasonably be mitigated. In such cases, the future preferred land use should be based on adjacent Land Use and Character designations, contextual considerations, and the general policies of the comprehensive plan.

#### Intent:

- Conserve environmentally-sensitive land
- Buffer incompatible land uses with open space
- Provide open space network through the city for recreation
- Conservation/open space buffers adjacent to industrial development should be maintained at a width based on the type of industry and its potential to create compatibility problems
- Greenways and greenway connectors should be maintained to be consistent with the Greenway Plan.

There is a designated neighborhood activity center at the intersection of Allen Road and Allen Ridge Drive. These centers are intended to contain 20,000-50,000 square feet of conditioned floor space and serve an area within one mile.

# Thoroughfare/Traffic Report Summary (PWD-Engineering Division):

Based on the possible uses permitted by the requested rezoning, the proposed rezoning classification could generate 122 trips to and from the site on Allen Road, which is a net increase of 92 additional trips per day.

During the review process, measures to mitigate the traffic will be determined.

# **History/Background:**

In 2001, the subject property was part of a large-scale extra-territorial jurisdiction (ETJ) extension and was zoned its current zoning.

#### **Present Land Use:**

One (1) single-family dwelling and three (3) mobile homes.

#### Water/Sewer:

Water and sanitary sewer are available.

# **Historic Sites:**

There are no known effects on designated sites.

#### **Environmental Conditions/Constraints:**

Greens Mill Run is along the southern property line. A portion of the property is within the 100-year floodplain and floodway. This property may contains wetlands and is subject to the reparian buffer rules.

The property is located in the Greens Mill Run Watershed. If stormwater rules applies, it would require 25-year detention and nitrogen and phosphorous reduction.

# **Surrounding Land Uses and Zoning:**

North: RA20 - One (1) single-family dwelling

South: CH - Woodridge Corporate Park

East: RA20 - One (1) vacant lot (NCDOT-owned) and farmland

West: RA20 - Farmland

## **Density Estimate:**

Currently, there is one single-family dwelling and three (3) mobile homes.

Under the proposed zoning, the site could accommodate 11,050+/- square feet of office space.

The anticipated build-out is within 1-2 years.

**Fiscal Note:** No cost to the City.

**Recommendation:** 

In staff's opinion, the request is <u>in compliance</u> with <u>Horizons 2026</u>: <u>Greenville's Community Plan</u> and the Future Land Use and Character Map. Therefore, staff recommends approval.

<u>"In compliance</u> with the comprehensive plan" should be construed as meaning the requested zoning is (i) either specifically recommended in the text of the Horizons Plan (or addendum to the plan) or is predominantly or completely surrounded by the same or compatible and desirable zoning and (ii) promotes the desired urban form. The requested district is considered desirable and in the public interest, and staff recommends approval of the requested rezoning.

If the Planning and Zoning Commission determines to recommend approval of the request, in order to comply with statutory requirements, it is recommended that the motion be as follows:

"Motion to recommend approval of the proposed rezoning, to advise that it is consistent with the comprehensive plan and to adopt the staff report which addresses plan consistency and other matters."

If the Planning and Zoning Commission determines to recommend denial of the request, in order to comply with statutory requirements, it is recommended that the motion be as follows:

"Motion to recommend denial of the proposed rezoning, to advise that, although the proposed amendment is consistent with the comprehensive plan, there is a more appropriate zoning classification, and to adopt the staff report which addresses plan consistency."

Note: In addition to the other criteria, the Planning and Zoning Commission and City Council shall consider the entire range of permitted and special uses for the existing and proposed zoning districts as listed under Title 9, Chapter 4, Article D of the Greenville City Code.

# **ATTACHMENTS:**

Attachments

**Bent Creek Farms, LLC** 

Acres: 1.362 From: RA20 To: CH



**December 21, 2018** 



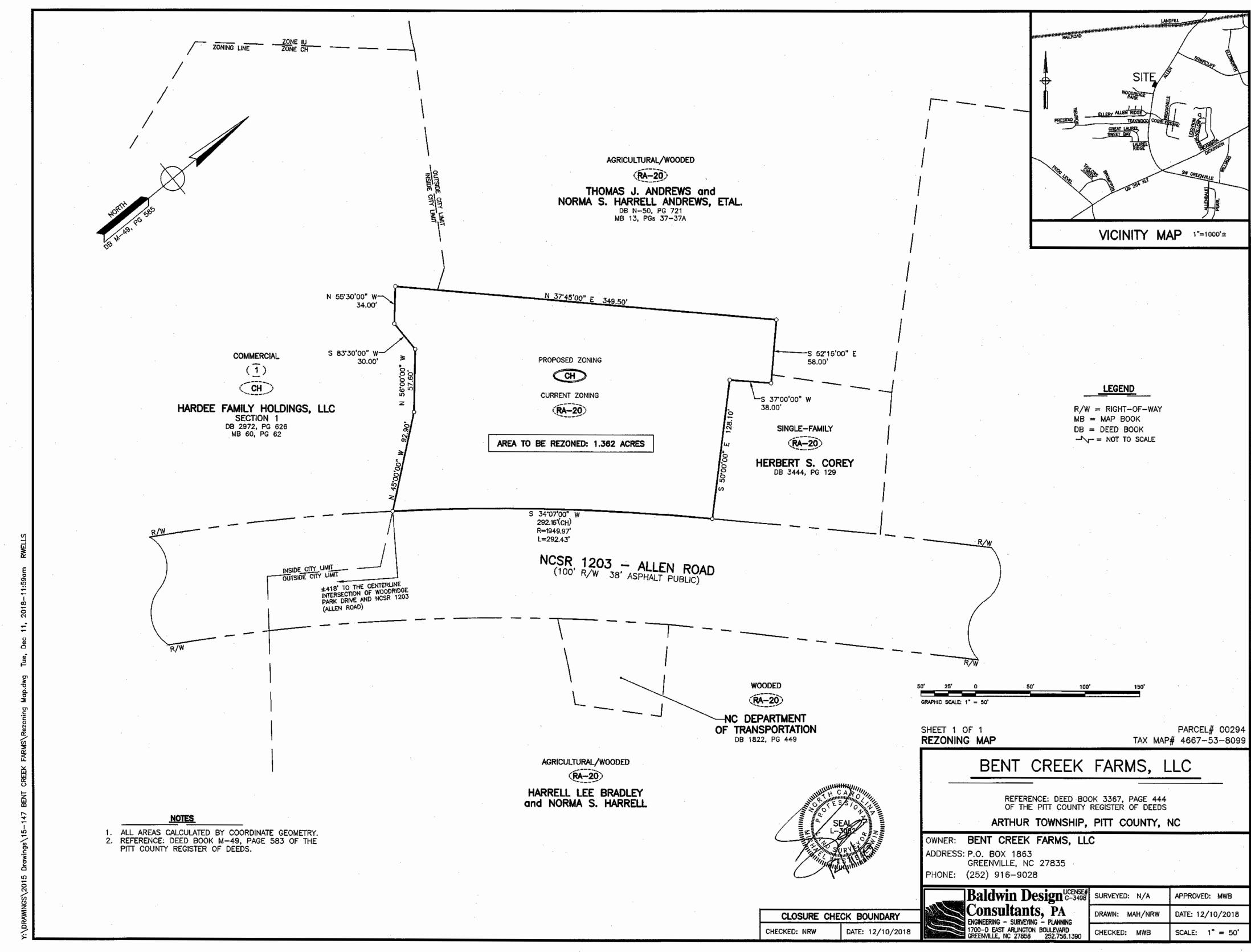
Attachment Number 1 Page 1 of 14 Item #7

Bent Creek Farms, LLC Acres: 1.362 From: RA20 To: CH December 20, 2018





Attachment Number 1 Page 2 of 14 Item #7



# REZONING THOROUGHFARE/TRAFFIC VOLUME REPORT

Applicant: Bent Creek Farms, LLC Case No: 18-31

**Property Information** 

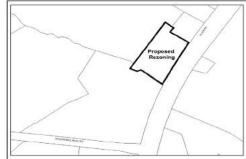
**Current Zoning:** RA20 (Residential-Agricultural)

**Proposed Zoning:** CH (Heavy Commercial)

Current Acreage: 1.362 acres

Location: Allen Rd, north of Woodridge Park Dr

Points of Access: Allen Rd



**Location Map** 

#### **Transportation Background Information**

#### 1.) Allen Road- State maintained

**Existing Street Section** Ultimate Thoroughfare Street Section 4 lanes divided with raised median Description/cross section 3 lanes - paved shoulder

Right of way width (ft) 60 90 Speed Limit (mph) 50 45

**Current ADT:** 16,980 (\*)

Design ADT: 12,000 vehicles/day (\*\*) 39,700 vehicles/day (\*\*)

**Controlled Access** No

Thoroughfare Plan Status Major Thoroughfare

Other Information: There are no sidewalks along Allen Road that service this property.

(\*) 2016 NCDOT count adjusted for a 2% annual growth rate **Notes:** 

(\*\*) Traffic volume based an operating Level of Service D for existing geometric conditions

ADT – Average Daily Traffic volume

**Transportation Improvement Program Status:** Project U-5875 to widen approximately 2.3 miles of Allen Road from a twolane roadway to a four-lane, median-divided roadway from Stantonsburg Road to Dickinson Avenue Extension (U.S. 13) in Greenville.

# Trips generated by proposed use/change

**Current Zoning: 30** -vehicle trips/day (\*) Proposed Zoning: 122 -vehicle trips/day (\*)

#### Estimated Net Change: increase of 92 vehicle trips/day (assumes full-build out)

(\* - These volumes are estimated and based on an average of the possible uses permitted by the current and proposed zoning.)

## **Impact on Existing Roads**

The overall estimated trips presented above are distributed based on current traffic patterns. The estimated ADTs on Allen Road are as follows:

1.) Allen Road, East of Site (50%): "No build" ADT of 16,980

> Estimated ADT with Proposed Zoning (full build) – 17,041 Estimated ADT with Current Zoning (full build) – 16,995

COG-#1098007-v1-Rezoning Case #18-31 - Bent Creek Farms LLC

Net ADT change = 46 (<1% increase)

Attachment Number 1 Page 4 of 14

Case No: 18-31	Applicant:	Bent Creek Farms, LLC
	No build" ADT of	
Estimated ADT with Proposed Zoning (fu Estimated ADT with Current Zoning (fu Net ADT	ll build) – <u>16,995</u>	o (<1% increase)
Staff Findings/Recommendations		
Based on possible uses permitted by the requested rezon the site on Allen Road, which is a net increase of 92 addi		rezoning classification could generate 122 trips to and from v.
During the review process, measures to mitigate the traff	ic will be determin	ed.

Attachment Number 1 Page 5 of 14 Item #7

 ${\tt COG-\#1098007-v1-Rezoning\_Case\_\#18-31\_-\_Bent\_Creek\_Farms\_\_LLC}$ 

	EXISTING ZONING
	RA20 (RESIDENTIAL-AGRICULTURAL) - PERMITTED USES
(1) General	, , , , , , , , , , , , , , , , , , ,
	Accessory use or building
	On-premise signs per Article N
(2) Residential	· · · · · · · · · · · · · · · · · · ·
a. S	ingle-family dwelling
	Master Plan Community per Article J
f. R	lesidential cluster development per Article M
k. F	amily care homes (see also 9-4-103)
q. R	oom renting
(3) Home Occupations	- None
(4) Governmental	
b. C	City of Greenville municipal government building or use (see also section 9-4-103)
(5) Agricultural/Mining	Ţ
· / · · · · ·	arming; agricultural, horticulture, forestry (see also section 9-4-103)
	Vayside market for farm products produced on-site
	Gennel (see also section 9-4-103)
	table; horse only (see also section 9-4-103)
	table; per definition (see also section 9-4-103)
	nimal boarding not otherwise listed; outside facility, as an accessory or principal use
I. B	seekeeping; minor use (see also section 9-4-103)
(6) Recreational/Enter	
	Public park or recreational facility
	rivate noncommercial park or recreational facility
(7) Office/Financial/Me	
(8) Services	
o. C	Church or place of worship (see also section 9-4-103)
(9) Repair - None	
(10) Retail Trade - Non	е
(11) Wholesale/Rental,	/Vehicle-Mobile Home Trade - None
(12) Construction	
c. C	Construction office; temporary, inclding modular office (see also section 9-4-103)
(13) Transportation - N	lone
(14) Manufacturing/W	
	ot otherwise listed - all categories) - None
	RA20 (RESIDENTIAL-AGRICULTURAL) - SPECIAL USES
(1) General - None	·
(2) Residential	
b. T	wo-family attached dwelling (duplex)
	Nobile home (see also section 9-4-103)
	letirement center or home
	Jursing, convalescent or matenity home; major care facility
	Jursing, convalescent or matenity home; minor care facility
(3) Home Occupations	

Attachment Number 1 Page 6 of 14 Item #7

	I
	Home occupation; not otherwise listed
	Home occupation; barber and beauty shop
	Home occupation; manicure, pedicure or facial salon
(4) Governmental	T
	Public utility building or use
(5) Agricultural/Mini	
	Greenhouse or plant nursery; including acessory sales
	Beekeeping; major use
	Solar energy facility
(6) Recreational/Ent	
	Golf course; 18-hole regulation length (see also section 9-4-103)
	Golf course; 9-hole regulation length (see also section 9-4-103)
	Tennis club; indoor and outdoor facilities
(7) Office/Financial/	Medical - None
(8) Services	
	Child day care facilities
	Adult day care facilities
	Cemetery
	School; junior and senior high (see also section 9-4-103)
	School; elementary (see also section 9-4-103)
i.	School; nursery and kindergarten (see also section 9-4-103)
(9) Repair - None	
(10) Retail Trade - No	one
(11) Wholesale/Rent	tal/Vehicle-Mobile Home Trade - None
(12) Construction - N	lone
(13) Transportation	- None
•	Warehousing - None
(15) Other Activities	(not otherwise listed - all categories) - None
	PROPOSED ZONING
	CH (HEAVY COMMERCIAL) - PERMITTED USES
(1) General	
a.	Accessory use or building
b.	Internal service facilities
C.	On-premise signs per Article N
d.	Off-premise signs per Article N
e.	Temporary uses; of listed district uses
f.	Retail sales; incidental
g.	Incidental assembly of products sold at retail or wholesale as an accessory to principal uses
(2) Residential - Non	<u>.</u> е
(3) Home Occupation	ns - None
(4) Governmental	
a.	Public utility building or use
b.	City of Greenville municipal government building or use (see also section 9-4-103)
C.	County or state government building or use not otherwise listed; excluding outside storage and major or minor repair

Attachment Number 1 Page 7 of 14 Item #7

d.	Federal government building or use
e.	County government operation center
g.	Liquor store, state ABC
(5) Agricultural/Mini	ng
a.	Farming; agricultural, horticulture, forestry (see also section 9-4-103)
b.	Greenhouse or plant nursery; including accessory sales
d.	Farmers market
e.	Kennel (see also section 9-4-103)
h.	Animal boarding not otherwise listed; outside facility, as an accessory or principal use
l.	Beekeeping; minor use (see also section 9-4-103)
(6) Recreational/Ente	
b.	Golf course; par three
C.	Golf driving range
c(1).	Tennis club; indoor and outdoor facilities
e.	Miniature golf or putt-putt course
f.	,
h.	Commercial recreation; indoor only, not otherwise listed
	Commercial recreation; indoor and outdoor, not otherwise listed
	Bowling alley
m(1).	Dining and entertainment establishment (see also section 9-4-103)
n.	Theater; movie or drama, indoor only
0.	Theater; movie or drama, including outdoor facilities
q.	Circus, carnival, or fair, temporary only (see also section 9-4-103)
S.	Athletic club; indoor only
t.	Athletic club; indoor and outdoor facilities
(7) Office/Financial/N	Medical
	Office; professional and business, not otherwise listed
	Operation/processing center
C.	Office; customer service, not otherwise listed, including accessory service delivery vehicle
	parking and indoor storage
d.	Bank, savings and loans or other savings or investment institutions
e.	Medical, dental, ophthalmology or similar clinic, not otherwise listed
f.	Veterinary clinic or animal hospital (see also animal boarding; outside facility, kennel and
	stable)
	Catalogue processing center
(8) Services	
	Funeral home
	Barber or beauty salon
	Manicure, pedicure or facial salon
	Auditorium
	Church or place of worship (see also section 9-4-103)
·	Museum
	Art gallery
S.	Hotel, motel bed and breakfast inn; limited stay lodging (see also residential quarters for
	resident manager, supervisor or caretaker and section 9-4-103)

Attachment Number 1 Page 8 of 14 Item #7

u.	Art studio including art and supply sales
V.	Photography studio including photo and supply sales
у.	TV and/or radio broadcast facilities, including receiving and transmission equipment and
	towers or cellular telephone and wireless communication towers
Z.	Printing or publishing service including graphic art, maps, newspapers, magazines and books
aa.	Catering service including food preparation (see also restaurant; conventional and fast food)
bb.	Civic organizations
CC.	Trade or business organizations
hh.	Exercise and weight loss studio; indoor only
kk.	Launderette; household users
II.	Dry cleaners; household users
mm.	Commercial laundries; linen supply
00.	Clothes alteration or shoe repair shop
pp.	Automobile wash
(9) Repair	
	Minor repair; as an accessory or principal use
C.	Upholsterer; automobile, truck, boat, or other vehicle, trailer or van
d.	Upholsterer; furniture
	Appliance; household and office equipment repair
	Jewelry, watch, eyewear or other personal item repair
(10) Retail Trade	
a.	Miscellaneous retail sales; non-durable goods, not otherwise listed
b.	Gasoline or automotive fuel sales; accessory or principal use, retail
C.	Wine shop; including on-premise consumption (see also section 9-4-103)
d.	Pharmacy
	Convenience store (see also gasoline sales)
	Office and school supply, equipment sales
	Fish market; excluding processing or packing
	Restaurant; conventional
	Restaurant; fast food
	Medical supply sales and rental of medically-related products including uniforms and related accessories
I.	Electronic; stereo, radio, computer, TV, etc sales and accessory repair
m.	Appliance; household use, sales and accessory repair, excluding outside storage
0.	Appliance; household, commercial or industrial use, sales and accessory repair, including
	outside storage
	Furniture and home furnishing sales not otherwise listed
	Floor covering, carpet and wall covering sales
r.	Antique sales, excluding vehicles
S.	Book or card store, news stand
	Hobby or craft shop
	Pet shop (see also animal boarding; outside facility)
V.	Video or music store; records, tape, CD and the like sales

Attachment Number 1 Page 9 of 14 Item #7

W.	Florist	
	Sporting goods sales and rental shop	
	Auto part sales (see also major and minor repair)	
	Pawnbroker	
bb.	Lawn and garden supply and household implement sales and accessory service	
CC.	Farm supply and commercial implement sales	
	Christmas tree sales lot; temporary only (see also section 9-4-103)	
	al/Vehicle-Mobile Home Trade	
a.	Wholesale; durable and nondurable goods, not otherwise listed	
	Rental of home furniture, appliances or electronics and medically-related products (see also	
division (10k.)		
C.	Rental of clothes and accessories; formal wear, and the like	
d.	Rental of automobiles, noncommercial trucks or trailers, recreational vehicles, motorcycles	
and boats		
e.	Rental of tractors and/or trailers, or other commercial or industrial vehicles or machinery	
f.	Automobiles, truck, recreational vehicle, motorcycles and boats sales and services (see also	
	major and minor repair)	
g.	Mobile home sales including accessory mobile home office	
(12) Construction	•	
b.	Licensed contractor; general electrical, plumbing, mechanical, etc including outside storage	
C.	Construction office; temporary, including modular office (see also section 9-4-103)	
e.	Building supply; lumber and materials sales, plumbing and/or electrical supply excluding	
	outdoor sales	
f.	Hardware store	
(13) Transportation		
C.	Taxi or limousine service	
e.	Parcel delivery service	
f.	Ambulance service	
h.	Parking lot or structure; principal use	
(14) Manufacturing/		
a.	Ice plant and freezer lockers	
b.	Dairy; production, storage, and shipment facilities	
C.	Bakery; production, storage, and shipment facilities	
g.	Cabinet, woodwork or frame shop; excluding furniture manufacturing or upholstery	
h.	Engraving; metal, glass or wood	
i.	Moving and storage of nonhazardous materials; excluding outside storage	
k.	Mini-storage warehouse, household; excluding outside storage	
m.	Warehouse; accessory to approved commercial or industrial uses within the district; excluding	
	outside storage	
	Tire recapping or retreading plant	
(15) Other Activities	(not otherwise listed - all categories) - None	
	CH (HEAVY COMMERCIAL) - SPECIAL USES	

Attachment Number 1 Page 10 of 14 Item #7

i. Residential quarters for resident manager, supervisor or caretaker; excluding mobile home  j. Residential quarters for resident manager, supervisor or caretaker; including mobile home  (3) Home Occupations - None (4) Governmental - None (5) Agricultural/Mining  m. Beekeeping; major use (6) Recreational/Entertainment  d. Game center  l. Billiard parlor or pool hall  m. Public or private club  r. Adult uses  u. Internet sweepstakes business (see also section 9-4-103)  (7) Office/Financial/Medical - None (8) Services  a. Child day care facilities  b. Adult day care facilities  l. Convention center; private  dd. Massage establishment  ff(1). Mental health, emotional or physical rehabilitation day program facility (9) Repair  a. Major repair; as an accessory or principal use	(1) General - None			
i, Residential quarters for resident manager, supervisor or caretaker; including mobile home  (3) Home Occupations - None (4) Governmental - None (5) Agricultural/Mining	(2) Residential			
(3) Home Occupations - None (4) Governmental - None (5) Agricultural/Mining	i.	Residential quarters for resident manager, supervisor or caretaker; excluding mobile home		
(4) Governmental - None (5) Agricultural/Mining	j.	Residential quarters for resident manager, supervisor or caretaker; including mobile home		
(6) Agricultural/Mining m. Beekeeping; major use (6) Recreational/Entertainment d. Game center l. Billiard parlor or pool hall m. Public or private club r. Adult uses u. Internet sweepstakes business (see also section 9-4-103) (7) Office/Financial/Medical - None (8) Services a. Child day care facilities b. Adult day care facilities l. Convention center; private dd. Massage establishment ff(1). Mental health, emotional or physical rehabilitation day program facility (9) Repair a. Major repair; as an accessory or principal use (10) Retail Trade j. Restaurant and/or dining and entertainment establishment; regulated outdoor activities n. Appliance; commercial use, sales and accessory repair; excluding outside storage z. Flea market ff. Tobacco shop (Class 1) (see also section 9-4-103) gg. Tobacco shop (Class 2) (see also section 9-4-103) hh. Hookah café (see also section 9-4-103) [11) Wholesale/Rental/Vehicle-Mobile Home Trade - None [12) Construction - None	(3) Home Occupation	is - None		
m. Beekeeping; major use (6) Recreational/Entertainment d. Game center l. Billiard parlor or pool hall m. Public or private club r. Adult uses u. Internet sweepstakes business (see also section 9-4-103) (7) Office/Financial/Medical - None (8) Services a. Child day care facilities b. Adult day care facilities l. Convention center; private dd. Massage establishment ff(1). Mental health, emotional or physical rehabilitation day program facility (9) Repair a. Major repair; as an accessory or principal use (10) Retail Trade j. Restaurant and/or dining and entertainment establishment; regulated outdoor activities n. Appliance; commercial use, sales and accessory repair; excluding outside storage z. Flea market ff. Tobacco shop (Class 1) (see also section 9-4-103) gg. Tobacco shop (Class 2) (see also section 9-4-103) hh. Hookah café (see also section 9-4-103) hh. Hookah café (see also section 9-4-103) (11) Wholesale/Rental/Vehicle-Mobile Home Trade - None	(4) Governmental - N	one		
(6) Recreational/Entertainment  d. Game center  l. Billiard parlor or pool hall  m. Public or private club  r. Adult uses  u. Internet sweepstakes business (see also section 9-4-103)  (7) Office/Financial/Medical - None  (8) Services  a. Child day care facilities  b. Adult day care facilities  l. Convention center; private  dd. Massage establishment  ff(1). Mental health, emotional or physical rehabilitation day program facility  (9) Repair  a. Major repair; as an accessory or principal use  (10) Retail Trade  j. Restaurant and/or dining and entertainment establishment; regulated outdoor activities  n. Appliance; commercial use, sales and accessory repair; excluding outside storage  z. Flea market  ff. Tobacco shop (Class 1) (see also section 9-4-103)  gg. Tobacco shop (Class 2) (see also section 9-4-103)  hh. Hookah café (see also section 9-4-103)  hh. Hookah café (see also section 9-4-103)  (11) Wholesale/Rental/Vehicle-Mobile Home Trade - None  (12) Construction - None	(5) Agricultural/Minir	ng		
d. Game center  I. Billiard parlor or pool hall  m. Public or private club  r. Adult uses  u. Internet sweepstakes business (see also section 9-4-103)  (7) Office/Financial/Medical - None  (8) Services  a. Child day care facilities  b. Adult day care facilities  l. Convention center; private  dd. Massage establishment  ff(1). Mental health, emotional or physical rehabilitation day program facility  (9) Repair  a. Major repair; as an accessory or principal use  (10) Retail Trade  j. Restaurant and/or dining and entertainment establishment; regulated outdoor activities  n. Appliance; commercial use, sales and accessory repair; excluding outside storage  z. Flea market  ff. Tobacco shop (Class 1) (see also section 9-4-103)  gg. Tobacco shop (Class 2) (see also section 9-4-103)  hh. Hookah café (see also section 9-4-103)  hh. Hookah café (see also section 9-4-103)  (11) Wholesale/Rental/Vehicle-Mobile Home Trade - None  (12) Construction - None	m.	Beekeeping; major use		
I. Billiard parlor or pool hall m. Public or private club r. Adult uses u. Internet sweepstakes business (see also section 9-4-103)  (7) Office/Financial/Medical - None (8) Services a. Child day care facilities b. Adult day care facilities l. Convention center; private dd. Massage establishment ff(1). Mental health, emotional or physical rehabilitation day program facility (9) Repair a. Major repair; as an accessory or principal use (10) Retail Trade j. Restaurant and/or dining and entertainment establishment; regulated outdoor activities n. Appliance; commercial use, sales and accessory repair; excluding outside storage z. Flea market ff. Tobacco shop (Class 1) (see also section 9-4-103) gg. Tobacco shop (Class 2) (see also section 9-4-103) hh. Hookah café (see also section 9-4-103) (11) Wholesale/Rental/Vehicle-Mobile Home Trade - None (12) Construction - None	(6) Recreational/Ente	ertainment		
m. Public or private club r. Adult uses u. Internet sweepstakes business (see also section 9-4-103) (7) Office/Financial/Medical - None (8) Services a. Child day care facilities b. Adult day care facilities l. Convention center; private dd. Massage establishment ff(1). Mental health, emotional or physical rehabilitation day program facility (9) Repair a. Major repair; as an accessory or principal use (10) Retail Trade j. Restaurant and/or dining and entertainment establishment; regulated outdoor activities n. Appliance; commercial use, sales and accessory repair; excluding outside storage z. Flea market ff. Tobacco shop (Class 1) (see also section 9-4-103) gg. Tobacco shop (Class 2) (see also section 9-4-103) hh. Hookah café (see also section 9-4-103) (11) Wholesale/Rental/Vehicle-Mobile Home Trade - None (12) Construction - None	d.	Game center		
r. Adult uses  u. Internet sweepstakes business (see also section 9-4-103)  (7) Office/Financial/Medical - None  (8) Services  a. Child day care facilities  b. Adult day care facilities  l. Convention center; private  dd. Massage establishment  ff(1). Mental health, emotional or physical rehabilitation day program facility  (9) Repair  a. Major repair; as an accessory or principal use  (10) Retail Trade  j. Restaurant and/or dining and entertainment establishment; regulated outdoor activities  n. Appliance; commercial use, sales and accessory repair; excluding outside storage  z. Flea market  ff. Tobacco shop (Class 1) (see also section 9-4-103)  gg. Tobacco shop (Class 2) (see also section 9-4-103)  hh. Hookah café (see also section 9-4-103)  (11) Wholesale/Rental/Vehicle-Mobile Home Trade - None  (12) Construction - None	l.	Billiard parlor or pool hall		
u. Internet sweepstakes business (see also section 9-4-103)  (7) Office/Financial/Medical - None  (8) Services  a. Child day care facilities b. Adult day care facilities l. Convention center; private dd. Massage establishment ff(1). Mental health, emotional or physical rehabilitation day program facility  (9) Repair  a. Major repair; as an accessory or principal use  (10) Retail Trade  j. Restaurant and/or dining and entertainment establishment; regulated outdoor activities  n. Appliance; commercial use, sales and accessory repair; excluding outside storage z. Flea market ff. Tobacco shop (Class 1) (see also section 9-4-103) gg. Tobacco shop (Class 2) (see also section 9-4-103) hh. Hookah café (see also section 9-4-103) (11) Wholesale/Rental/Vehicle-Mobile Home Trade - None (12) Construction - None	m. Public or private club			
(7) Office/Financial/Medical - None  (8) Services  a. Child day care facilities b. Adult day care facilities l. Convention center; private dd. Massage establishment ff(1). Mental health, emotional or physical rehabilitation day program facility (9) Repair a. Major repair; as an accessory or principal use (10) Retail Trade j. Restaurant and/or dining and entertainment establishment; regulated outdoor activities  n. Appliance; commercial use, sales and accessory repair; excluding outside storage z. Flea market ff. Tobacco shop (Class 1) (see also section 9-4-103) gg. Tobacco shop (Class 2) (see also section 9-4-103) hh. Hookah café (see also section 9-4-103) (11) Wholesale/Rental/Vehicle-Mobile Home Trade - None (12) Construction - None	r.	Adult uses		
a. Child day care facilities b. Adult day care facilities l. Convention center; private dd. Massage establishment ff(1). Mental health, emotional or physical rehabilitation day program facility  (9) Repair a. Major repair; as an accessory or principal use (10) Retail Trade j. Restaurant and/or dining and entertainment establishment; regulated outdoor activities  n. Appliance; commercial use, sales and accessory repair; excluding outside storage z. Flea market ff. Tobacco shop (Class 1) (see also section 9-4-103) gg. Tobacco shop (Class 2) (see also section 9-4-103) hh. Hookah café (see also section 9-4-103) (11) Wholesale/Rental/Vehicle-Mobile Home Trade - None (12) Construction - None				
a. Child day care facilities b. Adult day care facilities l. Convention center; private dd. Massage establishment ff(1). Mental health, emotional or physical rehabilitation day program facility  (9) Repair a. Major repair; as an accessory or principal use (10) Retail Trade j. Restaurant and/or dining and entertainment establishment; regulated outdoor activities  n. Appliance; commercial use, sales and accessory repair; excluding outside storage z. Flea market ff. Tobacco shop (Class 1) (see also section 9-4-103) gg. Tobacco shop (Class 2) (see also section 9-4-103) h. Hookah café (see also section 9-4-103)  (11) Wholesale/Rental/Vehicle-Mobile Home Trade - None (12) Construction - None		Medical - None		
b. Adult day care facilities  1. Convention center; private dd. Massage establishment  ff(1). Mental health, emotional or physical rehabilitation day program facility  (9) Repair  a. Major repair; as an accessory or principal use  (10) Retail Trade  j. Restaurant and/or dining and entertainment establishment; regulated outdoor activities  n. Appliance; commercial use, sales and accessory repair; excluding outside storage  z. Flea market  ff. Tobacco shop (Class 1) (see also section 9-4-103)  gg. Tobacco shop (Class 2) (see also section 9-4-103)  hh. Hookah café (see also section 9-4-103)  (11) Wholesale/Rental/Vehicle-Mobile Home Trade - None  (12) Construction - None	(8) Services			
I. Convention center; private  dd. Massage establishment  ff(1). Mental health, emotional or physical rehabilitation day program facility  (9) Repair  a. Major repair; as an accessory or principal use  (10) Retail Trade  j. Restaurant and/or dining and entertainment establishment; regulated outdoor activities  n. Appliance; commercial use, sales and accessory repair; excluding outside storage  z. Flea market  ff. Tobacco shop (Class 1) (see also section 9-4-103)  gg. Tobacco shop (Class 2) (see also section 9-4-103)  hh. Hookah café (see also section 9-4-103)  (11) Wholesale/Rental/Vehicle-Mobile Home Trade - None  (12) Construction - None				
dd. Massage establishment  ff(1). Mental health, emotional or physical rehabilitation day program facility  (9) Repair  a. Major repair; as an accessory or principal use  (10) Retail Trade  j. Restaurant and/or dining and entertainment establishment; regulated outdoor activities  n. Appliance; commercial use, sales and accessory repair; excluding outside storage  z. Flea market  ff. Tobacco shop (Class 1) (see also section 9-4-103)  gg. Tobacco shop (Class 2) (see also section 9-4-103)  hh. Hookah café (see also section 9-4-103)  (11) Wholesale/Rental/Vehicle-Mobile Home Trade - None  (12) Construction - None				
ff(1). Mental health, emotional or physical rehabilitation day program facility  (9) Repair  a. Major repair; as an accessory or principal use  (10) Retail Trade  j. Restaurant and/or dining and entertainment establishment; regulated outdoor activities  n. Appliance; commercial use, sales and accessory repair; excluding outside storage  z. Flea market  ff. Tobacco shop (Class 1) (see also section 9-4-103)  gg. Tobacco shop (Class 2) (see also section 9-4-103)  hh. Hookah café (see also section 9-4-103)  (11) Wholesale/Rental/Vehicle-Mobile Home Trade - None  (12) Construction - None				
(9) Repair  a. Major repair; as an accessory or principal use  (10) Retail Trade  j. Restaurant and/or dining and entertainment establishment; regulated outdoor activities  n. Appliance; commercial use, sales and accessory repair; excluding outside storage  z. Flea market  ff. Tobacco shop (Class 1) (see also section 9-4-103)  gg. Tobacco shop (Class 2) (see also section 9-4-103)  hh. Hookah café (see also section 9-4-103)  (11) Wholesale/Rental/Vehicle-Mobile Home Trade - None  (12) Construction - None				
a. Major repair; as an accessory or principal use  (10) Retail Trade  j. Restaurant and/or dining and entertainment establishment; regulated outdoor activities  n. Appliance; commercial use, sales and accessory repair; excluding outside storage  z. Flea market  ff. Tobacco shop (Class 1) (see also section 9-4-103)  gg. Tobacco shop (Class 2) (see also section 9-4-103)  hh. Hookah café (see also section 9-4-103)  (11) Wholesale/Rental/Vehicle-Mobile Home Trade - None  (12) Construction - None	ff(1).	Mental health, emotional or physical rehabilitation day program facility		
(10) Retail Trade  j. Restaurant and/or dining and entertainment establishment; regulated outdoor activities  n. Appliance; commercial use, sales and accessory repair; excluding outside storage  z. Flea market  ff. Tobacco shop (Class 1) (see also section 9-4-103)  gg. Tobacco shop (Class 2) (see also section 9-4-103)  hh. Hookah café (see also section 9-4-103)  (11) Wholesale/Rental/Vehicle-Mobile Home Trade - None  (12) Construction - None	(9) Repair			
j. Restaurant and/or dining and entertainment establishment; regulated outdoor activities  n. Appliance; commercial use, sales and accessory repair; excluding outside storage  z. Flea market  ff. Tobacco shop (Class 1) (see also section 9-4-103)  gg. Tobacco shop (Class 2) (see also section 9-4-103)  hh. Hookah café (see also section 9-4-103)  (11) Wholesale/Rental/Vehicle-Mobile Home Trade - None  (12) Construction - None	a.	Major repair; as an accessory or principal use		
n. Appliance; commercial use, sales and accessory repair; excluding outside storage  z. Flea market  ff. Tobacco shop (Class 1) (see also section 9-4-103)  gg. Tobacco shop (Class 2) (see also section 9-4-103)  hh. Hookah café (see also section 9-4-103)  (11) Wholesale/Rental/Vehicle-Mobile Home Trade - None  (12) Construction - None	(10) Retail Trade			
z. Flea market  ff. Tobacco shop (Class 1) (see also section 9-4-103)  gg. Tobacco shop (Class 2) (see also section 9-4-103)  hh. Hookah café (see also section 9-4-103)  (11) Wholesale/Rental/Vehicle-Mobile Home Trade - None  (12) Construction - None	j.	Restaurant and/or dining and entertainment establishment; regulated outdoor activities		
ff. Tobacco shop (Class 1) (see also section 9-4-103)  gg. Tobacco shop (Class 2) (see also section 9-4-103)  hh. Hookah café (see also section 9-4-103)  (11) Wholesale/Rental/Vehicle-Mobile Home Trade - None  (12) Construction - None	n.	Appliance; commercial use, sales and accessory repair; excluding outside storage		
gg. Tobacco shop (Class 2) (see also section 9-4-103) hh. Hookah café (see also section 9-4-103) (11) Wholesale/Rental/Vehicle-Mobile Home Trade - None (12) Construction - None	Z.	Flea market		
hh. Hookah café (see also section 9-4-103) (11) Wholesale/Rental/Vehicle-Mobile Home Trade - None (12) Construction - None	ff.	Tobacco shop (Class 1) (see also section 9-4-103)		
(11) Wholesale/Rental/Vehicle-Mobile Home Trade - None (12) Construction - None	gg.	Tobacco shop (Class 2) (see also section 9-4-103)		
(12) Construction - None	hh.	Hookah café (see also section 9-4-103)		
\ \ \ \ \ \ \ \ \ \ \ \ \ \ \ \ \ \ \	(11) Wholesale/Renta	al/Vehicle-Mobile Home Trade - None		
(13) Transportation - None	(12) Construction - N	one		
	(13) Transportation -	None		
(14) Manufacturing/Warehousing	(14) Manufacturing/\	Varehousing		
d. Stone or monument cutting, engraving	d.	Stone or monument cutting, engraving		
j. Moving and storage; including outside storage	j.	Moving and storage; including outside storage		
I. Warehouse or mini-storage warehouse, commercial or industrial; including outside storage	I.	Warehouse or mini-storage warehouse, commercial or industrial; including outside storage		
y. Recycling collection station or facilities	٧.	Recycling collection station or facilities		
(15) Other Activities (not otherwise listed - all categories)	-			
a. Other activities; personal services not otherwise listed				
b. Other activities; professional services not otherwise listed				
c. Other activities; commercial services not otherwise listed				

Attachment Number 1 Page 11 of 14 Item #7

d. Other activities; retail sales not otherwise listed

Attachment Number 1 Page 12 of 14 Item #7

# BUFFERYARD SETBACK AND VEGETATION SCREENING CHART

For Illustrative Purposes Only

Bufferyard Requirments: Match proposed land use with adjacent permitted land use or adjacent vacant zone/nonconforming use to determine applicable bufferyard.

PROPOSED LAND USE CLASS (#)		ADJACENT	PERMITTED LAND U	SE CLASS (#)			ACANT ZONE OR FORMING USE	PUBLIC/PRIVATE STREETS OR R.R.
	Single-Family Residential (1)	Multi-Family Residential (2)	Office/Institutional, light Commercial, Service (3)	Heavy Commercial, Light Industry (4)	Heavy Industrial (5)	Residential (1) - (2)	Non-Residential (3) - (5)	
Multi-Family Development (2)	С	В	В.	В	В	С	В	А
Office/Institutional, Light Commercial, Service (3)	D	D	В	В	В	D	В	А
Heavy Commercial, Light Industry (4)	E	E	В	В	В	Е	В	А
Heavy Industrial (5)	F	F	В	В	В	F	В	A

Lot Size	Width	For every 100 linear feet
Less than 25,000 sq.ft.	4'	2 large street trees
25,000 to 175,000 sq.ft.	6'	2 large street trees
Over 175,000 sq.ft.	10'	2 large street trees

Bufferyard B (no screen required)		
Lot Size	Width	
Less than 25,000 sq.ft.	4.	
25,000 to 175,000 sq.ft.	6'	
Over 175,000 sq.ft.	10'	

Bufferyard C (screen required)		
Width	For every 100 linear feet	
10'	3 large evergreen trees 4 small evergreens 16 evergreen shrubs	

Where a fence or evergreen hedge (additional materials) is provided, the bufferyard width may be reduced to eight (8) feet.

is provided.

Bufferyard D (screen required)		
Width	For every 100 linear feet	
	4 large evergreen trees	
20'	6 small evergreens	
1,000	16 evergreen shrubs	

Bufferyard width may be reduced by fifty (50%) percent if a fence, evergreen hedge (additional material) or earth berm is provided.

Width	For every 100 linear feet
	8 large evergreen trees
50'	10 small evergreens
	36 evergreen shrubs

Bufferyard width may be reduced by fifty (50%) percent if a fence, evergreen hedge (additional material) or earth berm is provided.

Parking Area: Thirty (30) inch high screen required for all parking areas located within fifty (50) feet of a street right-of-way.

Attachment Number 1

R	RESIDENTIAL DI	ENSITY	CHART
Density Level	Future Land Use and Character Type	Applicable Zoning District(s)	Units per Acre***
	Uptown Edge (UE)	CDF and CD*	CDF: 17 units per acre
High	Mixed Use, High Intensity	OR	17 units per acre
	(MUHI)	R6	17 units per acre
	Residential, High Density	R6	17 units per acre
	Madical Transition (MT)	17 units per acre	
	Medical-Transition (MT)	MR	17 units per acre
		OR	17 units per acre
	Mixed Use (MU)	R6	17 units per acre
		R6A	9 units per acre
High to Medium	Uptown Neighborhood (UN)	R6S	7 units per acre
	Traditional Neighborhood,	R6	17 units per acre
	Medium-High Density (TNMH)	R6A	9 units per acre
		R6S	7 units per acre
	Traditional Neighborhood, Low-	R9	6 units per acre
		5 units per acre	
		R15S	3 units per acre
Medium to Low		R9S	5 units per acre
	Residential, Low-Medium	R15S	3 units per acre
	Density (LMHR)	RA20	4 units per acre
		MRS	4 units per acre

<sup>\*</sup> The residential density of the CD zoning district is based on the size of the mechanically conditioned floor area. See Section 9-4-153 in the City Code for development standards.

Attachment Number 1 Page 14 of 14 Item #7

<sup>\*\*\*</sup> Maximim allowable density in the respective zoning district.



# City of Greenville, North Carolina

Meeting Date: 1/15/2019 Time: 6:00 PM

#### **Title of Item:**

Ordinance requested by Bobby W. Joyner to rezone 12.943 acres located along the northern right-of-way of East Fire Tower Road and adjacent to Meeting Place Subdivision from RA20 (Residential-Agricultural) to OR (Office-Residential [High Density Multi-family]).

#### **Explanation:**

**Abstract:** The City has received a request from Bobby W. Joyner to rezone 12.943 acres located along the northern right-of-way of East Fire Tower Road and adjacent to Meeting Place Subdivision from RA20 (Residential-Agricultural) to OR (Office-Residential [High Density Multi-family]).

## **Required Notices:**

Planning and Zoning meeting notice (property owner and adjoining property owner letter) mailed on December 31, 2018.

On-site sign(s) posted on December 31, 2018.

City Council public hearing notice (property owner and adjoining property owner letter) mailed - N/A at this time.

Public hearing legal advertisement published - N/A at this time.

#### **Comprehensive Plan:**

The Future Land Use and Character Map recommends commercial (C) at the northeastern corner of the intersection of East Fire Tower Road and Charles Boulevard, transitioning to office/institutional (OI) to the north and traditional neighborhood, medium-high density (TNMH) to the east.

Further, the Future Land Use and Character Map recommends potential conservation/open space (PCOS) along Meeting House Branch.

Traditional Neighborhood, Medium-High Density

-

Primarily residential area featuring a mix of higher density housing types ranging from multifamily, townhomes, and small-lot single- family detached. They are typically located within a walkable distance to a neighborhood activity center. Traditional neighborhoods should have a walkable street network of small blocks, a defined center and edges, and connections to surrounding development.

#### Intent:

- Provide streetscape features such as sidewalks, street trees, and lighting
- Allow neighborhood-scale commercial or mixed use centers at key intersections within neighborhoods

Primary Uses:

Multi-family residential

Single-family residential attached (townhomes) and detached (small-lot)

Secondary Uses:

Institutional (neighborhood scale)

#### Office/Institutional:

These areas serve as a transition between more intense commercial areas and surrounding neighborhoods. The form of future development should take a more walkable pattern with shorter blocks, buildings near streets, shared parking, and connections to surrounding development.

#### Intent:

- Provide connectivity to nearby uses (paths, streets)
- Locate new buildings near street on at least one side and accommodate parking to the side or rear of buildings; cluster buildings to consolidate and share surface parking
- Improve/provide public realm features such as signs, sidewalks, landscaping
- Reduce access-points into development for pedestrian and vehicular safety

Primary Uses:

Office

Institutional/Civic

#### Commercial

Primarily community- and regional-scale commercial development situated near and along major roadway corridors. Existing development is characterized by buildings set back from streets behind surface parking. That existing pattern should evolve to become more walkable with shorter blocks, buildings near streets, shared parking, and connections to surrounding development.

#### Intent:

- Provide connectivity to nearby uses (paths, streets)
- Locate new buildings near street on at least one side and accommodate parking to the side or rear of buildings
- Improve/provide public realm features such as signs, sidewalks, landscaping
- Reduce access-points into development for pedestrian and vehicular safety
- Reduce and consolidate surface parking

Primary uses:

Commercial (small and large format)

Office

Secondary uses:

Institutional/civic

Potential conservation/open space (PCOS)

The Future Land Use and Character Map identifies certain areas as potential conservation/open space. Much of this area is designated based upon data on flood-prone land and environmental constraints that may not correspond precisely with conditions on the ground. Seeing an area designated this way is the beginning of a conversation. When considering rezoning requests or other development proposals, some areas classified as potential conservation/open space may be determined not to contain anticipated limitations on development, or that existing concerns can reasonably be mitigated. In such cases, the future preferred land use should be based on adjacent Land Use and Character designations, contextual considerations, and the general policies of the comprehensive plan.

#### Intent:

- Conserve environmentally-sensitive land
- Buffer incompatible land uses with open space
- Provide open space network through the city for recreation
- Conservation/open space buffers adjacent to industrial development should be maintained at a width based on the type of industry and its potential to create compatibility problems
- Greenways and greenway connectors should be maintained to be consistent with the Greenway Plan.

#### Thoroughfare/Traffic Report Summary (PWD-Engineering Division):

Based on possible uses permitted by the requested rezoning, the proposed rezoning classification could generate 1,031 trips to and from the site on East Fire Tower Road, which is a net increase of 600 trips per day.

During the review process, measures to mitigate traffic will be determined.

## **History/Background:**

In 1972, the property was incorporated into the City's extra-territorial jurisdiction (ETJ) and zoned to its present zoning.

#### **Present Land Use:**

One (1) single-family residence and farmland

#### Water/Sewer:

Water and sanitary sewer are available to the subject property.

#### **Historic Sites:**

There are no known effects on designated sites.

#### **Environmental Conditions/Constraints:**

Meeting House Branch is along the northern property line and a blue line stream traverses the property. There is not mapped flood plain on the subject property. This propery may contains wetlands and is subject to the reparian buffer rules.

The property is located in the Meeting House Branch Watershed. If stormwater rules apply, it would require 10-year detention and nitrogen and phosphorous reduction.

#### **Surrounding Land Uses and Zoning:**

North: R6 amd R6S - Farmland

South: RA20 - Farmland (under common ownership of the applicant) and one

(1) single-family dwelling

East: R6S - Meeting Place Subdivision (single-family)

West: CG and OR - Farmland

#### **Density Estimates:**

Under the current zoning, the site could accommodate 40-45 single-family lots.

Under proposed zoning, the site could accommodate 145-155 multi-family units (1, 2 and 3 bedroom units).

The anticipated build-out is within 2-3 years.

#### **Fiscal Note:** No cost to the City.

#### **Recommendation:**

In staff's opinion, the request is <u>in compliance</u> with <u>Horizons 2026: Greenville's Community Plan</u> and the Future Land Use and Character Map.

<u>"In compliance"</u> with the comprehensive plan" should be construed as meaning the requested zoning is (i) either specifically recommended in the text of the Horizons Plan (or addendum to the plan) or is predominantly or completely surrounded by the same or compatible and desirable zoning and (ii) promotes the desired urban form. The requested district is considered desirable and in the public interest, and staff recommends approval of the requested rezoning.

If the Planning and Zoning Commission determines to recommend approval of the request, in order to comply with statutory requirements, it is recommended that the motion be as follows:

"Motion to recommend approval of the proposed rezoning, to advise that it is consistent with the comprehensive plan and other applicable plans, and to adopt the staff report which addresses plan consistency and other matters."

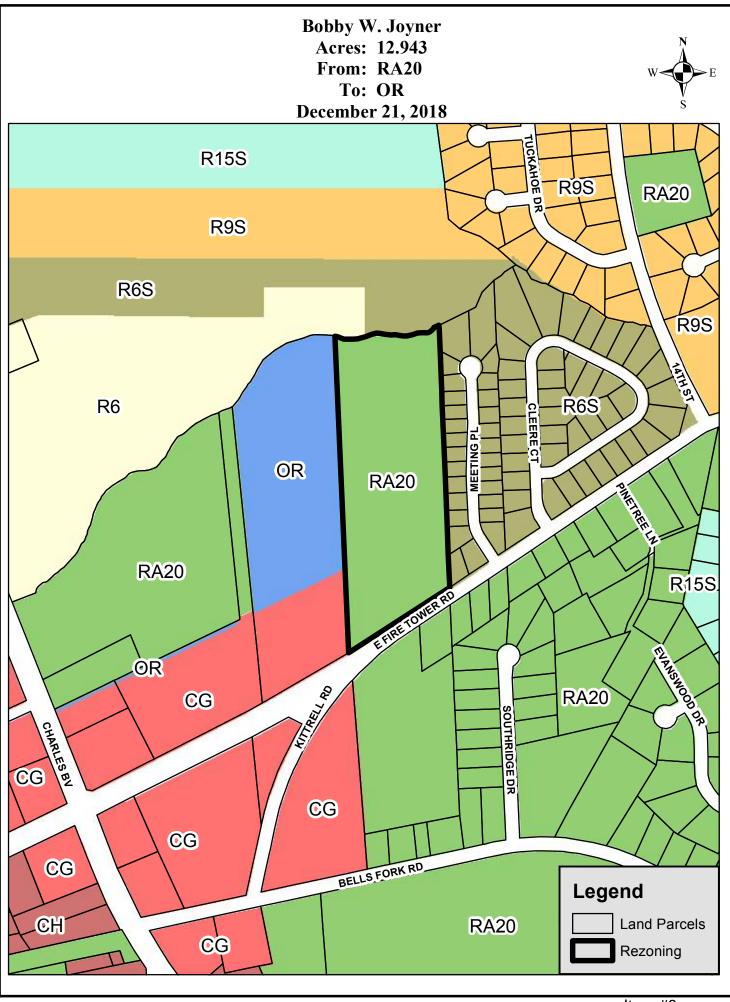
If the Planning and Zoning Commission determines to recommend denial of the request, in order to comply with statutory requirements, it is recommended that the motion be as follows:

"Motion to recommend denial of the proposed rezoning, to advise that it is inconsistent with the comprehensive plan or other applicable plans, and to adopt the staff report which addresses plan consistency and other matters."

Note: In addition to the other criteria, the Planning and Zoning Commission and City Council shall consider the entire range of permitted and special uses for the existing and proposed zoning districts as listed under Title 9, Chapter 4, Article D of the Greenville City Code.

#### **ATTACHMENTS:**

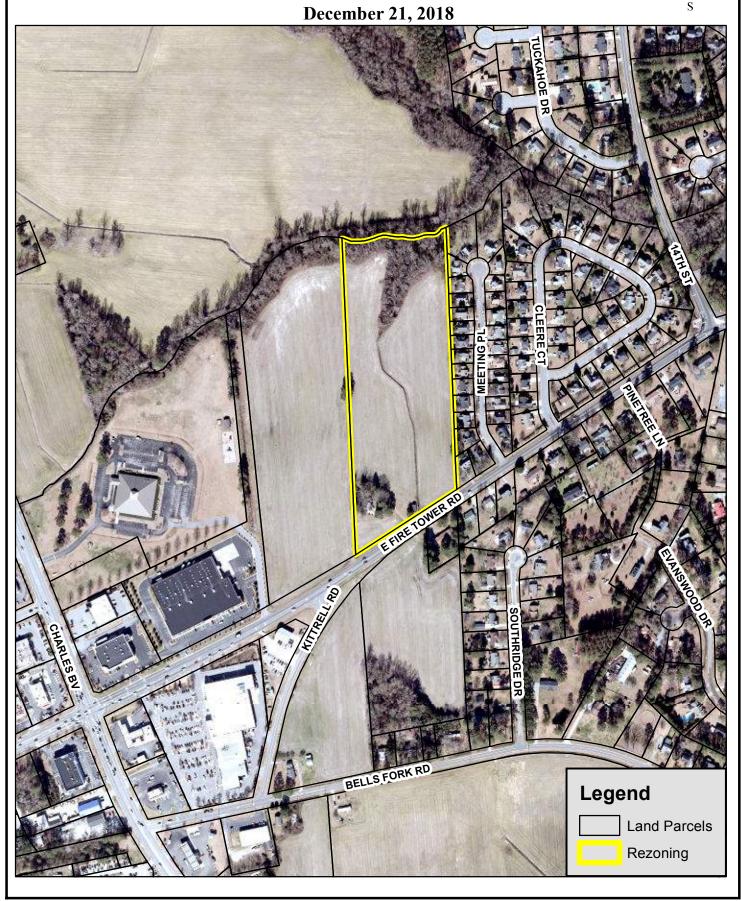
Attachments



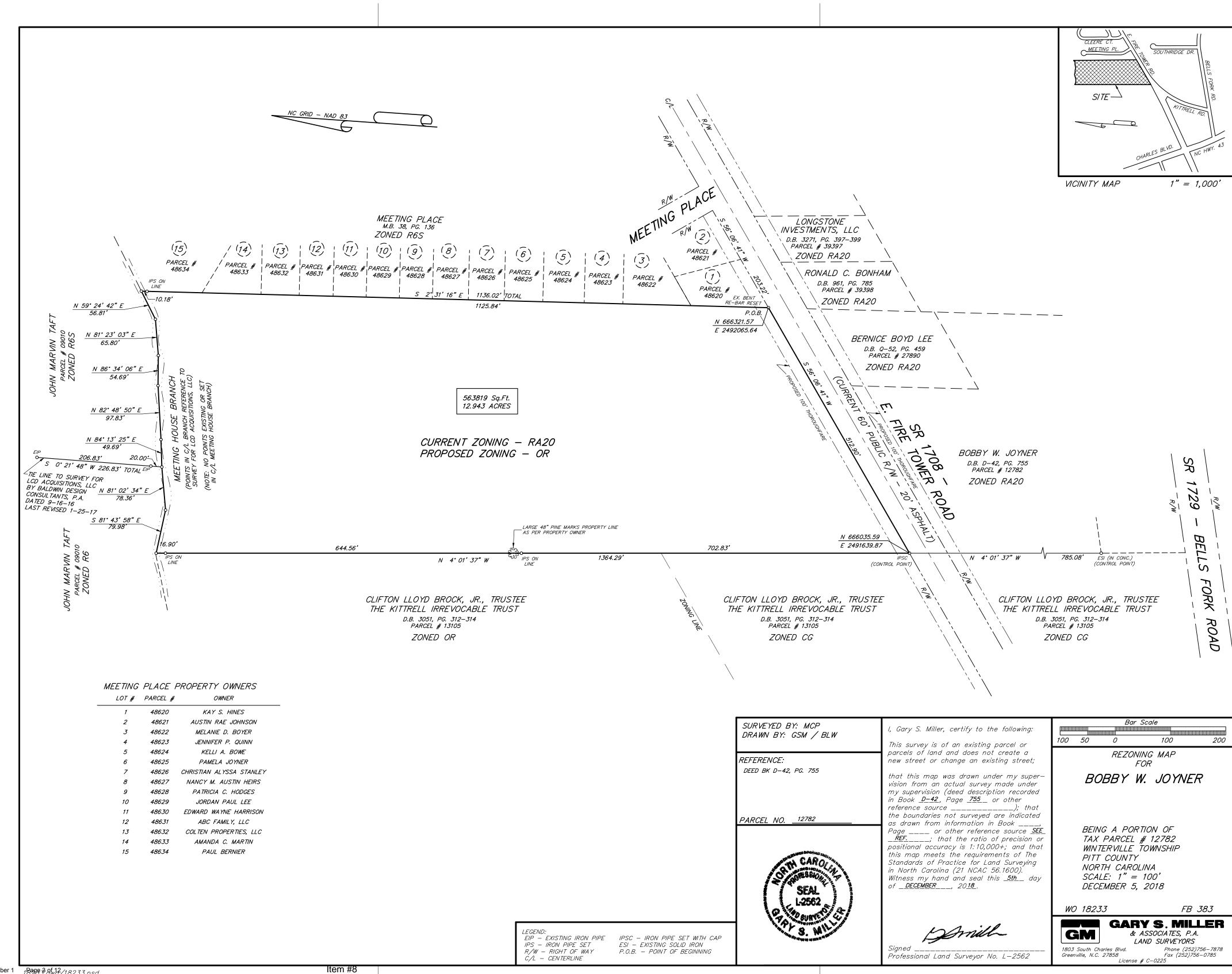
Attachment Number 1 Page 1 of 12 Item #8

Bobby W. Joyner Acres: 12.943 From: RA20 To: OR





Attachment Number 1 Page 2 of 12 Item #8



## REZONING THOROUGHFARE/TRAFFIC VOLUME REPORT

Case No: 18-33 Applicant: Bobby W. Joyner

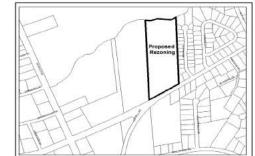
**Property Information** 

**Current Zoning:** RA20 (Residential-Agricultural)

**Proposed Zoning:** OR (Office-Residential [High Density Multi-Family])

Ņ

**Location Map** 



Current Acreage: 12.943 acres

**Location:** Fire Tower Rd, east of Charles Blvd

**Points of Access:** Fire Tower Rd

#### **Transportation Background Information**

#### 1.) Fire Tower Road-State maintained

Existing Street Section

Description/cross section

2 lanes - paved shoulder

Digital of year width (6)

4 lanes divided with raised median

Right of way width (ft) 60 100 Speed Limit (mph) 45 no change

**Current ADT**: 23,350 (\*)

**Design ADT**: 12,000 vehicles/day (\*\*) 39,700 vehicles/day (\*\*)

Controlled Access No

Thoroughfare Plan Status Major Thoroughfare

Other Information: There are no sidewalks along Fire Tower Road that service this property.

**Notes:** (\*) 2016 NCDOT count adjusted for a 2% annual growth rate

(\*\*) Traffic volume based an operating Level of Service D for existing geometric conditions

ADT – Average Daily Traffic volume

**Transportation Improvement Program Status:** Project U-5785, which involves widening a 0.6-mile stretch of Fire Tower Road between Charles Boulevard (N.C. 143) and 14th Street and Project U-5870, which involves widening Fire Tower Road to Portertown Road and widening Portertown Road to 10th Street (N.C. 33), a distance of 2.2 miles.

#### Trips generated by proposed use/change

Current Zoning: 431 -vehicle trips/day (\*) Proposed Zoning: 1,031 -vehicle trips/day (\*)

#### Estimated Net Change: increase of 600 vehicle trips/day (assumes full-build out)

(\* - These volumes are estimated and based on an average of the possible uses permitted by the current and proposed zoning.)

#### **Impact on Existing Roads**

The overall estimated trips presented above are distributed based on current traffic patterns. The estimated ADTs on Fire Tower Road are as follows:

1.) Fire Tower Road, East of Site (40%): "No build" ADT of 23,350

Estimated ADT with Proposed Zoning (full build) – 23,762 Estimated ADT with Current Zoning (full build) – 23,522

Net ADT change = 240 (1% increase)

Attachment Number 1 Page 4 of 12 Item #8

Case No: 18-33	Applicant:	Bobby W. Joyner
2.) Fire Tower Road , West of Site (60%): "No	build" ADT of	23,350
Estimated ADT with Proposed Zoning (full be Estimated ADT with Current Zoning (full be Net ADT cl	ouild) – 23,609	(2% increase)
Staff Findings/Recommendations		
Based on possible uses permitted by the requested rezoni from the site on Fire Tower Road, which is a net increase of		
During the review process, measures to mitigate the traffic	will be determine	ed.

Attachment Number 1 Page 5 of 12 Item #8

 $COG-\#1097999-v1-Rezoning\_Case\_\#18-33\_-\_Bobby\_Joyner$ 

	EXISTING ZONING
	RA20 (RESIDENTIAL-AGRICULTURAL) - PERMITTED USES
(1) General	
a.	Accessory use or building
C.	On-premise signs per Article N
(2) Residential	
a.	Single-family dwelling
b(1).	Master Plan Community per Article J
f.	Residential cluster development per Article M
k.	Family care homes (see also 9-4-103)
q.	Room renting
(3) Home Occupations - N	lone
(4) Governmental	
b.	City of Greenville municipal government building or use (see also section 9-4-103)
(5) Agricultural/Mining	
a.	Farming; agricultural, horticulture, forestry (see also section 9-4-103)
C.	Wayside market for farm products produced on-site
e.	Kennel (see also section 9-4-103)
f.	Stable; horse only (see also section 9-4-103)
g.	Stable; per definition (see also section 9-4-103)
h.	Animal boarding not otherwise listed; outside facility, as an accessory or principal use
I.	Beekeeping; minor use (see also section 9-4-103)
(6) Recreational/Entertain	nment
f.	Public park or recreational facility
g.	Private noncommercial park or recreational facility
(7) Office/Financial/Medi	cal - None
(8) Services	
0.	Church or place of worship (see also section 9-4-103)
(9) Repair - None	
(10) Retail Trade - None	
(11) Wholesale/Rental/Ve	ehicle-Mobile Home Trade - None
(12) Construction	
C.	Construction office; temporary, inclding modular office (see also section 9-4-103)
(13) Transportation - Non	e
(14) Manufacturing/Ware	housing - None
(15) Other Activities (not	otherwise listed - all categories) - None
	RA20 (RESIDENTIAL-AGRICULTURAL) - SPECIAL USES
(1) General - None	
(2) Residential	
b.	Two-family attached dwelling (duplex)
g.	Mobile home (see also section 9-4-103)
	Retirement center or home
0.	Nursing, convalescent or matenity home; major care facility
o(1).	Nursing, convalescent or matenity home; minor care facility
(3) Home Occupations	

Attachment Number 1 Page 6 of 12 Item #8

a.	Home occupation; not otherwise listed
b.	Home occupation; barber and beauty shop
C.	Home occupation; manicure, pedicure or facial salon
(4) Governmental	
a.	Public utility building or use
(5) Agricultural/Mining	
b.	Greenhouse or plant nursery; including acessory sales
m.	Beekeeping; major use
n.	Solar energy facility
(6) Recreational/Entertain	nment
a.	Golf course; 18-hole regulation length (see also section 9-4-103)
	Golf course; 9-hole regulation length (see also section 9-4-103)
	Tennis club; indoor and outdoor facilities
(7) Office/Financial/Media	
(8) Services	
•	Child day care facilities
	Adult day care facilities
	Cemetery
	School; junior and senior high (see also section 9-4-103)
	School; elementary (see also section 9-4-103)
	School; nursery and kindergarten (see also section 9-4-103)
(9) Repair - None	School, hursery and kindergarten (see also section 3-4-103)
(10) Retail Trade - None	
` '	<u>l</u> ehicle-Mobile Home Trade - None
(12) Construction - None	I
	<u></u>
(13) Transportation - Non (14) Manufacturing/Ware	
(15) Other Activities (not	otherwise listed - all categories) - None  PROPOSED ZONING
(4) 0	OR (OFFICE-RESIDENTIAL) - PERMITTED USES
(1) General	
	Accessory use or building
	Internal service facilities
	On-premise signs per Article N
	Retail sales; incidental
(2) Residential	
	Two-family attached dwelling (duplex)
	Multi-family development per Article I
	Family care homes (see also 9-4-103)
n.	Retirement center or home
0.	Nursing, convalescent or maternity home; major care facility
p.	Boarding or rooming house
q.	Room renting
(3) Home Occupations - N	lone
(4) Governmental	

Attachment Number 1 Page 7 of 12 Item #8

b.	City of Greenville municipal government building or use (see also section 9-4-103)
C.	County or state government building or use not otherwise listed; excluding outside storage and major or minor repair
d.	Federal government building or use
(5) Agricultural/Mining	3
	Farming; agricultural, horticulture, forestry (see also section 9-4-103)
(6) Recreational/Entertair	
f.	Public park or recreational facility
g.	Private noncommercial recreation; indoor only, not otherwise listed
(7) Office/Financial/Medic	cal
a.	Office; professional and business, not otherwise listed
b.	Operation/processing center
C.	Office; customer service, not otherwise listed, including accessory service delivery vehicle
	parking and indoor storage
d.	Bank, savings and loans or other savings or investment institutions
e.	Medical, dental, ophthalmology or similar clinic, not otherwise listed
(8) Services	
C.	Funeral home
e.	Barber or beauty salon
f.	Manicure, pedicure or facial salon
g.	School; junior and senior high (see also section 9-4-103)
h.	School; elementary (see also section 9-4-103)
i.	School; nursery and kindergarten (see also section 9-4-103)
j.	College and other institutions of higher learning
k.	Business or trade school
n.	Auditorium
0.	Church or place of worship (see also section 9-4-103)
p.	Library
q.	Museum
r.	Art gallery
u.	Art studio including art and supply sales
V.	Photography studio including photo and supply sales
W.	Recording studio
X.	Dance studio
y(2)	TV and/or radio broadcast facilities, including receiving and transmission equipment and
	towers not exceeding 120 feet in height or cellular telephone and wireless communication
	towers not exceeding 120 feet in height (see also section 9-4-103)
bb.	Civic organizations
CC.	Trade or business organizations
(9) Repair - None	
(10) Retail Trade	
	Book or card store, news stand
	Florist
ee.	Christmas tree sales lot; temporary only (see also section 9-4-103)

Attachment Number 1 Page 8 of 12 Item #8

(11) Wholesale/Rental/Ve	ehicle-Mobile Home Trade - None
(12) Construction	
a.	Licensed contractor; general electrical, plumbing, mechanical, etc excluding outside storage
C.	Construction office; temporary, including modular office (see also section 9-4-103)
(13) Transportation - Non	ie
(14) Manufacturing/Ware	
(15) Other Activities (not	otherwise listed - all categories) - None
	OR (OFFICE-RESIDENTIAL) - SPECIAL USES
(1) General - None	
(2) Residential	
d.	Land use intensity multi-family (LUI) development rating 50 per Article K
e.	Land use intensity multi-family (LUI) development rating 67 per Article K
i.	Residential quarters for resident manager, supervisor or caretaker; excluding mobile home
m.	Shelter for homeless or abused (see also section 9-4-103)
	Nursing, convalescent or maternity home; minor care facility
	Fraternity or sorority house
(3) Home Occupations - N	L Ione
(4) Governmental	
	Public utility building or use
(5) Agricultural/Mining - N	
(6) Recreational/Entertain	
	Tennis club; indoor and outdoor facilities
h.	Commercial recreation; indoor only, not otherwise listed
m(1).	Dining and entertainment establishment (see also section 9-4-103)
(7) Office/Financial/Medi	cal
f.	Veterinary clinic or animal hospital (see also animal boarding; outside facility, kennel and stable)
(8) Services	
	Child day care facilities
b.	Adult day care facilities
l.	Convention center; private
S.	Hotel, motel bed and breakfast inn; limited stay lodging (see also residential quarters for
	resident manager, supervisor or caretaker and section 9-4-103)
ff.	Mental health, emotional or physical rehabilitation day program facility
ff(1).	Mental health, emotional or physical rehabilitation day program facility
(9) Repair- None	
(10) Retail Trade - None	
h.	Restaurant; conventional
j.	Restaurant and/or dining and entertainment establishment; regulated outdoor activities
	ehicle-Mobile Home Trade - None
(12) Construction - None	

Attachment Number 1 Page 9 of 12 Item #8

(13) Transportation	
h.	Parking lot or structure; principal use
(14) Manufacturing/Ware	housing - None
(15) Other Activities (not	otherwise listed - all categories)
a.	Other activities; personal services not otherwise listed
b.	Other activities; professional services not otherwise listed

Attachment Number 1 Page 10 of 12 Item #8

# BUFFERYARD SETBACK AND VEGETATION SCREENING CHART

For Illustrative Purposes Only

Bufferyard Requirments: Match proposed land use with adjacent permitted land use or adjacent vacant zone/nonconforming use to determine applicable bufferyard.

PROPOSED LAND USE CLASS (#)	5	ADJACENT	PERMITTED LAND U	SE CLASS (#)			ACANT ZONE OR FORMING USE	PUBLIC/PRIVATE STREETS OR R.R
	Single-Family Residential (1)	Multi-Family Residential (2)	Office/Institutional, light Commercial, Service (3)	Heavy Commercial, Light Industry (4)	Heavy Industrial (5)	Residential (1) - (2)	Non-Residential (3) - (5)	
Multi-Family Development (2)	С	В	В.	В	В	С	В	А
Office/Institutional, Light Commercial, Service (3)	D	D	В	В	В	D	В	А
Heavy Commercial, Light Industry (4)	E	E	В	В	В	Е	В	А
Heavy Industrial (5)	F	F	В	В	В	F	В	А

Width

Lot Size	Width	For every 100 linear feet
Less than 25,000 sq.ft.	4'	2 large street trees
25,000 to 175,000 sq.ft.	6'	2 large street trees
Over 175,000 sq.ft.	10'	2 large street trees

Bufferyard B (no scr	een required)
Lot Size	Width
Less than 25,000 sq.ft.	4.
25,000 to 175,000 sq.ft.	6'
Over 175,000 sq.ft.	10'

Bu	fferyard C (screen required)	
Width	For every 100 linear feet	
10'	3 large evergreen trees 4 small evergreens 16 evergreen shrubs	

Where a fence or evergreen hedge (additional materials) is provided, the bufferyard width may be reduced to eight (8) feet.

is provided.

	16 evergreen shrubs		
Bufferyard wid	(th may be reduced by fifty (50%) percent if a fence,		

Bufferyard D (screen required)

For every 100 linear feet

4 large evergreen trees 6 small evergreens

evergreen hedge (additional material) or earth berm is provided

Width	For every 100 linear feet
	8 large evergreen trees
50'	10 small evergreens
	36 evergreen shrubs

Bufferyard width may be reduced by fifty (50%) percent if a fence, evergreen hedge (additional material) or earth berm is provided.

Parking Area: Thirty (30) inch high screen required for all parking areas located within fifty (50) feet of a street right-of-way.

RESIDENTIAL DENSITY CHART				
Density Level	Future Land Use and Character Type	Applicable Zoning District(s)	Units per Acre***	
High	Uptown Edge (UE)	CDF and CD*	CDF: 17 units per acre	
	Mixed Use, High Intensity (MUHI)	OR	17 units per acre	
		R6	17 units per acre	
	Residential, High Density	R6	17 units per acre	
	(HDR)	R6MH	17 units per acre	
	Medical-Transition (MT)	MR	17 units per acre	
	Mixed Use (MU)	OR	17 units per acre	
		R6	17 units per acre	
		R6A	9 units per acre	
High to Medium	Uptown Neighborhood (UN)	R6S	7 units per acre	
	Traditional Neighborhood, Medium-High Density (TNMH)	R6	17 units per acre	
		R6A	9 units per acre	
		R6S	7 units per acre	
	Traditional Neighborhood, Low- Medium Density (TNLM)	R9	6 units per acre	
		R9S	5 units per acre	
		R15S	3 units per acre	
Medium to Low	Residential, Low-Medium Density (LMHR)	R9S	5 units per acre	
		R15S	3 units per acre	
		RA20	4 units per acre	
		MRS	4 units per acre	

<sup>\*</sup> The residential density of the CD zoning district is based on the size of the mechanically conditioned floor area. See Section 9-4-153 in the City Code for development standards.

Attachment Number 1 Page 12 of 12 Item #8

<sup>\*\*\*</sup> Maximim allowable density in the respective zoning district.



# City of Greenville, North Carolina

Meeting Date: 1/15/2019 Time: 6:00 PM

#### **Title of Item:**

Ordinance initiated by the Greenville City Council to amend the Greenville Future Land Use and Character Map for the area located adjacent to the East Carolina University (ECU) Main Campus roughly between East 5th Street and Shady Lane and 130+/- feet west of Maple Street containing 0.90+/- acres from University/Institutional (UI) to Traditional Neighborhood, Medium-High Density (TNMH).

#### **Explanation:**

**Abstract:** The City Council initiatiated a request to amend the City of Greenville Future Land Use and Character Map for the area located adjacent to the East Carolina University (ECU) Main Campus roughly between East 5th Street and Shady Lane and 130+/- feet west of Maple Street containing 0.90+/- acres from University/Institutional (UI) to Traditional Neighborhood, Medium-High Density (TNMH).

### **Comprehensive Plan:**

<u>Current Land Use Character:</u> University/Institutional (UI)

Mainly comprised of ECU's Main Campus, surrounding facilities (athletic fields), and the future Millennial Campus. The core of the campus area tends to cluster buildings in a walkable pattern. At the edges of the campus are related facilities and parking areas.

#### Intent:

- Encourage better physical links between Uptown and ECU
- Support campus development as described in <u>A Campus Within Context</u>, <u>A Comprehensive Master Plan for East Carolina University</u>(2012) and in potential master plan updates by coordinating infrastructure improvements and leveraging investments to revitalize adjacent areas

Primary uses: Institutional/civic

Secondary uses: Office

Multi-family residential

# <u>Proposed Land Use Character:</u> Traditional Neighborhood, Medium-High Density

Primarily residential area featuring a mix of higher density housing types ranging from multi-family, townhomes, and small-lot single-family detached. They are typically located within a walkable distance to a neighborhood activity center. Traditional neighborhoods should have a walkable street network of small blocks, a defined center and edges, and connections to surrounding development.

#### Intent:

- Provide streetscape features such as sidewalks, street trees, and lighting
- Allow neighborhood-scale commercial or mixed use centers at key intersections within neighborhoods

Primary uses:

Multi-family residential

Single-family residential attached (townhomes) and detached (small-lot)

Secondary uses:

Institutional (neighborhood scale)

# History of <u>Horizons 2026: Greenville's Community Plan</u> and the Future Land Use and Character Map

In 2015, a Comprehensive Plan Committee (CPC) was established by City Council to update <u>Horizons: Greenville's Community Plan</u> and the Future Land Use map.

During 2015-2016, the CPC held nine meetings. The CPC was comprised of representatives from eight city boards and/or commissions along with invited representation from East Carolina University, Vidant Medical Center, Uptown Greenville, the Home Builders Association, Pitt County Committee of 100, Greenville-Pitt County Chamber of Commerce, and Mayor and City Council Member appointees.

In addition to attendance by the appointed 24 CPC members, Community Partners were also invited to all Committee meetings to review drafts and provide input throughout development of the plan. The Community Partners invited to participate included representatives from various City of Greenville departments, the Town of Winterville, Pitt County Government (Planning Department), Pitt County Schools, Greenville

Utilities Commission, and NCDOT. Presentations and summaries from the CPC meetings were posted online following each meeting at the project website.

In addition to these meetings, two open houses were held at the Convention Center, and a 2-day workshop was held at the Willis Building.

All meetings, workshops, open houses, public hearings were advertised in <u>The Daily Reflector</u>. All information related to CPC meetings was posted on the City's website.

The <u>Horizons 2026</u> update was an important opportunity to study current trends and conditions, reevaluate the community's priorities, and create a renewed vision for Greenville.

The Comprehensive Plan serves as a tool that expresses the values, aspirations, and vision of the community, along with goals, policies, and strategies to achieve that vision. It sets forth long-range planning in categories including transportation, housing, environment, and economic development, and weaves these elements through thematic topics.

<u>Horizons 2009-2010</u> is the City's previous Comprehensive Plan, and prior plans were adopted in 2004, 1997, and 1992. There are several reasons the <u>Horizons 2010</u> plan needed to be updated, including:

- Many of the action items have been accomplished;
- The population has grown and changed, resulting in new needs and demands;
- Local, regional, national, and global changes have resulted in a new social, economic, and environmental context; and
- New research and information have expanded the knowledge and thinking about community planning best practices.

During the November 16, 2015 and January 26, 2016 CPC meetings and the 2-day workshop, the draft Future Land Use and Character Map was specifically discussed.

At the 2-day workshop on November 4 and 5, 2015, the draft Future Land Use and Character Maps were presented to gather ideas, input and comments from all interested parties.

At the January 25, 2016 CPC meeting, the principles discussed related to the draft Future Land Use and Character map were:

- 1. Infill and redevelopment are priorities
- 2. Quality design
- 3. Greater intensity of development in some locations
- 4. Create well-connected places

- 5. A vibrant Uptown
- 6. Create neighborhoods, maintain established ones
- 7. Protect natural features/amenities
- 8. Sustainable development practices

#### Similarities to the past plan:

- 1. Reduce "strip commercialization" emphasize nodal development
- 2. Incorporate mixed uses
- 3. Promote inter-connectivity
- 4. Create walkable (human-scale) developments

In conclusion, the <u>Horizons 2026</u>: <u>Greenville's Community Plan</u> and the Future Land Use and Character Map are the result of a year-long process of CPC meetings, workshops, and open houses. A public meeting was held by the Planning and Zoning Commission, and a public hearing was held by City Council.

On August 8, 2016, the Comprehensive Plan Committee voted unanimously to endorse the <u>Horizons 2026: Greenville's Community Plan</u> and the Future Land Use and Character Map.

On August 16, 2016, the Planning and Zoning Commission voted unanimously to recommend approval of the <u>Horizons 2026</u>: <u>Greenville's Community Plan</u> and the Future Land Use and Character Map to the City Council.

On September 8, 2016, the City Council voted unanimously to approve of the <u>Horizons 2026: Greenville's Community Plan</u> and the Future Land Use and Character Map.

#### **Present Land Use:**

The subject area contains a total of six (6) parcels. Three (3) parcels are owned by ECU and the remaining three (3) parcels are privately-owned. Two of the ECU-owned parcels contain a university parking lot and the third parcel contains a single-family dwelling that is used for visiting faculty. The three privately-owned parcels contain two (2) single-family dwellings and one (1) vacant lot. One of the single-family dwellings and the vacant lot are under common ownership.

## **Summarized History of this Request:**

The vacant lot and one of the single-family dwellings, included in this request, are adjacent to each other and under common ownership. These same lots were involved in a rezoning request that was unanimously denied by the Planning and Zoning Commission on May 15, 2018. This request was withdrawn from consideration by City Council on August 9, 2018 at the request of the applicant. On that same date, City

Council asked staff to make an assessment and/or recommendation on the appropriateness of the adopted Future Land Use and Character Map. On

On July 17, 2018, the Planning and Zoning Commission was scheduled to consider a request from Hap Maxwell, President of TRUNA, to amendment the Future Land Use and Character Map that was identical to the current request. This request was withdrawn from consideration by the Planning and Zoning Commission at the request of the applicant.

Please the attached memo for a more detailed history.

**Fiscal Note:** No cost to the City.

**Recommendation:** The current character designations for this area on the Future Land USe and

Character Map support a sustainable development pattern. Therefore, staff

recommends denial of this request.

On September 8, 2016, <u>Horizons 2026</u>: <u>Greenville's Community Plan</u> and the Future Land Use and Character Map were lawfully adopted by City Council. The adopted plan was the result of numerous meetings, workshops, and open houses that engaged the public.

# **ATTACHMENTS:**

Map

Notes to Council

Residential Density Chart

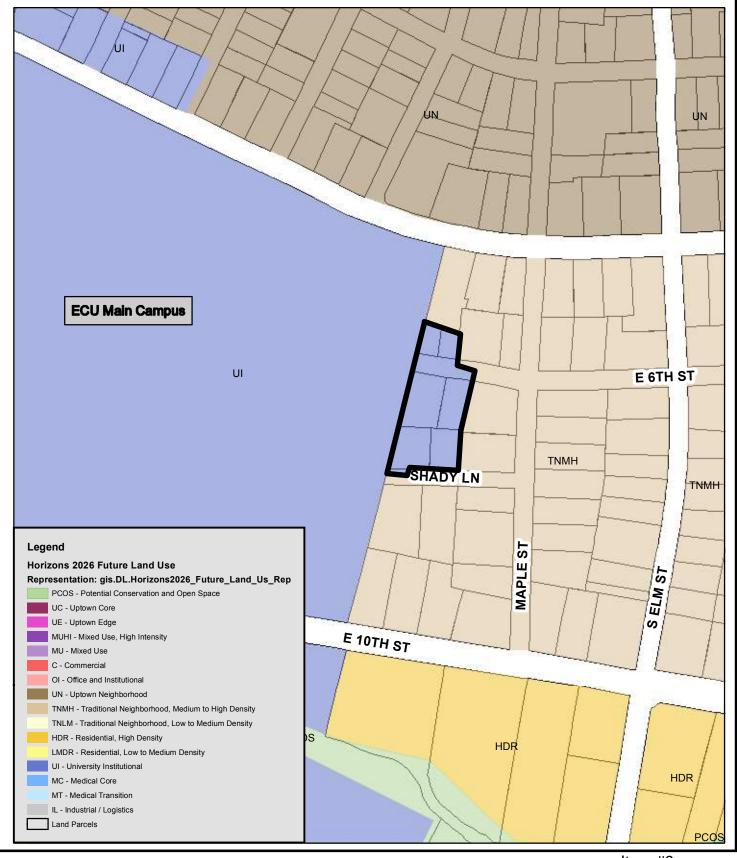
# Future Land Use and Character Map Amendment

From: UI (University/Institutional)

To: TNMH (Traditional Neighborhood, Medium - High Density)



Acres: 0.90+/December 31, 2018



Attachment Number 1 Page 1 of 1 Item #9

COMMUNITY DEVELOPMENT							
	_						

# **MEMO**

#### DEPARTMENT

TO:

Ann E. Wall, City Manager

FROM:

Thomas Barnett, Director of Community Development Department

DATE:

November 28, 2018

SUBJECT: Notes to Council - Requested Changes Future Land Use and

Character Map Amendment - TRUNA (ECU)

On August 9, 2018, City Council held a public hearing on a rezoning request from Jeff Daniels and Timothy McCarthy (Daniels/McCarthy) to rezone 0.25 acres from R9S (Residential - Single-family) to OR (Office-Residential) located on East 6th Street adjacent to the East Carolina University (ECU) Main Campus. During the public hearing, several property owners in the vicinity spoke in opposition to the request. After the hearing, Mr. Daniels requested to withdrawal the item for consideration. Council approved the request and further asked staff to make an assessment and/or recommendation on the appropriateness of the adopted Future Land Use and Character Map FLUCM and to hold a stakeholder meeting to gather input.

After several discussions with all interested parties, in staff's opinion, there does not seem to be support from either side on working out a compromise. If it is the desire of City Council, an amendment to the FLUCM could be initiated. That amendment would be considered by the Planning and Zoning Commission for a recommendation and then considered for adoption by City Council.

Below is a timeline of events:

September 8, 2016 City Council adopted Horizons 2026: Greenville's Community Plan and the FLUCM.

April 17, 2018 - Planning Staff received a request from the Daniels/McCarthy request to rezone 0.25 acres. The subject property was a vacant lot. See Map 1.

May 9, 2018 - Tom Weitnauer, Chief Planner and Chantae Gooby, Planner, met with Ann and Hap Maxwell, at their request, who owned property near the Daniels/ McCarthy request. Ms. Maxwell served on the Comprehensive Plan Committee (CPC) for the Horizons 2026: Greenville's Community Plan and the FLUCM. As a CPC member, she did not recall the FLUCM recommending the area near the Daniels/McCarthy rezoning for University/institutional (UI). The Maxwells were concerned that the adopted FLUCM

was not in harmony with the surrounding neighborhood. Another concern was if the rezoning was approved the lot could be developed into a private parking lot. See Map

May 15, 2018 – The Planning and Zoning Commission considered the Daniels/McCarthy request. Some of the property owners who spoke in opposition were: Ann and Hap Maxell, Inez Fridley, John Whacker, and Michael Barnum. The Commission recommended denial (unanimously).

May 21, 2018 - Tom Weitnauer and Chantae Gooby, Planner, met with Ann and Hap Maxwell and Inez Fridley to discuss the Daniels/McCarthy request relative to the adopted FLUCM. See Map 2. Ms. Maxwell and Ms. Fridley were both members of the CPC and were concerned that the adopted version of the FLUCM was a mistake. Specifically, the area near the Daniels/McCarthy request should have been designated as "residential" instead of University/Institutional.

<u>June 14, 2018</u> - City Council approved Mr. Daniels' request to continue the item to the August 8, 2018 City Council meeting. No public hearing was held. Ann Maxwell, Hap Maxwell and Inez Fridley spoke during the public comment period relative to the rezoning request.

June 29, 2018 – Planning Staff received a request from Hap Maxwell, President of TRUNA, to amend the FLUCM in the vicinity of the Daniels/McCarthy request from UI to "residential". The request consisted of six (6) parcels. The property owners were: Jeff Daniels and Timothy McCarthy (two parcels), State of NC (3 parcels) and Hatteras Properties III, LLC (Walter R. Perkins, Jr.) (1 parcel). See Map 3.

<u>July 16, 2018</u> - Emanuel McGirt, City Attorney and Ken Graves, Assistant City Manager met with Ann and Hap Maxwell to discuss the Daniels/McCarthy request and the TRUNA request.

<u>July 17, 2018</u> – The Planning and Zoning Commission approved a request from Hap Maxwell, President of TRUNA, to withdraw the request to amend the FLUCM.

<u>August 7, 2018</u> - Thomas Barnett, Community Development Department Director, Tom Weitnauer and Chantae Gooby met with Ann and Hap Maxwell to discuss the Daniels/McCarthy request and the adopted FLUCM.

August 9, 2018 - City Council held a public hearing on the Daniels/McCarthy request. During the public hearing, several property owners in the vicinity spoke in opposition to the request. After the hearing, Mr. Daniels requested to withdrawal the item for consideration. Council approved the request and further asked staff to make an assessment and/or recommendation on the appropriateness of the adopted FLUCM and to hold a stakeholder meeting to gather input.

September 12, 2018 - Thomas Barnett and Chantae Gooby held a stakeholder meeting with several property owners and Jeff Daniels to gather input. Along with Mr. Daniels, additional property owners that attended the meeting were: Ann and Hap Maxwell, William Hanlon, Marti Priddy, Michael Barnum, John and Lisa Weathington, and Lori and John Whacker. While several options were discussed, there was no clear consensus on a potential solution. Mr. Daniels expressed his willingness to work with

Attachment Number 2 Page 2 of 6 Item #9

the neighborhood, but opposed amending the FLUCM.

October 4, 2018 - Tom Barnett and Chantae Gooby met with ECU representatives: James Hopf, Chief of Staff, Sara Thorndike, Vice Chancellor for Administration and Finance, and Bill Bagnell, Associate Vice Chancellor for Campus Operations. The representatives were in support of the adopted FLUCM. ECU expressed concern that the TRUNA request to amend the adopted FLUCM did not include or have the support of any property owners whose properties were included in the request. While there were no immediate plans for the university's properties, amending the FLUCM to a residential designation could negatively impact any future plans or actions by ECU. Currently, the three parcels owned by the State of NC are used as a parking lot and one (1) single-family residence for traveling faculty.

October 9, 2018 - Tom Barnett and Chantae Gooby met with Michael Barnum as a follow-up to the September 12, 2018 meeting. Mr. Barnum stated that he was representing himself and asked if staff would coordinate a meeting with ECU representatives.

November 6, 2018 - Tom Barnett and Chantae Gooby held a meeting with Mr. Barnum and Mr. Bagnell to discuss potentially amending the FLUCM. Mr. Bagnell reiterated ECU's desire to maintain the adopted FLUCM. While there were no immediate plans for the area, amending the FLUCM could negatively impact any future plans or actions by ECU. The current focus of ECU is the Reade Street and Millennial Campus areas. Mr. Barnum stated that the neighborhood does not support the adopted FLUCM and would like for the area to be recommended as residential.

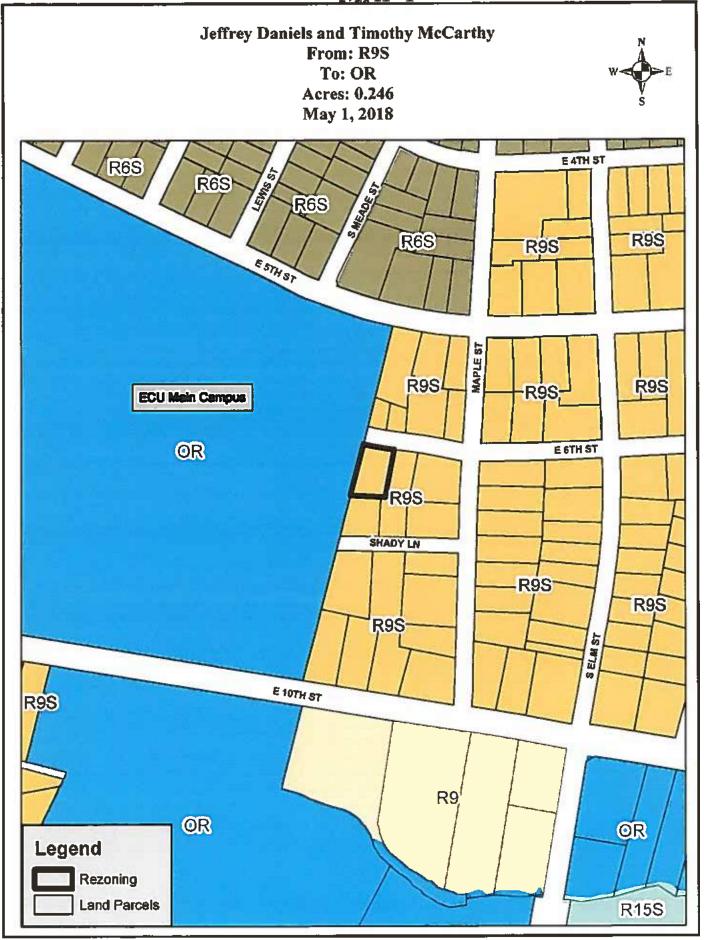
<u>November 19, 2018</u> - Bill Bagnell sent an email to staff that he had consulted with ECU leadership again and the university supports the adopted FLUCM.

Attch: Maps 1-3

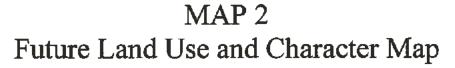
cc: Ken Graves, Assistant City Manager

3

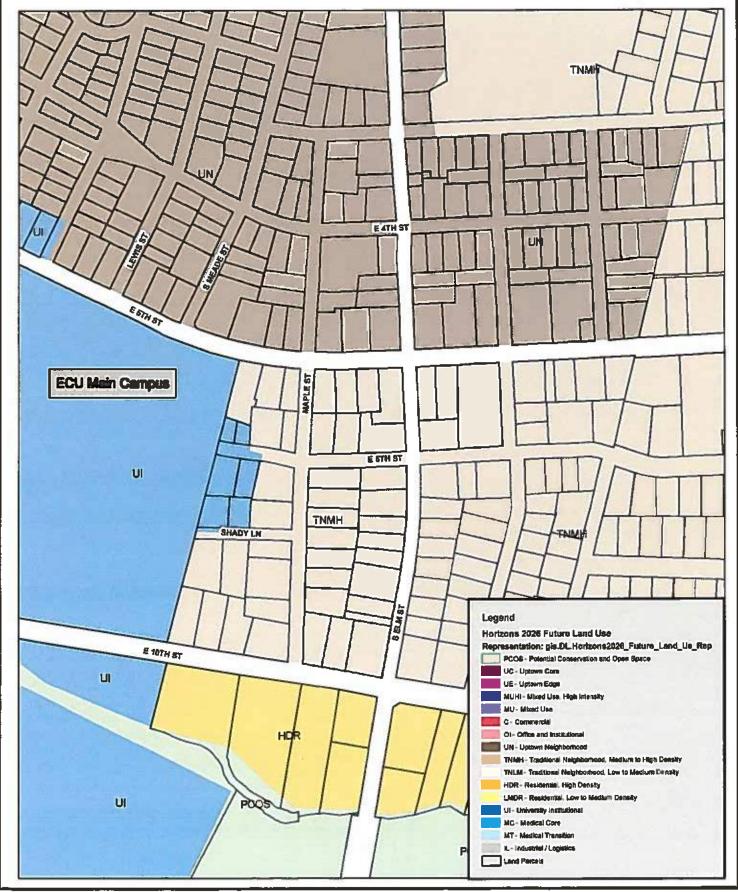
MAP 1



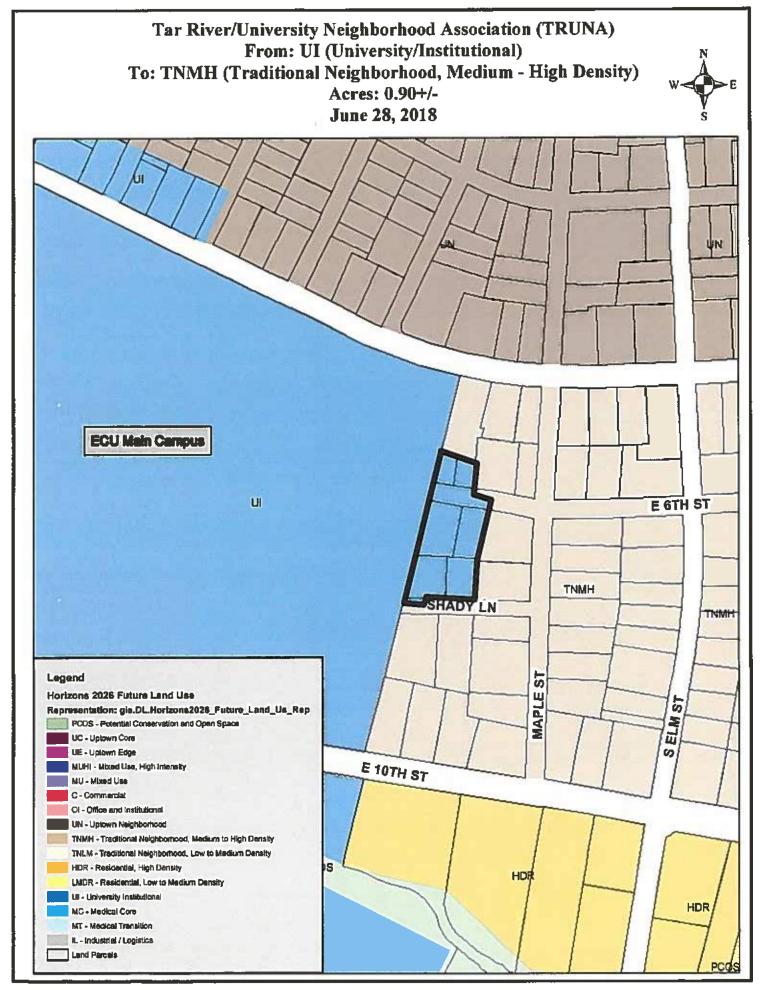
Attachment Number 2 Page 4 of 6 Item #9







Attachment Number 2 Page 5 of 6 Item #9



RESIDENTIAL DENSITY CHART					
Density Level	Future Land Use and Character Type	Applicable Zoning District(s)	Units per Acre***		
High	Uptown Edge (UE)	CDF and CD*	CDF: 17 units per acre		
	Mixed Use, High Intensity (MUHI)	OR	17 units per acre		
		R6	17 units per acre		
	Residential, High Density	R6	17 units per acre		
	(HDR)	R6MH	17 units per acre		
	Medical-Transition (MT)	MR	17 units per acre		
	Mixed Use (MU)	OR	17 units per acre		
		R6	17 units per acre		
		R6A	9 units per acre		
High to Medium	Uptown Neighborhood (UN)	R6S	7 units per acre		
	Traditional Neighborhood, Medium-High Density (TNMH)	R6	17 units per acre		
		R6A	9 units per acre		
		R6S	7 units per acre		
	Traditional Neighborhood, Low- Medium Density (TNLM)	R9	6 units per acre		
		R9S	5 units per acre		
		R15S	3 units per acre		
Medium to Low	Residential, Low-Medium Density (LMHR)	R9S	5 units per acre		
		R15S	3 units per acre		
		RA20	4 units per acre		
		MRS	4 units per acre		

<sup>\*</sup> The residential density of the CD zoning district is based on the size of the mechanically conditioned floor area. See Section 9-4-153 in the City Code for development standards.

Attachment Number 3 Page 1 of 1 Item #9

<sup>\*\*\*</sup> Maximim allowable density in the respective zoning district.