Agenda



Planning and Zoning Commission

July 16, 2019 6:00 PM City Hall Council Chambers, 200 W. Fifth Street

Assistive listening devices are available upon request for meetings held in the Council Chambers. If an interpreter is needed for deaf or hearing impaired citizens, please call 252-329-4422 (voice) or 252-329-4060 (TDD) no later than two business days prior to the meeting.

- I. Call Meeting To Order
- II. Invocation Hap Maxwell
- III. Roll Call
- IV. Approval of Minutes
 - 1. May 21 2019
- V. Old Business

Rezonings

2. Ordinance requested by Ann C. Davis and James K. Cox to rezone 40.0635 acres located near the intersection of Mills Road and Hudson's Crossroad Road from RA (Rural Agricultural – Pitt County's Jurisdiction) to R9S (Residential-Single-family).

VI. New Business

Rezonings

- 3. Ordinance requested by Carl W. Blackwood to rezone to rezone 198.8 acres located near the intersection of Mills Road and Hudson's Crossroads Road from RA (Rural Agricultural Pitt County's Jurisdiction) to R9S (Residential-Single-family).
- 4. Ordinance requested by Collice and Ann Moore, LLC to rezone 1.4268 acres located at the southwestern corner of the intersection of Stantonsburg Road and Moye Boulevard from MS (Medical-Support) to MCG (Medical-General Commercial)

- 5. Ordinance requested by BMS Builders, LLC to rezone 7.42 acres located near the intersection of Mills Road and Hudson's Crossroad Road from RA (Rural Agricultural Pitt County's Jurisdiction) to R9S (Residential-Single-family).
- 6. Ordinance requested by Gregory Buck Welch Legacy, LLC to rezone a total of 65.9676 acres located near the intersection of NC Highway 33 West and Roosevelt Spain Road from RR (Rural Residential Pitt County's Jurisdiction) to R6MH (Residential-Mobile Home).

Preliminary Plats

7. Request received for a preliminary subdivision plat from Buddy Lyons – LeoTerra Development, Incorporated. The subject property is within close proximity to your property. The proposed preliminary subdivision plat entitled, "Carter Ridge", is located along the western right-of-way of B's Barbeque Road and between West 5th Street and MacGregor Downs Road and is further identified as being tax parcel number 10084. The proposed plat consists of 324 lots totaling 127.58+/- acres.

VII. Adjournment

DRAFT OF MINUTES PROPOSED FOR ADOPTION BY THE GREENVILLE PLANNING AND ZONING COMMISSION

May 21, 2019

The Greenville Planning and Zoning Commission met on the above date at 6:00 pm in Council Chambers of City Hall.

```
Mr. Michael Overton – Chair-*

Mr. Doug Schrade – X
Mr. Les Robinson – *
Mr. Kevin Faison - *
Mr. Ken Wilson - X
Mr. Max Ray Joyner III - *

Mr. Michael Overton – Chair-*
Ms. Chris Darden – *
Mr. John Collins - *
Mr. Hap Maxwell - *
Mr. Terry King - *
Mr. Chris West - *
```

The members present are denoted by an * and the members absent are denoted by an X.

PLANNING STAFF: Chantae Gooby, Chief Planner; Camillia Smith, Secretary

OTHERS PRESENT: Emanuel McGirt, City Attorney; Tom Barnett, Community Development, Director; Rick DiCesare, City Engineer; Scott Godefroy, City Engineer; Kelvin Thomas, Communication Technician.

<u>MINUTES:</u> Motion made by Mr. Robinson, seconded by Mr. Collins, to accept the March 19, 2019 minutes. Motion passed unanimously.

AGENDA: The applicant of agenda Item 5 has asked for a continuous until the June commission meeting.

Ms. Gooby also informed the board that she will do one presentation for agenda items 3 and 6 now item 5 due to them being adjacent properties.

Motion made by Mr. Joyner to amend the agenda, seconded by Mr. Robinson. Motion passed unanimously.

OLD BUSINESS

Rezoning

2. Ordinance requested by Ocean Reef Investment, LCC to rezone 4.061 acres located at the southeastern corner of the intersection of MacGregor Downs Road and B's BBQ Road from MO (Medical-Office) to CG (General Commercial).

Attachment Number 1 Page 1 of 8 Item #1

Ms. Gooby described the property located in the western portion of the city, just a little over 4 acres the property is mostly residential and multifamily. Not located in the flood plain however it is within the Harris Mill Run Schoolhouse Watershed so a 10 year storm detention is required. A small portion of the property is in damage protection ordinance. This rezoning would not see an increase in traffic. The property is zoned Medical Office and the request is for General Commercial which is similar to the surrounding zoning. The request is in accomplice with the Future Land Use Plan and Staff recommends approval

Mr. Overton opened the public hearing

Dawn Polittee spoke in favor, representing the applicant Ocean Reef, stating that she would answer any questions.

No one spoke in opposition

Motion made by Mr. Faison, seconded by Ms. Darden to recommend to approval for the proposed amendment to advise that it is consistent with the Comprehensive Plan and to adopt the staff report which addresses plan consistency and other matters. Motion passed unanimously.

NEW BUSINESS

Rezoning

3. Ordinance requested by Home Builders and Supply Company to rezone 0.28 acres located south of the intersection of Line Avenue and Wilson Street from R6 (Residential) to CH (Heavy Commercial).

Ms. Gooby delineated the property located in the Harris Mill Schoolhouse Watershed. This 0.28 acres represents the last piece of property not zoned Commercial as the surrounding parcels are. Owned by Home Builders the property is zoned R6 (Residential) and the request is for CH (Heavy Commercial. The request is in accomplice with the Future Land Use Character map and staff recommends approval.

Mr. Overton opened the public hearing

Mr. Darson Sowers spoke in favor, representing the applicant. Mr. Sowers stated that he has worked with City Council and has their support. He continued that the monument that was on the property was granted an easement for the city.

No one spoke in opposition.

Motion made by Mr. Joyner, seconded by Mr. King to recommend to approval for the proposed amendment to advise that it is consistent with the Comprehensive Plan and to adopt the staff report which addresses plan consistency and other matters. Motion passed unanimously.

Attachment Number 1 Page 2 of 8 Item #1

4. Ordinance requested by Carolina Eastern Homes LLC to rezone 85.1325 acres located east of Corey Road and adjacent to Blackwood Ridge Subdivision from RR (Rural Residential – Pitt County's Jurisdiction) to R9S (Residential-Single-family).

Ms. Gooby explained staff was providing one presentation for both the Carolina Eastern Homes, LLC and RDP Management Consulting, LLC rezoning requests since the properties are located in close proximity to each other. However, there will be two separate public hearings for each request. She delineated the properties. These properties are currently in Pitt County's Jurisdiction. The City has also received annexation petitions for these properties to be annexed into the City. Since rezonings have to be considered by the Planning and Zoning Commission prior to City Council and annexations are only considered by City Council, these rezoning requests will be forwarded to City Council where Council will take action on the annexation requests first. If the annexation petitions are approved, then Council will take action on the rezoning request. If the annexation petitions are denied, there will be no action taken on the rezoning requests. Greenville Utilities Commission is in the process of constructing a pump station on Mills Road to provide sewer to this area. The developers of the subject properties would like to develop the properties with sewer, which necessitates annexing into the City. The Carolina Eastern Homes, LLC request could generate a net increase of 774 trips per day and the RDP Management Consulting, LLC request could generate a net increase of 230 trips per day. These properties were not included in the City's Watershed Master Plan. These properties could drain to the Clayroot or Cow Swamp. Stormwater regulations would require 10-year detention with nitrogen and phosphorous reduction. Existing flood studies end to the east of these properties, therefore, prior to submission of development plans a flood study will be required along with wetland delineation. The flood study will be submitted to North Carolina Emergency Management for approval. Subdivision, which is located to the west on Ivy Road, was developed in similar fashion. It has the same zoning as being requested tonight. Both of the properties are currently zoned RA under Pitt County's Jurisdiction. Under the current zoning, the Carolina Eastern Homes, LLC request could accommodate 75-80 single-family lots and 160-165 single-family lots under the requested zoning. Under the current zoning, the RDP Management Consulting, LLC request could accommodate 20-22 single-family lots and 40-44 single-family lots under the requested zoning. The City's Future Land Use and Character Map recommends traditional neighborhood, lowmedium density (TNLM) in this area. The map covers this area since the map projects future growth outside of the city's current jurisdiction. The requested R9S is in the traditional neighborhood, low-medium density (TNLM) character. In staff's opinion, the request is in compliance with the Horizons 2026: Greenville's Community Plan and the Future Land Use and Character Map. Staff recommends approval.

Mr. Overton opened the public hearing.

Mr. Linwood Stroud, Stroud Engineering, spoke in favor, representing the applicant. This development is because of the availability of sanitary sewer. GUC is planning to construct a new pump station that will serve this property.

Ms. Elizabeth Marsal, spoke in opposition. This board is attempting to rezone property that isn't in the City's Jurisdiction. She doesn't thinks it was a fair depiction given of the area showing the

Attachment Number 1 Page 3 of 8 Item #1

homes on one (1) or more acres of land. If you have ever drive down Mills Road, you know that it takes a while to get from point A to point B and to put that many house out there would add to the traffic in the area. With most of the major employers on the opposite side of town, this put strain to the outer roads, as well as, increase cost to the city to maintain the inner streets and the increase of potential accidents.

Ms. Wendy Fisher, spoke in opposition. She moved from California and wanted to live in place that was rural away from the rat race, she expressed how she and her husband search for over 10 years for somewhere that was away from crime and traffic. This rezoning may be single family homes but who is to say that they won't change their minds after it is approved and put apartments or Section 8 housing.

Mr. Jim Marsal, spoke in opposition, lives on Manor Court. This request is not in compliance with the area. He is concerned about the impacts on school and life safety. If you put that many house in the area, it would put additionally strain on Eastern Pines Fire Department, Chicod School, Hope Middle School and DH Conley High School. The roads that are already congested. Response times may not be met. He is concerned about the property values being affected by an increase in development.

Mr. Simonetti, spoke in opposition. He referenced a letter that he sent to the Commission. He is concerned that his pond, which runs along the southern border of the RDP Management Consulting rezoning will be flooded due to the development.

Mr. Ken Malpass & Associates, representative of the RDP Management Consulting, LLC rezoning, explained that the northern edge of the RDP Management Consulting rezoning is the lowest point. Mr. Simonetti's pond is on the higher side of the property along Mills Road. There should be no run off headed towards him. The property drains from north to south and Cow Swap runs along the northern property line. We can only put 40+/- lots. A flood study hasn't been done yet but and only about 50% of this property developable.

Mr. Linwood Stroud, Stroud Engineering, representative of the applicant. He would like to address the four houses per acre. By the time we allow for streets and other physical restraints there is no way that we can get 4 houses per acre in R9S zoning. Our preliminary sketches say about 2.7 lots per acre. I understand the concern in traffic and we have to allow for the increase in traffic. You develop first then you bring the infrastructure to accommodate.

Dale Brit, applicant, my company doesn't actually do the building but rather the developing. The building company is Caviness and Cates. The typical home is 2000 sq. ft. with two car garages.

Mr. Jared Randel, spoke in opposition, lives in Manor Court. His house is located where Mr. Malpass said the run off will occur from this subdivision. There is currently a creek a little wider than Mr. Simonetti's. When it rains, it floods from the run off from Cow Head Swamp. Everything ends up there like a log jam when it rains. Therefore, adding this development would definitely impact the neighborhood to the west, Manor Court.

Attachment Number 1 Page 4 of 8 Item #1

Mr. Rob Peaden, spoke in opposition, stating the flood plain on the maps do not reflect the amount of flooding that is in this area. This is the beginning of Chicod Creek that leads out into the Tar River. This is swamp land and it would difficult to walk through especially when it rains and the water is crossing Hudson's Crossroad. If the city is going to adopt this land, are they going to come out and keep Chicod Creek clean so the water can flow to the Tar River?

Ms. Janet Bass, spoke in opposition, is a public school employee and is concerned about the impact on schools. She explained that she knows the schools can't handle any more students. She understands the need for development and growth but wish it can be done the right way not the rich way.

Randy Carter, spoke in opposition, lives on Manor Court. Those on Manor Court have a problem with flooding when it rains because our properties were not drained properly. He would to request for a copy of the plan and have it on record.

Ms. Gooby replied that no plans have been submitted but any and all applications and request are public record and can a requested by calling the Planning Division. All agenda materials are available for public viewing on the city's website.

Mr. Dooget Mills, spoke in opposition, stating he farmed the land that is in question and it floods especially during hurricane season. He built his homes away from everything because he never enjoyed living "people on top of people" further explaining that he has 34 homes on 34 acres. He is opposed to having this development that puts 4 houses on an acre of land.

Mr. Collins Wiggs spoke in opposition. He is a lifelong resident of Mills Road. When used to attend DH Conley it should only take him a minute to get to school but with traffic it takes him 30 minutes. He attended 10 years ago.

Ms. Karen Nollkamper, spoke in opposition, she lives on 22 acres near Mr. Simonetti. The pond floods when it rains especially during hurricane season to the point that she is unable to get out of her driveway. I know other people would like to live out there but four house to an acre is unacceptable.

Mr. Brian Carawan, spoke in opposition, he owns property on Page and Mills Road. He has been in contact with the County and would like to know how this zoning fits in with what the surrounding county zoning.

Mr. Stroud, spoke in rebuttal in favor, the proposal is in accomplice with the City's Future Land Use and Character Map. To compare county and city zoning, county zoning was adopted because sewer wasn't available. This development is because of the availability of sanitary sewer and the amount of houses are based on the availability of jobs. You will also have an increase in traffic because of urban sprawl.

Mr. Wes Styles, spoke in rebuttal in opposition, saying that the drainage near his home on Mills Road flows south to north and it floods when it rains. I believe this is profit driven and they want the city to peddle this project so they can get more houses on smaller lots. I am an experienced fire

Attachment Number 1 Page 5 of 8 Item #1

lieutenant and I could tell you I wouldn't want to be responsible for providing fire services to an area like what is being proposed. The roads don't have any shoulders and nowhere for cars to yield to emergency personnel. The schools that are 8-10 minutes away like Hope Middle School or 10-15 minutes like Chicod School and Wintergreen Primary and Intermediate Schools are overcrowded. There are no plans to build anymore, my drive to Wintergreen School with no traffic is 4 minutes and with traffic it is a 20-25 minute drive.

Chairman Overton closed the public hearing.

Mr. Maxwell stated that he had concerned about the water and the traffic on these roads. These are rural roads with no shoulder and it seem to me that Greenville may eventually stretch this far but for right now it doesn't seem to be a good fit.

Motion made by Mr. Maxwell, seconded by Mr. Collins to recommend denial of the proposed amendment, to advise that, although it is consistent with the Comprehensive Plan, there is a more appropriate zoning classification, and to adopt the staff report which addresses plan consistency and other matters. Voting in favor: Maxwell, Collins, Robinson, Darden and Faison. Voting in opposition: Joyner, King, and West. Motion passed.

5. Ordinance requested by RDP Management Consulting, LLC to rezone 50.1649 acres located near the intersection of Mills Road and Hudson's Crossroad from RA (Rural Agricultural – Pitt County's Jurisdiction) to R9S (Residential-Single-family).

Ms. Gooby explained staff was providing one presentation for both the Carolina Eastern Homes, LLC and RDP Management Consulting, LLC rezoning requests since the properties are located in close proximity to each other. However, there will be two separate public hearings for each request. She delineated the properties. These properties are currently in Pitt County's Jurisdiction. The City has also received annexation petitions for these properties to be annexed into the City. Since rezonings have to be considered by the Planning and Zoning Commission prior to City Council and annexations are only considered by City Council, these rezoning requests will be forwarded to City Council where Council will take action on the annexation requests first. If the annexation petitions are approved, then Council will take action on the rezoning request. If the annexation petitions are denied, there will be no action taken on the rezoning requests. Greenville Utilities Commission is in the process of constructing a pump station on Mills Road to provide sewer to this area. The developers of the subject properties would like to develop the properties with sewer, which necessitates annexing into the City. The Carolina Eastern Homes, LLC request could generate a net increase of 774 trips per day and the RDP Management Consulting, LLC request could generate a net increase of 230 trips per day. These properties were not included in the City's Watershed Master Plan. These properties could drain to the Clayroot or Cow Swamp. Stormwater regulations would require 10-year detention with nitrogen and phosphorous reduction. Existing flood studies end to the east of these properties, therefore, prior to submission of development plans a flood study will be required along with wetland delineation. The flood study will be submitted to North Carolina Emergency Management for approval. Sagewood Subdivision, which is located to the west on Ivy Road, was developed in similar fashion. It has the same zoning as being requested tonight. Both of the properties are currently zoned RA under Pitt County's

Attachment Number 1 Page 6 of 8 Item #1

Jurisdiction. Under the current zoning, the Carolina Eastern Homes, LLC request could accommodate 75-80 single-family lots and 160-165 single-family lots under the requested zoning. Under the current zoning, the RDP Management Consulting, LLC request could accommodate 20-22 single-family lots and 40-44 single-family lots under the requested zoning. The City's Future Land Use and Character Map recommends traditional neighborhood, low-medium density (TNLM) in this area. The map covers this area since the map projects future growth outside of the city's current jurisdiction. The requested R9S is in the traditional neighborhood, low-medium density (TNLM) character. In staff's opinion, the request is in compliance with the Horizons 2026: Greenville's Community Plan and the Future Land Use and Character Map. Staff recommends approval.

Mr. Overton opened the public hearing.

Mr. Ken Malpass, Malpass & Associates, spoke in favor, representing the applicant. The pump station was put in for development. We are essentially taking advantage of the infrastructure that is in place and done based on Chicod School. The city and county had a bond program to come together, no one is asking for anything more. The roads are at 20 % capacity.

Mr. Rob Peaden, spoke in opposition, explaining that the original request for the pump station didn't include Ivy Road and when the request was made by other residents to be on sewer it was denied because it was for Chicod School only.

Ms. Jim Marsal, spoke in opposition, these rezoning requests are putting the cart before the horse. This will add to traffic and put a strain on the schools.

Mr. Ken Malpass, Malpass & Associates spoke in rebuttal in favor. Mills Road is under capacity for traffic. It has a 4,000 average daily trip count which is 25% of the capacity. Chicod School is not at capacity.

Mr. Faison asked Mr. Malpass, as an engineer, the roads are at 25% capacity, electricity, water and sewer are all able to support this development.

Mr. Malpass replied that the pump station was installed to support development and the schools. To not want to take advantage of the infrastructure is just surprising to me.

Mr. Eric Erikson, Director of Facility Services for Pitt County Schools, spoke in rebuttal in opposition that DH Conley High School and Hope Middle School are over capacity. The only reason Chicod School isn't over capacity is because of the recent additions made.

Mr. Overton closed the public hearing.

Motion made by Mr. Maxwell, seconded by Mr. Collins to recommend denial of the proposed amendment, to advise that, although it is consistent with the Comprehensive Plan, there is a more appropriate zoning classification, and to adopt the staff report which addresses plan consistency and other matters. Voting in favor: Maxwell, Collins, Robinson, Darden and Faison. Voting in opposition: Joyner, King, and West. Motion passed.

Attachment Number 1 Page 7 of 8 Item #1

Preliminary Plats

6. Request received for a preliminary subdivision plat from Robert D. Parrot and Carl Blackwood, et al. The proposed preliminary subdivision plat entitled, "Blackwood Ridge Subdivision, Phase 3", is located adjacent to Blackwood Ridge Subdivision, Phase 2, between Corey Road and County Home Road and is further identified as being tax parcel numbers 84273 and 84930. The proposed plat consists of seven (7) lots totaling 5.9162 acres.

Ms. Gooby delineated the seven (7) totaling 5.9162 located in the southern section of the city, between Corey Road and County Home Road. The lots cumulate in a cul-de-sac. Zoned R9S for single family, the plat is in accomplice with Future Land Use Character Map and has been reviewed by the city's Subdivision Committee.

Mr. Overton opened the public hearing.

Mr. Ken Malpass, Malpass & Associates, spoke in favor, representing the applicant. Mr. Malpass stated that he was here to answer any questions.

No one spoke in opposition

Motion made by Mr. West, seconded by Ms. Darden to recommend approval of the preliminary plat as presented. Motion passed unanimously.

Meeting adjourned at 7:51 pm.

Submitted respectfully,

Chantae Gooby Chief Planner

Attachment Number 1 Page 8 of 8 Item #1



City of Greenville, North Carolina

Meeting Date: 7/16/2019 Time: 6:00 PM

Title of Item:

Ordinance requested by Ann C. Davis and James K. Cox to rezone 40.0635 acres located near the intersection of Mills Road and Hudson's Crossroad Road from RA (Rural Agricultural – Pitt County's Jurisdiction) to R9S (Residential-Single-family).

Explanation:

Abstract: The City has received a request by Ann C. Davis and James K. Cox to rezone 40.0635 acres located near the intersection of Mills Road and Hudson's Crossroad Road from RA (Rural Agricultural – Pitt County's Jurisdiction) to R9S (Residential-Single-family).

This item was continued from the May 21, 2019 Planning and Zoning Commission meeting.

*Since this property is located in Pitt County's Jurisdiction, an annexation petition has been submitted and will be considered by City Council at the same meeting as this rezoning request.

Required Notices:

Planning and Zoning meeting notice (property owner and adjoining property owner letter) mailed on July 1, 2019.

On-site sign(s) posted on July 1, 2019.

City Council public hearing notice (property owner and adjoining property owner letter) mailed - N/A at this time.

Public hearing legal advertisement published - N/A at this time.

Comprehensive Plan:

The Future Land Use and Character Map recommends traditional neighborhood, low-medium density (TNLM) at the intersection of Mills Road and Hudson's Crossroads Road.

Traditional Neighborhood, Low-Medium Density

Residential area with a mix of housing types on small lots with a single-family neighborhood appearance. Traditional neighborhoods should have a walkable street network of small blocks, a defined center and edges, and connections to surrounding development.

Intent:

- Provide streetscape features such as sidewalks, street trees, and lighting
- Introduce neighborhood-scale commercial centers at key intersections

Primary uses:
Single-family residential
Two-family residential
Attached residential (townhomes)

Secondary uses:
Multi-family residential
Small-scale Institutional/Civic (churches and school)

Thoroughfare/Traffic Report Summary (PWD - Engineering Division):

Based on possible uses permitted by the requested rezoning, the proposed rezoning classification could generate 1,630 trips to and from the site on Mills Road, which is a net increase of 1,090 additional trips per day.

During the review process, measures to mitigate the traffic will be determined.

History/Background:

The property is located in Pitt County's Jurisdiction.

Present Land Use:

Farmland

Water/Sewer:

A public sanitary sewer extension project to serve this property has been budgeted and an engineer is under contract for its design. Water is available from Eastern Pines Water Corporation.

Historic Sites:

There are no known effects on historic sites.

Environmental Conditions/Constraints:

The subject property was not included in the Watershed Master Plan study area. The property could drain to either: Clayroot Swamp – a tributary of Swift Creek (Neuse River Basin) or, Cow Swamp – a tributary of Chicod Creek (Tar River Basin.

If stormwater rules apply, it would require 10-year detention and nitrogen and phosphorous reduction.

The property is impacted by drainage laterals, blue line streams, riparian buffers, and possible wetlands. The existing flood study ends east of the property. Prior to submitting development plans the flood study must to be extended by developer to determine the base flood elevations. That study would be submitted to North Carolina Emergency Management for approval and addition to the Flood insurance maps. Wetland delineation is required prior to development.

Surrounding Land Uses and Zoning:

North: RA- Farmland and RR- Three (3) single-family residences South: RA - Farmland (under common ownership of the applicant)

East: RA - City-owned (Greenville Utilities Commission)

West: RA - Farmland (under common ownership of the applicant)

Anticipated Density:

Under the current zoning, the site could yield 45-50 single-family lots.

Under the proposed zoning, the site could yield 160-165 single-family lots.

The anticipated build-out for is 3-5 years.

Fiscal Note: No cost to the City.

Recommendation: In staff's opinion, the request is <u>in compliance</u> with <u>Horizons 2026: Greenville's</u> Community Plan and the Future Land Use and Character Plan Map. Therefore, staff recommends approval.

> "In compliance with the comprehensive plan" should be construed as meaning the requested zoning is (i) either specifically recommended in the text of the Horizons Plan (or addendum to the plan) or is predominantly or completely surrounded by the same or compatible and desirable zoning and (ii) promotes the desired urban form. The requested district is considered desirable and in the public interest, and staff recommends approval of the requested rezoning.

> If the Planning and Zoning Commission determines to recommend approval of the request, in order to comply with statutory requirements, it is recommended that the motion be as follows:

"Motion to recommend approval of the proposed rezoning, to advise that it is consistent with the comprehensive plan and other applicable plans, and to adopt the staff report which addresses plan consistency and other matters."

If the Planning and Zoning Commission determines to recommend denial of the request, in order to comply with statutory requirements, it is recommended that the motion be as follows:

"Motion to recommend denial of the proposed rezoning, to advise that, although the proposed amendment is consistent with the comprehensive plan, there is a more appropriate zoning classification, and to adopt the staff report which addresses plan consistency."

Note: In addition to the other criteria, the Planning and Zoning Commission and City Council shall consider the entire range of permitted and special uses for the existing and proposed zoning districts as listed under Title 9, Chapter 4, Article D of the Greenville City Code.

ATTACHMENTS:

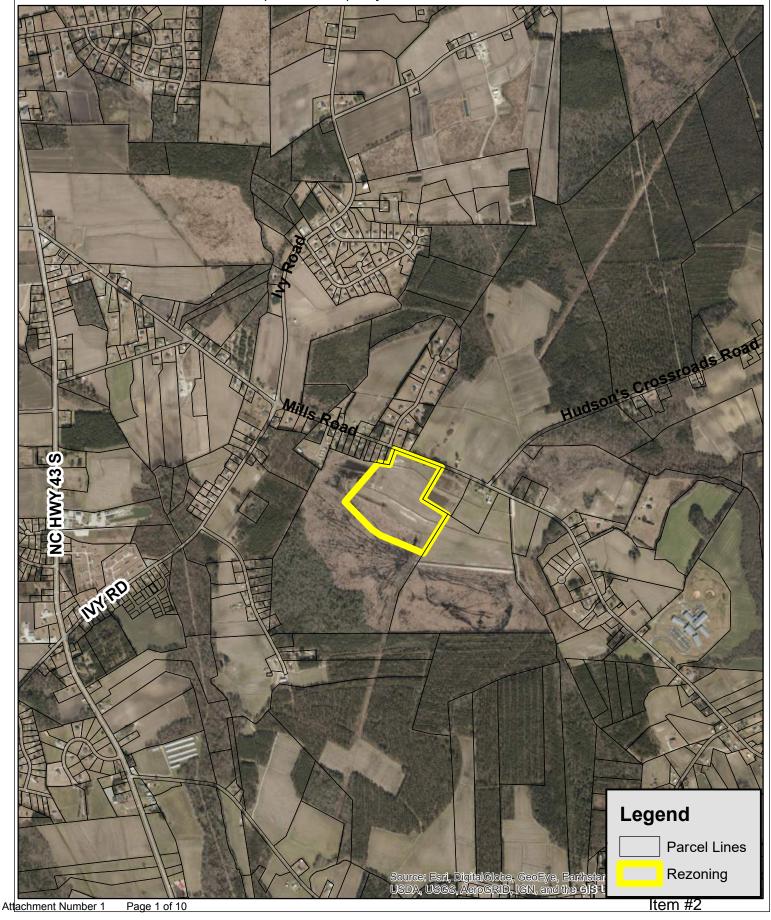
Attachments

REVISED

Ann C. Davis and James K. Cox

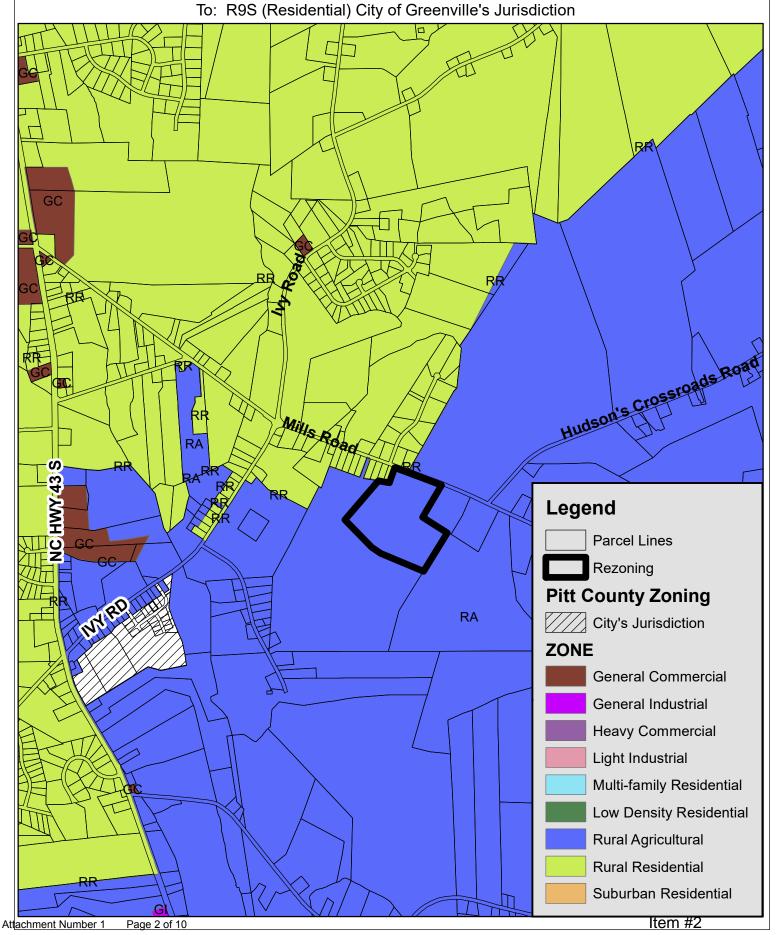
Acres: 40.0635

From: RA (Rural Agricultural) Pitt County's Jurisdiction To: R9S (Residential) City of Greenville's Jurisdiction



REVISED Ann C. Davis and James K. Cox

Acres: 40.0635 From: RA (Rural Agricultural) Pitt County's Jurisdiction



REZONING THOROUGHFARE/TRAFFIC VOLUME REPORT

Case No: 19-05 Applicant: Ann C. Davis and J ames K. Cox

Property Information

Current Zoning:

RA (Rural-Agricultural) Pitt County Jurisdiction

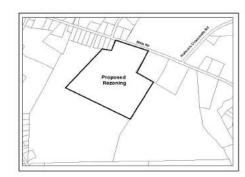
Proposed Zoning: R9S (Residential-Single-Family)

Current Acreage: 40.0635 (REVISED)

Location: Mills Rd, east of Ivy Rd

Points of Access: Mills Rd

Ņ



Location Map

Transportation Background Information

1.) Mills Rd-State maintained

<u>Existing Street Section</u> <u>Ultimate Thoroughfare Street Section</u>

Description/cross section2 lanes - paved shoulderno changeRight of way width (ft)60no changeSpeed Limit (mph)55no change

Current A DT: 4,880 (*)

Design A DT: 16,400 vehicles/day (**) 16,400 vehicles/day (**)

Controlled Access No

Thoroughfare Plan Status: Minor Thoroughfare

Other Information: There are no sidewalks along Mills Rd that service this property.

Notes: (*) 2016 NCDOT count adjusted for a 2% annual growth rate

(**) Traffic volume based an operating Level of Service D for existing geometric conditions

ADT - Average Daily Traffic volume

Transportation Improvement Program Status:

Rezoning Case #19-05 - Ann C. Davis and James K. Cox

Trips generated by proposed use/change

Current Zoning: 540 -vehicle trips/day (*) Proposed Zoning: 1,630 -vehicle trips/day (*)

E stimated Net Change: increase of 1090 vehicle trips/day (assumes full-build out)

(* - These volumes are estimated and based on an average of the possible uses permitted by the current and proposed zoning.)

Impact on Existing Roads

The overall estimated trips presented above are distributed based on current traffic patterns. The estimated ADTs on Mills Rd are as follows:

1.) Mills Rd, East of Site (30%): No build_ADT of 4,880

Estimated A DT with Proposed Zoning (full build) 5,369 Estimated A DT with Current Zoning (full build) 5,042

Net ADT change = 327 (6% increase)

se No: 19-05	Applicant: Ann C. Davis and J ames K. Cox
2.) Mills Rd, West of Site (70%):	`No build_ ADT of 4,880
Estimated ADT with Proposed Estimated ADT with Current Z	
taff Findings/Recommendations ased on possible uses permitted by the reques ne site on Mills Rd, which is a net increase of 1	sted rezoning, the proposed rezoning classification could generate 1630 trips to and fror 1090 additional trips per day.
uring the review process, measures to mitigate	
, , , , , , , , , , , , , , , , , , ,	

EXISTING ZONING

RA DISTRICT (County's Jurisdiction)

(Per zoning permit and by-right - subject to standards)

SELECT USES

Bed and breakfast inn

Family Care Home

Halfway House

Mobile home on individual lot

Mobile home park (5 or less units per park)

Single-family dwelling

Civic, social, and fraternal associations

Private campground and RV Park

Race Track Operation

Riding Academy

Blacksmith

Shooting Range, Outside

Kennels or Pet Grooming

Taxidermist

Welding Shop

Convenience Store

Service Station, Gasoline Sales

Airport or Air Transportation Facility

Landfill, Construction and Demolition

Salvage Yards, Auto Parts

Animal Shelter

Turkey Shoots

Private club or recreational center

Swim and tennis club

Church

Day care center

Nursing home

Retreat or conference center

PROPOSED ZONING

R9S (Residential-Single-Family)

Permitted Uses

- (1) General:
- a. Accessory use or building
- c. On-premise signs per Article N
- (2) Residential:
- a. Single-family dwelling
- f. Residential cluster development per Article M
- k. Family care home (see also section 9-4-103)
- q. Room renting
- (3) Home Occupations (see all categories):*None

Attachment Number 1 Page 6 of 10 Item #2

- (4) Governmental:
- b. City of Greenville municipal government building or use (see also section 9-4-103)
- (5) Agricultural/Mining:
- a. Farming; agriculture, horticulture, forestry (see also section 9-4-103)
- (6) Recreational/Entertainment:
- f. Public park or recreational facility
- g. Private noncommercial park or recreational facility
- (7) Office/Financial/Medical:* None
- (8) Services:
- o. Church or place of worship (see also section 9-4-103)
- (9) Repair:* None
- (10) Retail Trade:* None
- (11) Wholesale/Rental/Vehicle-Mobile Home Trade:* None
- (12) Construction:
- c. Construction office; temporary, including modular office (see also section 9-4-103)
- (13) Transportation:* None
- (14) Manufacturing/Warehousing: * None
- (15) Other Activities (not otherwise listed all categories):* None

R9S (Residential-Single-Family) Special Uses

- (1) General:* None
- (2) Residential:* None
- (3) Home Occupations (see all categories):
- b. Home occupation; excluding barber and beauty shops
- c. Home occupation; excluding manicure, pedicure or facial salon
- (4) Governmental:
- a. Public utility building or use
- (5) Agricultural/Mining:* None
- (6) Recreational/Entertainment:
- a. Golf course; regulation
- c.(1). Tennis club; indoor and outdoor facilities
- (7) Office/Financial/Medical:* None

Attachment Number 1 Page 7 of 10 Item #2

- (8) Services:
- d. Cemetery
- g. School; junior and senior high (see also section 9-4-103)
- h. School; elementary (see also section 9-4-103)
- i. School; kindergarten or nursery (see also section 9-4-103)
- (9) Repair:* None
- (10) Retail Trade:* None
- (11) Wholesale/Rental/Vehicle-Mobile Home Trade:* None
- (12) Construction:* None
- (13) Transportation:* None
- (14) Manufacturing/Warehousing: * None
- (15) Other Activities (not otherwise listed all categories):* None

Attachment Number 1 Page 8 of 10 Item #2

BUFFERYARD SETBACK AND VEGETATION SCREENING CHART

For Illustrative Purposes Only

Bufferyard Requirments: Match proposed land use with adjacent permitted land use or adjacent vacant zone/nonconforming use to determine applicable bufferyard.

Dunci yara recya	- Water	i proposca idila de	oc with adjacent pen	mittod laria abo or	adjacont vacant	20110/110110011101111	ing use to determine ap	phoable balleryara.
PROPOSED LAND USE CLASS (#)	ADJACENT PERMITTED LAND USE CLASS (#)					ACANT ZONE OR FORMING USE	PUBLIC/PRIVATE STREETS OR R.R.	
	Single-Family Residential (1) Multi-Family Residential (2) Office/Institutional, light Commercial, Service (3) Heavy Commercial, Light Industry (4) (5)				Residential (1) - (2)	Non-Residential (3) - (5)		
Multi-Family Development (2)	С	В	В	В	В	С	В	Α
Office/Institutional, Light Commercial, Service (3)	D	D	В	В	В	D	В	А
Heavy Commercial, Light Industry (4)	E	E	В	В	В	E	В	А
Heavy Industrial (5)	F	F	В	В	В	F	В	Α

Bufferyard A (street yard)					
Lot Size	Width	For every 100 linear feet			
Less than 25,000 sq.ft.	4'	2 large street trees			
25,000 to 175,000 sq.ft. 6'		2 large street trees			
Over 175,000 sq.ft. 10' 2 large street trees					
Street tree	es may count tow	ard the minimum acreage.			

Bufferyard B (no screen required)					
Lot Size	Width				
Less than 25,000 sq.ft.	4'				
25,000 to 175,000 sq.ft.	6'				
Over 175,000 sq.ft.	10'				

E	Bufferyard C (screen required)				
Width For every 100 linear feet					
10'	3 large evergreen trees 4 small evergreens 16 evergreen shrubs				

Where a fence or evergree provided, the bufferyard wi

	evergreen hedge (additional materials) is eryard width may be reduced to eight (8) feet.		Bufferyard evergreen	
E	Bufferyard E (screen required)	· 		_
	For every 100 linear feet		Width	

Bufferyard width may be reduced by fifty (50%) percent if a fence, evergreen hedge (additional material) or earth berm is provided.

6 large evergreen trees 8 small evergreens

26 evergreen shrubs

	Bufferyard D (screen required)				
Width For every 100 linear feet					
20'	4 large evergreen trees 6 small evergreens 16 evergreen shrubs				

width may be reduced by fifty (50%) percent if a fence, nedge (additional material) or earth berm is provided.

	Bufferyard F (screen required)					
Width	For every 100 linear feet					
50'	8 large evergreen trees 10 small evergreens 36 evergreen shrubs					

Bufferyard width may be reduced by fifty (50%) percent if a fence, evergreen hedge (additional material) or earth berm is provided.

Parking Area: Thirty (30) inch high screen required for all parking areas located within fifty (50) feet of a street right-of-way.

Doc. # 692424

Width

30'

Item #2 Attachment Number 1 Page 9 of 10

R	RESIDENTIAL DI	ENSITY (CHART
Density Level	Future Land Use and Character Type	Applicable Zoning District(s)	Units per Acre***
	Uptown Edge (UE)	CDF and CD*	17 units per acre
	Mixed Use, High Intensity	OR	17 units per acre
High	(MUHI)	R6	17 units per acre
	Residential, High Density	R6	17 units per acre
	(HDR)	R6MH	17 units per acre
	Medical-Transition (MT)	MR	17 units per acre
		OR	17 units per acre
	Mixed Use (MU)	R6	17 units per acre
I Cala da		R6A	9 units per acre
High to Medium	Uptown Neighborhood (UN)	R6S	7 units per acre
	Traditional Neighborhood,	R6	17 units per acre
	Medium-High Density (TNMH)	R6A	9 units per acre
		R6S	7 units per acre
	Traditional Neighborhood, Low-	R9	6 units per acre
	Medium Density (TNLM)	R9S	5 units per acre
		R15S	3 units per acre
Medium to Low		R9S	5 units per acre
	Residential, Low-Medium	R15S	3 units per acre
	Density (LMHR)	RA20	4 units per acre
		MRS	4 units per acre

^{*} The residential density of the CD zoning district is based on the size of the mechanically conditioned floor area. See Section 9-4-153 in the City Code for development standards.

Attachment Number 1 Page 10 of 10 Item #2

^{***} Maximim allowable density in the respective zoning district.



City of Greenville, North Carolina

Meeting Date: 7/16/2019 Time: 6:00 PM

Title of Item:

Ordinance requested by Carl W. Blackwood to rezone to rezone 198.8 acres located near the intersection of Mills Road and Hudson's Crossroads Road from RA (Rural Agricultural – Pitt County's Jurisdiction) to R9S (Residential-Single-family).

Explanation:

Abstract: The City has received a request by Carl W. Blackwood to rezone to rezone 198.8 acres located near the intersection of Mills Road and Hudson's Crossroads Road from RA (Rural Agricultural – Pitt County's Jurisdiction) to R9S (Residential-Single-family).

*Since this property is located in Pitt County's Jurisdiction, an annexation petition has been submitted and will be considered by City Council at the same meeting as this rezoning request.

Required Notices:

Planning and Zoning meeting notice (property owner and adjoining property owner letter) mailed on July 1, 2019.

On-site sign(s) posted on July 1, 2019.

City Council public hearing notice (property owner and adjoining property owner letter) mailed - N/A at this time.

Public hearing legal advertisement published - N/A at this time.

Comprehensive Plan:

The Future Land Use and Character Map recommends traditional neighborhood, low-medium density (TNLM) at the intersection of Mills Road and Hudson's Crossroads Road.

Traditional Neighborhood, Low-Medium Density

Residential area with a mix of housing types on small lots with a single-family neighborhood appearance. Traditional neighborhoods should have a walkable street network of small blocks, a defined center and edges, and connections to surrounding development.

Intent:

- Provide streetscape features such as sidewalks, street trees, and lighting
- Introduce neighborhood-scale commercial centers at key intersections

Primary uses:
Single-family residential
Two-family residential
Attached residential (townhomes)

Secondary uses:
Multi-family residential
Small-scale Institutional/Civic (churches and school)

Thoroughfare/Traffic Report Summary (PWD - Engineering Division):

Based on possible uses permitted by the requested rezoning, the proposed rezoning classification could generate 1,914 trips to and from the site on Mills Road, which is a net increase of 957 additional trips per day.

During the review process, measures to mitigate the traffic will be determined.

History/Background:

The property is located in Pitt County's Jurisdiction.

Present Land Use:

Farmland and one (1) mobile home residence

Water/Sewer:

A public sanitary sewer extension project to serve this property has been budgeted and an engineer is under contract for its design. Water is available from Eastern Pines Water Corporation.

Historic Sites:

There are no known effects on historic sites.

Environmental Conditions/Constraints:

The subject property was not included in the Watershed Master Plan study area. The property could drain to either: Clayroot Swamp – a tributary of Swift Creek (Neuse River Basin) or, Cow Swamp – a tributary of Chicod Creek (Tar River Basin.

If stormwater rules apply, it would require 10-year detention and nitrogen and phosphorous reduction.

Pitt County Drainage District 9 laterals and drainage easements transect the property. The existing flood study ends east of the property. Prior to submitting development plans the flood study must to be extended by developer to determine the base flood elevations. That study would be submitted to North Carolina Emergency Management for approval and addition to the Flood insurance maps. Wetland delineation is required prior to development. Property may be subject to the Tar-Pamlico Riparian Buffer rules.

Surrounding Land Uses and Zoning:

North: RR - Farmland

South: RA - Ann C. Davis and James Cox Rezoning, Greenville Utilities

Commission, and one (1) single-family residence

East: RA - Woodlands (under common ownership of the applicant), one (1) single-family residence, and RDP Management Consultants, LLC Rezoning

West: RR - Manor Court Subdivision and woodlands

Anticipated Density:

Under the current zoning, the site could yield 90 - 100 single-family lots.

Under the proposed zoning, the site could yield 190 - 200 single-family lots.

The anticipated build-out for is 5-10 years.

Fiscal Note: No cost to the City.

Recommendation: In staff's opinion, the request is in compliance with Horizons 2026: Greenville's Community Plan and the Future Land Use and Character Plan Map. Therefore, staff recommends approval.

"In compliance with the comprehensive plan" should be construed as meaning the requested zoning is (i) either specifically recommended in the text of the Horizons Plan (or addendum to the plan) or is predominantly or completely surrounded by the same or compatible and desirable zoning and (ii) promotes the desired urban form. The requested district is considered desirable and in the public interest, and staff recommends approval of the requested rezoning.

If the Planning and Zoning Commission determines to recommend approval of the request, in order to comply with statutory requirements, it is recommended that the motion be as follows:

"Motion to recommend approval of the proposed rezoning, to advise that it is consistent with the comprehensive plan and other applicable plans, and to adopt the staff report which addresses plan consistency and other matters."

If the Planning and Zoning Commission determines to recommend denial of the request, in order to comply with statutory requirements, it is recommended that the motion be as follows:

"Motion to recommend denial of the proposed rezoning, to advise that, although the proposed amendment is consistent with the comprehensive plan, there is a more appropriate zoning classification, and to adopt the staff report which addresses plan consistency."

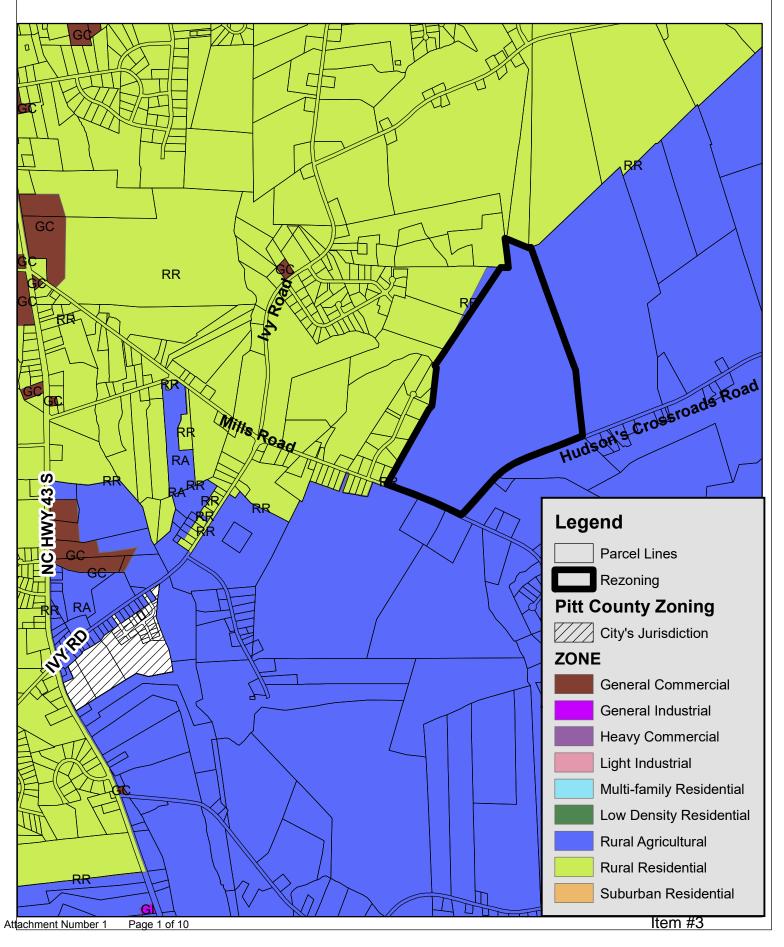
Note: In addition to the other criteria, the Planning and Zoning Commission and City Council shall consider the entire range of permitted and special uses for the existing and proposed zoning districts as listed under Title 9, Chapter 4, Article D of the Greenville City Code.

ATTACHMENTS:

Attachments

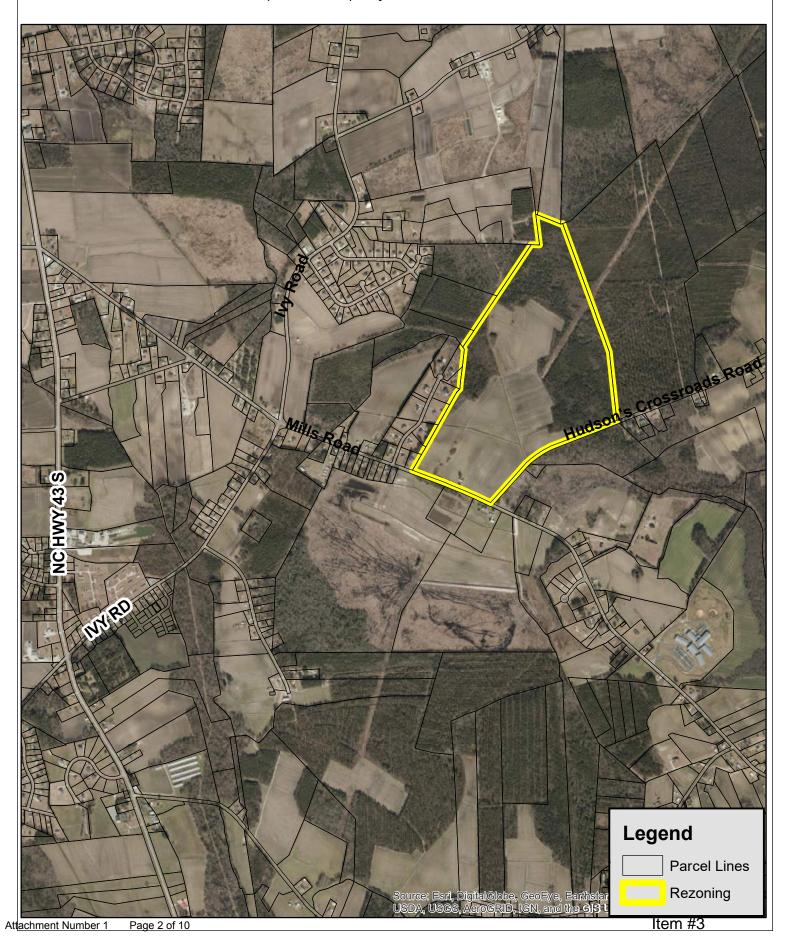
Carl W. Blackwood Acres: 198.8

From: RA (Rural Agricultural) Pitt County's Jurisdiction To: R9S (Residential) City of Greenville's Jurisdiction



Carl W. Blackwood Acres: 198.8

From: RA (Rural Agricultural) Pitt County's Jurisdiction To: R9S (Residential) City of Greenville's Jurisdiction



REZONING THOROUGHFARE/TRAFFIC VOLUME REPORT

Case No: 19-08 Applicant: Carl W. Blackwood

Property Information

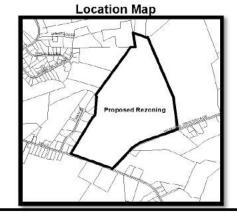
Current Zoning: RA (Rural-Agricultural - Pitt County Jurisdiction)

Proposed Zoning: R9S (Residential-Single-Family [Medium Density])

Current Acreage: 198.8 acres

Location: Mills Rd, east of Ivy Rd

Points of Access: Mills Rd



Transportation Background Information

1.) Mills Rd-State maintained

Existing Street Section Ultimate Thoroughfare Street Section

Description/cross section 2 lanes - paved shoulder no change Right of way width (ft) 60 no change Speed Limit (mph) 55 no change

Current ADT: 4,880 (*)

Design ADT: 16,400 vehicles/day (**) 16,400 vehicles/day (**)

Controlled Access No

Thoroughfare Plan Status: Minor Thoroughfare

Other Information: There are no sidewalks along Mills Rd that service this property.

Notes: (*) 2016 NCDOT count adjusted for a 2% annual growth rate

(**) Traffic volume based an operating Level of Service D for existing geometric conditions

ADT - Average Daily Traffic volume

Transportation Improvement Program Status:

Trips generated by proposed use/change

COG-#1110940-v1-Rezonings Starting June 2019

Current Zoning: 957 -vehicle trips/day (*) Proposed Zoning: 1,914 -vehicle trips/day (*)

Estimated Net Change: increase of 957 vehicle trips/day (assumes full-build out)

(* - These volumes are estimated and based on an average of the possible uses permitted by the current and proposed zoning.)

Impact on Existing Roads

The overall estimated trips presented above are distributed based on current traffic patterns. The estimated ADTs on Mills Rd are as follows:

1.) Mills Rd, East of Site (30%): "No build" ADT of 4,880

Estimated ADT with Proposed Zoning (full build) – 5,454 Estimated ADT with Current Zoning (full build) – 5,167

Net ADT change = 287 (6% increase)

Attachment Number 1 Page 4 of 10 Item #3

Case No: 19-08 Applicant: Carl W. Blackwood

2.) Mills Rd, West of Site (70%): "No build" ADT of 4,880

Estimated ADT with Proposed Zoning (full build) – 6,220 Estimated ADT with Current Zoning (full build) – 5,550

Net ADT change = 670 (12% increase)

Staff Findings/Recommendations

Based on possible uses permitted by the requested rezoning, the proposed rezoning classification could generate 1914 trips to and from the site on Mills Rd, which is a net increase of 957 additional trips per day.

During the review process, measures to mitigate the traffic will be determined.

COG-#1110940-v1-Rezonings_Starting_June_2019

stachment Number 1 Page 5 of 10 Item #3

EXISTING ZONING

RA DISTRICT (County's Jurisdiction)

(Per zoning permit and by-right - subject to standards)

SELECT USES

Bed and breakfast inn

Family Care Home

Halfway House

Mobile home on individual lot

Mobile home park (5 or less units per park)

Single-family dwelling

Civic, social, and fraternal associations

Private campground and RV Park

Race Track Operation

Riding Academy

Blacksmith

Shooting Range, Outside

Kennels or Pet Grooming

Taxidermist

Welding Shop

Convenience Store

Service Station, Gasoline Sales

Airport or Air Transportation Facility

Landfill, Construction and Demolition

Salvage Yards, Auto Parts

Animal Shelter

Turkey Shoots

Private club or recreational center

Swim and tennis club

Church

Day care center

Nursing home

Retreat or conference center

PROPOSED ZONING

R9S (Residential-Single-Family)

Permitted Uses

- (1) General:
- a. Accessory use or building
- c. On-premise signs per Article N
- (2) Residential:
- a. Single-family dwelling
- f. Residential cluster development per Article M
- k. Family care home (see also section 9-4-103)
- q. Room renting
- (3) Home Occupations (see all categories):*None

Attachment Number 1 Page 6 of 10 Item #3

- (4) Governmental:
- b. City of Greenville municipal government building or use (see also section 9-4-103)
- (5) Agricultural/Mining:
- a. Farming; agriculture, horticulture, forestry (see also section 9-4-103)
- (6) Recreational/Entertainment:
- f. Public park or recreational facility
- g. Private noncommercial park or recreational facility
- (7) Office/Financial/Medical:* None
- (8) Services:
- o. Church or place of worship (see also section 9-4-103)
- (9) Repair:* None
- (10) Retail Trade:* None
- (11) Wholesale/Rental/Vehicle-Mobile Home Trade:* None
- (12) Construction:
- c. Construction office; temporary, including modular office (see also section 9-4-103)
- (13) Transportation:* None
- (14) Manufacturing/Warehousing: * None
- (15) Other Activities (not otherwise listed all categories):* None

R9S (Residential-Single-Family) Special Uses

- (1) General:* None
- (2) Residential:* None
- (3) Home Occupations (see all categories):
- b. Home occupation; excluding barber and beauty shops
- c. Home occupation; excluding manicure, pedicure or facial salon
- (4) Governmental:
- a. Public utility building or use
- (5) Agricultural/Mining:* None
- (6) Recreational/Entertainment:
- a. Golf course; regulation
- c.(1). Tennis club; indoor and outdoor facilities
- (7) Office/Financial/Medical:* None

Attachment Number 1 Page 7 of 10 Item #3

- (8) Services:
- d. Cemetery
- g. School; junior and senior high (see also section 9-4-103)
- h. School; elementary (see also section 9-4-103)
- i. School; kindergarten or nursery (see also section 9-4-103)
- (9) Repair:* None
- (10) Retail Trade:* None
- (11) Wholesale/Rental/Vehicle-Mobile Home Trade:* None
- (12) Construction:* None
- (13) Transportation:* None
- (14) Manufacturing/Warehousing: * None
- (15) Other Activities (not otherwise listed all categories):* None

Attachment Number 1 Page 8 of 10 Item #3

BUFFERYARD SETBACK AND VEGETATION SCREENING CHART

For Illustrative Purposes Only

Bufferyard Requirments: Match proposed land use with adjacent permitted land use or adjacent vacant zone/nonconforming use to determine applicable bufferyard.

		. p. opocou iai.ia ac	o manadant pon		aajaooni raoani		ing use to determine ap	piloabio ballol jaila.
PROPOSED LAND USE CLASS (#)	ADJACENT PERMITTED LAND USE CLASS (#)					ACANT ZONE OR FORMING USE	PUBLIC/PRIVATE STREETS OR R.R.	
	Single-Family Residential (1) Multi-Family Residential (2) Office/Institutional, light Commercial, Service (3) Heavy Commercial, Light Industry (4) (5)				Residential (1) - (2)	Non-Residential (3) - (5)		
Multi-Family Development (2)	С	В	В	В	В	С	В	Α
Office/Institutional, Light Commercial, Service (3)	D	D	В	В	В	D	В	А
Heavy Commercial, Light Industry (4)	E	E	В	В	В	E	В	Α
Heavy Industrial (5)	F	F	В	В	В	F	В	Α

Bufferyard A (street yard)					
Lot Size	Width	For every 100 linear feet			
Less than 25,000 sq.ft.	4'	2 large street trees			
25,000 to 175,000 sq.ft. 6'		2 large street trees			
Over 175,000 sq.ft. 10' 2 large street trees					
Street tree	es may count tow	ard the minimum acreage.			

Bufferyard B (no screen required)					
Lot Size	Width				
Less than 25,000 sq.ft.	4'				
25,000 to 175,000 sq.ft.	6'				
Over 175,000 sq.ft.	10'				

Bufferyard C (screen required)				
Width	For every 100 linear feet			
10'	3 large evergreen trees 4 small evergreens 16 evergreen shrubs			

Where a fence or evergreen hedge (additional materials) is provided, the bufferyard width may be reduced to eight (8) feet.

Bufferyard D (screen required)				
Width	For every 100 linear feet			
20'	4 large evergreen trees 6 small evergreens 16 evergreen shrubs			
	_			

Bufferyard width may be reduced by fifty (50%) percent if a fence, evergreen hedge (additional material) or earth berm is provided.

Width For every 100 linear feet				
6 large evergreen trees 8 small evergreens 26 evergreen shrubs				

Bufferyard width may be reduced by fifty (50%) percent if a fence, evergreen hedge (additional material) or earth berm is provided.

Width For every 100 linear feet 8 large evergreen trees 50' 10 small evergreens	Bufferyard F (screen required)				
ů ů	Width	For every 100 linear feet			
36 evergreen shrubs	50'	10 small evergreens			

Bufferyard width may be reduced by fifty (50%) percent if a fence, evergreen hedge (additional material) or earth berm is provided.

Parking Area: Thirty (30) inch high screen required for all parking areas located within fifty (50) feet of a street right-of-way.

Doc. # 692424

Attachment Number 1 Page 9 of 10 Item #3

RESIDENTIAL DENSITY CHART					
Density Level	Future Land Use and Character Type	Applicable Zoning District(s)	Units per Acre***		
High -	Uptown Edge (UE)	CDF and CD*	17 units per acre		
	Mixed Use, High Intensity (MUHI)	OR	17 units per acre		
		R6	17 units per acre		
	Residential, High Density	R6	17 units per acre		
	(HDR)	R6MH	17 units per acre		
	Medical-Transition (MT)	MR	17 units per acre		
High to Medium	Mixed Use (MU)	OR	17 units per acre		
		R6	17 units per acre		
		R6A	9 units per acre		
	Uptown Neighborhood (UN)	R6S	7 units per acre		
	Traditional Neighborhood, Medium-High Density (TNMH)	R6	17 units per acre		
		R6A	9 units per acre		
		R6S	7 units per acre		
Medium to Low	Traditional Neighborhood, Low- Medium Density (TNLM)	R9	6 units per acre		
		R9S	5 units per acre		
		R15S	3 units per acre		
	Residential, Low-Medium Density (LMHR)	R9S	5 units per acre		
		R15S	3 units per acre		
		RA20	4 units per acre		
		MRS	4 units per acre		

^{*} The residential density of the CD zoning district is based on the size of the mechanically conditioned floor area. See Section 9-4-153 in the City Code for development standards.

Attachment Number 1 Page 10 of 10 Item #3

^{***} Maximim allowable density in the respective zoning district.



City of Greenville, North Carolina

Meeting Date: 7/16/2019 Time: 6:00 PM

Title of Item:

Ordinance requested by Collice and Ann Moore, LLC to rezone 1.4268 acres located at the southwestern corner of the intersection of Stantonsburg Road and Moye Boulevard from MS (Medical-Support) to MCG (Medical-General Commercial)

Explanation:

Abstract: The City has received a request from Collice and Ann Moore, LLC to rezone 1.4268 acres located at the southwestern corner of the intersection of Stantonsburg Road and Moye Boulevard from MS (Medical-Support) to MCG (Medical-General Commercial)

Required Notices:

Planning and Zoning meeting notice (property owner and adjoining property owner letter) mailed on July 1, 2019.

On-site sign(s) posted on July 1, 2019.

City Council public hearing notice (property owner and adjoining property owner letter) mailed - N/A at this time.

Public hearing legal advertisement published - N/A at this time.

Comprehensive Plan:

The Future Land Use and Character Map recommends medical-transition (MT) at the southwestern corner of the intersection of Stantonsburg Road and Moye Boulevard transitioning to mixed use, high intensity (MUHI) further along Moye Boulevard.

Medical-Transition

Area surrounding the medical core with a mix of related medical and institutional uses in a similar pattern to office / institutional. This area may serve

as a future expansion of the medical core, but should offer amenities that support or complement the vitality of the medical core.

Intent:

- Allow development of locally-serving commercial, accommodation, and residential uses
- Improve/provide public realm features such as signs, sidewalks, landscaping
- Reduce access-points into development for pedestrian and vehicular safety
- Locate new buildings near street on at least one side and accommodate parking to the side or rear of buildings; cluster buildings to consolidate and share surface parking
- Consider accessibility to transit services and pedestrian connectivity within the medical core and adjacent area

Primary uses: Institutional/civic Medical Office

Secondary uses: Mixed Use Multi-family residential

Mixed Use, High Intensity

Large-scale activity centers that contain places to live, work, and shop integrated in a walkable pattern. Multi-story mixed use buildings are located close together and near the street. Large floorplate buildings may support uses that serve the broader community and region.

Intent:

- Vertical mixed use buildings (residential or office above commercial) as well as multi-story single-use buildings that are integrated in a walkable street pattern
- Accommodate parking on-street, behind or to one side of buildings, or in parking structures; limit curb cuts that break main pedestrian ways; wrap parking structures with other uses or decorative elements; light parking well for safety
- Provide pedestrian and vehicular connection to surrounding development

Primary uses:

Office
Commercial
Multi-family residential

Secondary uses: Institutional/Civic Appendix 10b Special Area Plan: Medical Area

A legacy of planning: The have been several land use plans for the Medical Area which have guided this plan. Most significant are the Medical District and Environs Land Use Plan (1993), which provided the vision underlying the city's planning for the area, and the Medical District Land Use Plan Update (2007), which recommended specific changes to the city's Future Land Use Map based on conditions at the time.

The Area Tomorrow: Our Intent

Land Use Design and Direction: Overview

1. Within the medical core: Maintain the primacy of the medical uses while encouraging more efficient and intense development.

Growth of medical, institutional and realted office uses will be encouraged to occur primarily through infill development and redevelopment on existing sites utilizing multi-story buildings and minimizing surface parking in favor of parking structures or shared off-site shuttle lots. While medical is the primary use, it should not preclude the development of limited commercial services should the enhance one.

2. Provide additional amenities for visitors and employees such as locally-serving retail, accommodation, restaurants and services.

While the area known as Medical Transition that surrounds the Medical Core will emphasize uses that benefit from proximity to the major institutions (office, research and medical), integrating a greater mix of uses is key to district's long-term health.

3. Encourage the development of mixed-use activity centers at nodes dispersed through the area.

At key nodes, mixed-use centers will integrate places to live, work, and shop in a walkable configuration. Typical of these activity centers is a vertical mixing of uses where multi-story buildings include office or residential above ground-floor commercial space.

Thoroughfare/Traffic Report Summary (PWD - Engineering Division):

Based on the analysis comparing the existing zoning (994 trips) and the requested rezoning, the proposed rezoning could generate approximately 500 trips to and from the site on Stantonsburg Road, which is a net decrease of 494 less trips per day. Since the traffic analysis for the requested rezoning indicates

that the proposal would generate less traffic than the existing zoning, a traffic volume report was not generated.

During the review process, measures to mitigate the traffic will be determined.

History/Background:

In 1972, the property was incorporated into the City's extra-territorial jurisdiction (ETJ) and zoned MA (Medical Arts). In 1985, the Medical District was adopted by City Council. The subject site was included as part of the Medical District and rezoned to it's current zoning.

Present Land Use:

Vacant commercial building

Water/Sewer:

Water and sanitary sewer are available.

Historic Sites:

There are no known effects on historic sites.

Environmental Conditions/Constraints:

The property is located in the Harris Mill Run/School House Branch Watershed. If stormwater rules apply, it would require 10-year detention and nitrogen and phosphorous reduction.

It is not located in the Special Flood Hazards Area.

Surrounding Land Uses and Zoning:

North: MI - Vidant Medical Center

South: MS - One (1) vacant lot (under common ownership of the applicant)

East: MCH - East Carolina Inn West: MS - One (1) vacant lot

Density Estimates:

Currently, the property current contains a vacant commercial building (11,280 sq. ft.) that was used a pharmacy.

Under the proposed zoning, the site could accommodate 11,280 sq. ft. of retail.

The anticipated build-out is within one (1) year.

No cost to the city. **Fiscal Note:**

Recommendation: In staff's opinion, the request is not in compliance with Horizons 2026:

Greenville's Community Plan and the Future Land Use and Character Plan

Map. Therefore, staff recommends denial.

"Not in compliance with the comprehensive plan" should be construed as meaning the requested zoning is (i) is specifically noncompliant with plan objectives and recommendations including the range of allowable uses in the proposed zone, etc... and/or is of a scale, dimension, configuration or location that is not objectively in keeping with plan intent and (ii) does not promote or preserve the desired urban form. The requested zoning is considered undesirable and not in the public interest, and staff recommends denial of the requested rezoning.

If the Planning and Zoning Commission determines to recommend approval of the request, in order to comply with statutory requirements, it is recommended that the motion be as follows:

"Motion to recommend approval of the proposed amendment, to advise that, although the proposed amendment is not consistent with the comprehensive plan, in this instance it is an appropriate zoning classification, and to adopt the staff report which addresses plan consistency."

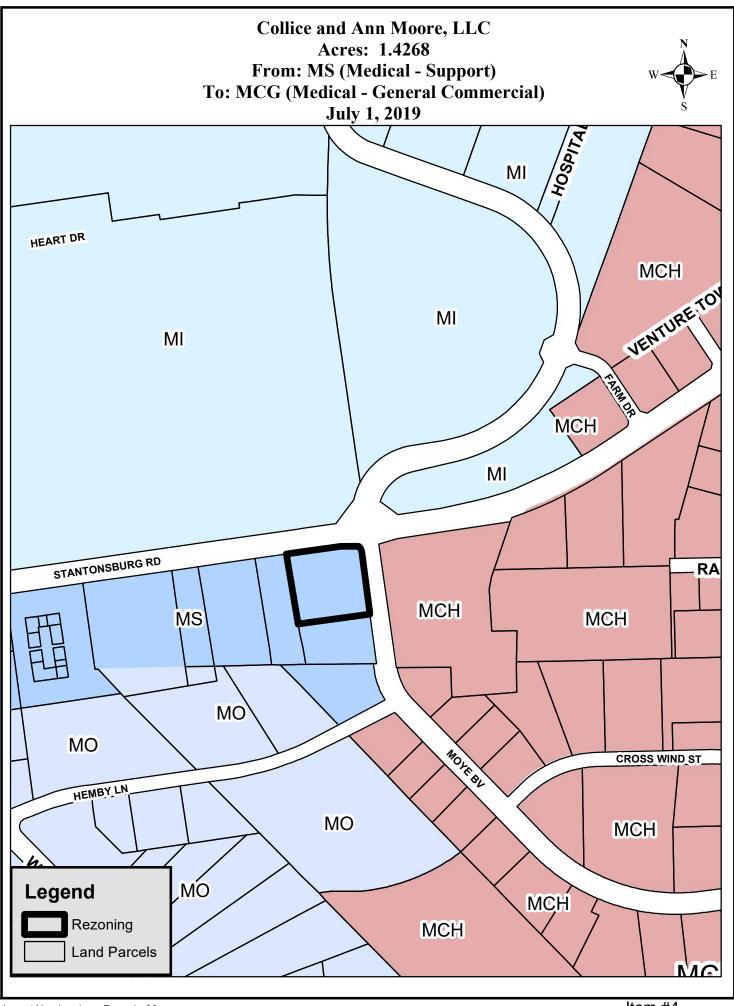
If the Planning and Zoning Commission determines to recommend denial of the request, in order to comply with statutory requirements, it is recommended that the motion be as follows:

"Motion to recommend denial of the proposed amendment, to advise that it is inconsistent with the comprehensive plan and to adopt the staff report which addresses plan consistency and other matters."

Note: In addition to the other criteria, the Planning and Zoning Commission and City Council shall consider the entire range of permitted and special uses for the existing and proposed zoning districts as listed under Title 9, Chapter 4, Article D of the Greenville City Code.

ATTACHMENTS:

Attachments

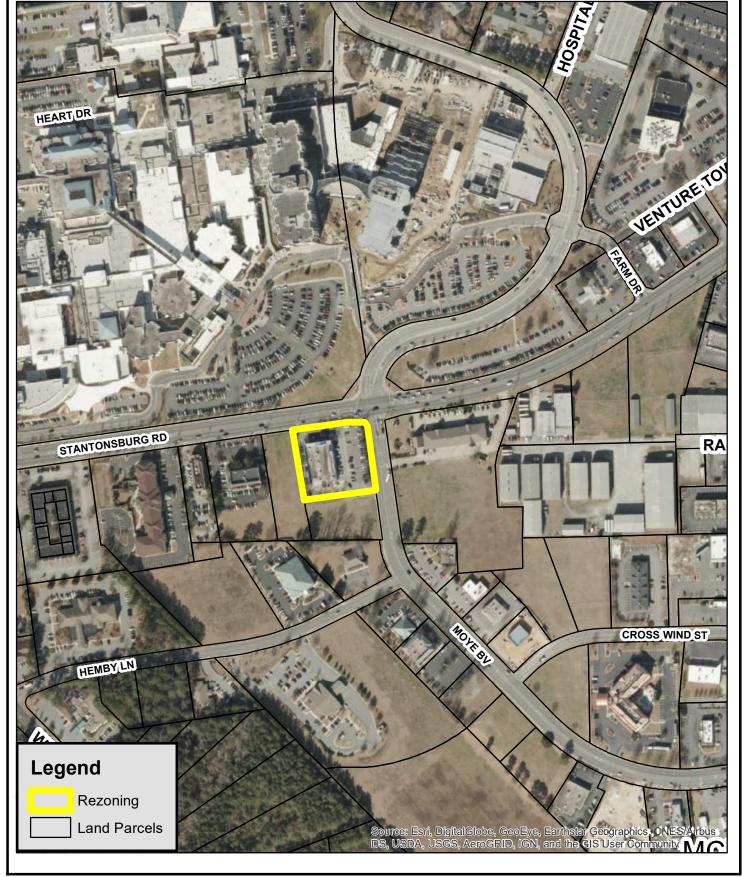


Attachment Number 1 Page 1 of 9 Item #4

Collice and Ann Moore, LLC Acres: 1.4268

From: MS (Medical - Support)
To: MCG (Medical - General Commercial)
July 1, 2019





Attachment Number 1 Page 2 of 9 Item #4

EXISTING ZONING
MS (MEDICAL-SUPPORT) - PERMITTED USES
1) General
a. Accessory use or building
b. Internal service facilities
c. On-premise signs per Article N
f. Retail sales; incidental
2) Residential
I. Group care facility
n. Retirement center or home
o. Nursing, convalescent or maternity home; major care facility
3) Home Occupations - None
4) Governmental
b. City of Greenville municipal government building or use (see also section 9-4-103)
c. County or state government building or use not otherwise listed; excluding outside storage ar
major or minor repair
d. Federal government building or use
5) Agricultural/Mining
a. Farming; agricultural, horticulture, forestry (see also section 9-4-103)
6) Recreational/Entertainment
f. Public park or recreational facility
7) Office/Financial/Medical
e. Medical, dental, ophthalmology or similar clinic, not otherwise listed
(8) Services
y(3). TV and/or radio broadcast facilities, including receiving and transmission equipment and towe
or cellular telephone and wireless communication towers not exceeding 80 feet in height
ee. Hospital
ff. Mental health, emotional or physical rehabilitation day program facility
ff(1). Mental health, emotional or physical rehabilitation day program facility
(9) Repair - None
(10) Retail Trade
d. Pharmacy
w. Florist
11) Wholesale/Rental/Vehicle-Mobile Home Trade - None
(12) Construction
c. Construction office; temporary, including modular office (see also section 9-4-103)
13) Transportation
h. Parking lot or structure; principal use
14) Manufacturing/Warehousing - None
15) Other Activities (not otherwise listed - all categories) - None
MS (MEDICAL-SUPPORT) - SPECIAL USES
1) General - None
(2) Residential
e. Land use intensity multi-family (LUI) development rating 67 per Article K
i. Residential quarters for resident manager, supervisor or caretaker; excluding mobile home

Attachment Number 1 Page 4 of 9 Item #4

(3) Home	Occupations - None			
(4) Gover	•			
a. Public utility building or use				
	Iltural/Mining - None			
	ational/Entertainment			
	Dining and entertainment establishment (see also section 9-4-103)			
	/Financial/Medical			
	Office; professional and business, not otherwise listed			
-	Bank, savings and loans or other savings or investment institutions			
(8) Servic				
	Child day care facilities			
	Adult day care facilities			
	College and other institutions of higher learning			
	Convention center; private			
	Hotel, motel bed and breakfast inn; limited stay lodging (see also residential quarters for			
	resident manager, supervisor or caretaker and section 9-4-103)			
s(1).	Hotel, motel bed and breakfast inn; extended stay lodging (see also residential quarters for			
	resident manager, supervisor or caretaker and section 9-4-103)			
gg.	Vocational rehabilitation center			
	Health services not otherwise listed			
(9) Repai				
(10) Reta				
	Restaurant; conventional			
	Restaurant and/or dining and entertainment establishment; regulated outdoor activities			
	Medical supply sales and rental of medically-related products including uniforms and related			
	accessories			
(11) Who	lesale/Rental/Vehicle-Mobile Home Trade - None			
	struction - None			
· ,	sportation - None			
	ufacturing/Warehousing			
	Manufacture of nonhazardous medical supplies or medical products, including distribution			
	g income and the mean and the angle of the a			
(15) Othe	er Activities (not otherwise listed - all categories) - None			
,	REQUESTED ZONING			
	MCG (MEDICAL-GENERAL COMMERCIAL) - PERMITTED USES			
(1) Gener	, ,			
· ·	Accessory use or building			
	Internal service facilities			
	On-premise signs per Article N			
	Retail sales; incidental			
	ential - None			
<u> </u>	Occupations - None			
(4) Gover	•			
· <i>'</i>	City of Greenville municipal government building or use (see also section 9-4-103)			
	County or state government building or use not otherwise listed; excluding outside storage and			
	major or minor repair			

Attachment Number 1 Page 5 of 9 Item #4

4	Federal government building or use				
	Iltural/Mining				
	Farming; agricultural, horticulture, forestry (see also section 9-4-103)				
	ational/Entertainment				
-	Public park or recreational facility				
-	Athletic club; indoor only				
	/Financial/Medical				
	Office; professional and business, not otherwise listed				
	Bank, savings and loans or other savings or investment institutions				
(8) Servic					
	Barber or beauty salon				
	Manicure, pedicure or facial salon				
	Photography studio including photo and supply sales				
y(3).	TV and/or radio broadcast facilities, including receiving and transmission equipment and towers				
	or cellular telephone and wireless communication towers not exceeding 80 feet in height				
Z.					
	Printing or publishing service including graphic art, maps, newspapers, magazines and books				
aa.	Catering service including food preparation (see also restaurant; conventional and fast food)				
_	Exercise and weight loss studio; indoor only				
	Wellness center, indoor and outdoor facilities				
	Launderette; household users				
	II. Dry cleaners; household users				
(9) Repair					
	Jewelry, watch, eyewear or other personal item repair				
(10) Reta					
<u> </u>					
	Miscellaneous retail sales; non-durable goods, not otherwise listed				
	Pharmacy				
	Office and school supply, equipment sales				
	Restaurant; conventional				
	Restaurant; fast food				
k.	Medical supply sales and rental of medically-related products including uniforms and related				
	accessories				
	Electronic; stereo, radio, computer, TV, etc sales and accessory repair				
S.	Book or card store, news stand				
t.	Hobby or craft shop				
٧.	Video or music store; records, tape, CD and the like sales				
W.	Florist				
(11) Who	lesale/Rental/Vehicle-Mobile Home Trade - None				
(12) Cons					
	Construction office; temporary, including modular office (see also section 9-4-103)				
	sportation - None				
	ufacturing/Warehousing				
	Bakery; production, storage, and shipment facilities				
	er Activities (not otherwise listed - all categories) - None				
(13) Othe	A Activities (not otherwise intex an enterpoint). Notice				

Attachment Number 1 Page 6 of 9 Item #4

MCG (MEDICAL-GENERAL COMMERCIAL) - SPECIAL USES				
(1) General - None				
(2) Residential				
i. Residential quarters for resident manager, supervisor or caretaker; excluding mobile home				
(3) Home Occupations - None				
(4) Governmental				
a. Public utility building or use				
(5) Agricultural/Mining - None				
(6) Recreational/Entertainment				
m(1). Dining and entertainment establishment (see also section 9-4-103)				
t. Athletic club; indoor and outdoor facilities				
(7) Office/Financial/Medical - None				
(8) Services				
a. Child day care facilities				
b. Adult day care facilities				
ff(1). Mental health, emotional or physical rehabilitation day program facility				
jj. Health services not otherwise listed				
(9) Repair - None				
(10) Retail Trade				
c. Wine shop; including on-premise consumption (see also section 9-4-103)				
j. Restaurant and/or dining and entertainment establishment; regulated outdoor activities				
(11) Wholesale/Rental/Vehicle-Mobile Home Trade - None				
(12) Construction - None				
(13) Transportation - None				
(14) Manufacturing/Warehousing - None				
(15) Other Activities (not otherwise listed - all categories) - None				
(7) Office/Financial/Medical				
c. Office; customer service, not otherwise listed, including accessory service delivery vehicle				
parking and indoor storage				
(8) Services				
a. Child day care facilities				
b. Adult day care facilities				
j. College and other institutions of higher learning				
s(1). Hotel, motel bed and breakfast inn; extended stay lodging (see also residential quarters for				
resident manager, supervisor or caretaker and section 9-4-103)				
ff(1). Mental health, emotional or physical rehabilitation day program facility				
gg. Vocational rehabilitation center				
jj. Health services not otherwise listed				
(9) Repair				
a. Minor repair; as an accessory or principal use				
(10) Retail Trade				
c. Wine shop; including on-premise consumption (see also section 9-4-103)				
y. Auto part sales (see also major and minor repair)				
ff. Tobacco shop (Class 1) (see also section 9-4-103)				
(11) Wholesale/Rental/Vehicle-Mobile Home Trade - None				

Attachment Number 1 Page 7 of 9 Item #4

(12) Cons	truction - None
(13) Tran	sportation - None
(14) Man	ufacturing/Warehousing
m.	Warehouse; accessory to approved commercial or industrial uses within the district; excluding outside storage
t.	Manufacture of nonhazardous medical supplies or medical products, including distribution
(15) Othe	r Activities (not otherwise listed - all categories) - None

Attachment Number 1 Page 8 of 9 Item #4

BUFFERYARD SETBACK AND VEGETATION SCREENING CHART

For Illustrative Purposes Only

Bufferyard Requirments: Match proposed land use with adjacent permitted land use or adjacent vacant zone/nonconforming use to determine applicable bufferyard.

Bunci yara recqu	ininenta. Mater	i proposcu iana us	c with adjacent pen	milled land doc of	aujacent vacant	20110/110110011101111	ing use to determine ap	plicable bullet yard.
PROPOSED LAND USE CLASS (#)		ADJACENT PERMITTED LAND USE CLASS (#)					/ACANT ZONE OR FORMING USE	PUBLIC/PRIVATE STREETS OR R.R.
	Single-Family Residential (1)	Multi-Family Residential (2)	Office/Institutional, light Commercial, Service (3)	Heavy Commercial, Light Industry (4)	Heavy Industrial (5)	Residential (1) - (2)	Non-Residential (3) - (5)	
Multi-Family Development (2)	С	В	В	В	В	С	В	Α
Office/Institutional, Light Commercial, Service (3)	D	D	В	В	В	D	В	А
Heavy Commercial, Light Industry (4)	E	E	В	В	В	E	В	Α
Heavy Industrial (5)	F	F	В	В	В	F	В	А

Bufferyard A (street yard)			
Lot Size	Width	For every 100 linear feet	
Less than 25,000 sq.ft.	4'	2 large street trees	
25,000 to 175,000 sq.ft.	6'	2 large street trees	
Over 175,000 sq.ft. 10' 2 large street trees			
Street trees may count toward the minimum acreage.			

Bufferyard B (no screen required)		
Lot Size	Width	
Less than 25,000 sq.ft.	4'	
25,000 to 175,000 sq.ft.	6'	
Over 175,000 sq.ft.	10'	

E	Bufferyard C (screen required)		
Width	For every 100 linear feet		
10'	3 large evergreen trees 4 small evergreens 16 evergreen shrubs		

Where a fence or evergreen hedge (additional materials) is provided, the bufferyard width may be reduced to eight (8) feet.

Width For every 100 linear feet 4 large evergreen trees 6 small evergreens 16 evergreen shrubs	Bufferyard D (screen required)		
20' 6 small evergreens	Width	For every 100 linear feet	
	20'	o o	

Bufferyard width may be reduced by fifty (50%) percent if a fence, evergreen hedge (additional material) or earth berm is provided.

Bufferyard E (screen required)		
Width	For every 100 linear feet	
30'	6 large evergreen trees 8 small evergreens 26 evergreen shrubs	

Bufferyard width may be reduced by fifty (50%) percent if a fence, evergreen hedge (additional material) or earth berm is provided.

Bufferyard F (screen required)		
Width	For every 100 linear feet	
50'	8 large evergreen trees 10 small evergreens 36 evergreen shrubs	

Bufferyard width may be reduced by fifty (50%) percent if a fence, evergreen hedge (additional material) or earth berm is provided.

Parking Area: Thirty (30) inch high screen required for all parking areas located within fifty (50) feet of a street right-of-way.

Doc. # 692424

Attachment Number 1 Page 9 of 9 Item #4



City of Greenville, North Carolina

Meeting Date: 7/16/2019 Time: 6:00 PM

Title of Item:

Ordinance requested by BMS Builders, LLC to rezone 7.42 acres located near the intersection of Mills Road and Hudson's Crossroad Road from RA (Rural Agricultural – Pitt County's Jurisdiction) to R9S (Residential-Single-family).

Explanation:

Abstract: The City has received a request by BMS Builders, LLC to rezone 7.42 acres located near the intersection of Mills Road and Hudson's Crossroad Road from RA (Rural Agricultural – Pitt County's Jurisdiction) to R9S (Residential-Single-family).

*Since this property is located in Pitt County's Jurisdiction, an annexation petition has been submitted and will be considered by City Council at the same meeting as this rezoning request.

Required Notices:

Planning and Zoning meeting notice (property owner and adjoining property owner letter) mailed on July 1, 2019.

On-site sign(s) posted on July 1, 2019.

City Council public hearing notice (property owner and adjoining property owner letter) mailed - N/A at this time.

Public hearing legal advertisement published - N/A at this time.

Comprehensive Plan:

The Future Land Use and Character Map recommends traditional neighborhood, low-medium density (TNLM) at the intersection of Mills Road and Hudson's Crossroads Road.

Traditional Neighborhood, Low-Medium Density

Residential area with a mix of housing types on small lots with a single-family

neighborhood appearance. Traditional neighborhoods should have a walkable street network of small blocks, a defined center and edges, and connections to surrounding development.

Intent:

- Provide streetscape features such as sidewalks, street trees, and lighting
- Introduce neighborhood-scale commercial centers at key intersections

Primary uses:
Single-family residential
Two-family residential
Attached residential (townhomes)

Secondary uses:
Multi-family residential
Small-scale Institutional/Civic (churches and school)

Thoroughfare/Traffic Report Summary (PWD - Engineering Division):

Based on possible uses permitted by the requested rezoning, the proposed rezoning classification could generate 144 trips to and from the site on Mills Road, which is a net increase of 48 additional trips per day.

During the review process, measures to mitigate the traffic will be determined.

History/Background:

The property is located in Pitt County's Jurisdiction.

Present Land Use:

Farmland

Water/Sewer:

A public sanitary sewer extension project to serve this property has been budgeted and an engineer is under contract for its design. Water is available from Eastern Pines Water Corporation.

Historic Sites:

There are no known effects on historic sites.

Environmental Conditions/Constraints:

The subject property was not included in the Watershed Master Plan study area. The property could drain to either: Clayroot Swamp – a tributary of Swift Creek

(Neuse River Basin) or, Cow Swamp – a tributary of Chicod Creek (Tar River Basin.

If stormwater rules apply, it would require 10-year detention and nitrogen and phosphorous reduction.

The property is not located in a Special Flood Hazard Area. Pitt County Drainage District 9 Lateral 11-H is located along the western property line along a 110' drainage easement. Property maybe subject to the Tar-Pamlico Riparian Buffer rules.

Surrounding Land Uses and Zoning:

North: RA- Two (2) single-family residences South: RA - One (1) single-family residence East: RA - One (1) single-family residence

West: RA - Carolina Eastern Homes, LLC Rezoning

Anticipated Density:

Under the current zoning, the site could yield ten (10) single-family lots.

Under the proposed zoning, the site could yield fifteen (15) single-family lots.

The anticipated build-out for is 3-5 years.

Fiscal Note: No cost to the City.

Recommendation:

In staff's opinion, the request is <u>in compliance</u> with <u>Horizons 2026</u>: <u>Greenville's Community Plan</u> and the Future Land Use and Character Plan Map. Therefore, staff recommends approval.

<u>"In compliance</u> with the comprehensive plan" should be construed as meaning the requested zoning is (i) either specifically recommended in the text of the Horizons Plan (or addendum to the plan) or is predominantly or completely surrounded by the same or compatible and desirable zoning and (ii) promotes the desired urban form. The requested district is considered desirable and in the public interest, and staff recommends approval of the requested rezoning.

If the Planning and Zoning Commission determines to recommend approval of the request, in order to comply with statutory requirements, it is recommended that the motion be as follows:

"Motion to recommend approval of the proposed rezoning, to advise that it is consistent with the comprehensive plan and other applicable plans, and to adopt the staff report which addresses plan consistency and other matters."

If the Planning and Zoning Commission determines to recommend denial of the request, in order to comply with statutory requirements, it is recommended that the motion be as follows:

"Motion to recommend denial of the proposed rezoning, to advise that, although the proposed amendment is consistent with the comprehensive plan, there is a more appropriate zoning classification, and to adopt the staff report which addresses plan consistency."

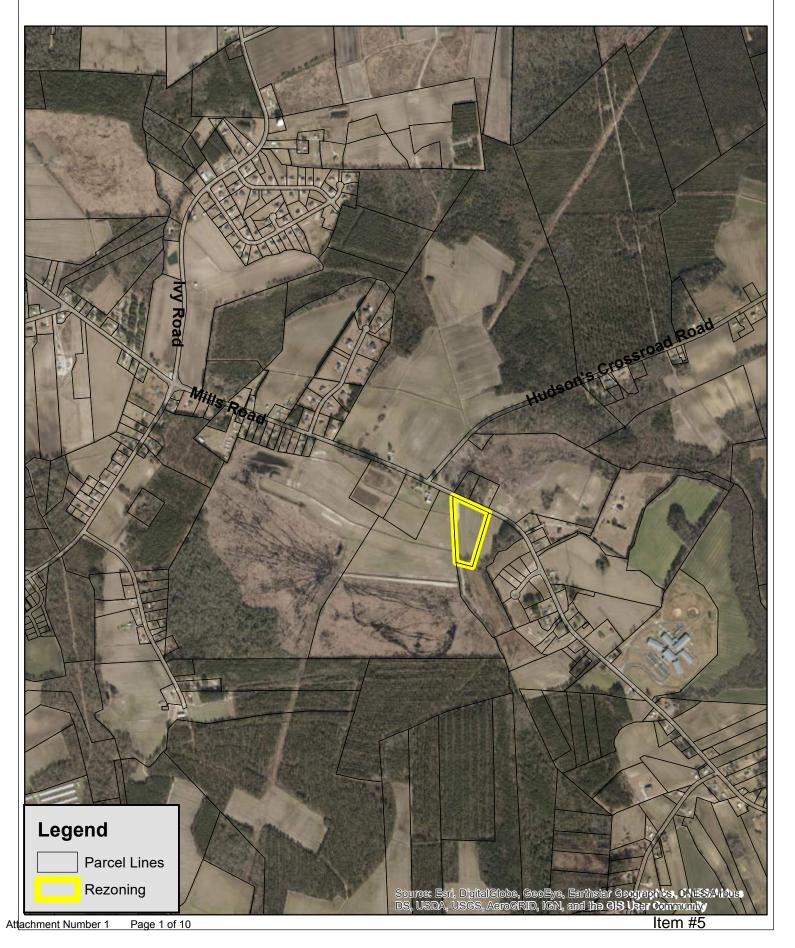
Note: In addition to the other criteria, the Planning and Zoning Commission and City Council shall consider the entire range of permitted and special uses for the existing and proposed zoning districts as listed under Title 9, Chapter 4, Article D of the Greenville City Code.

ATTACHMENTS:

Attachments

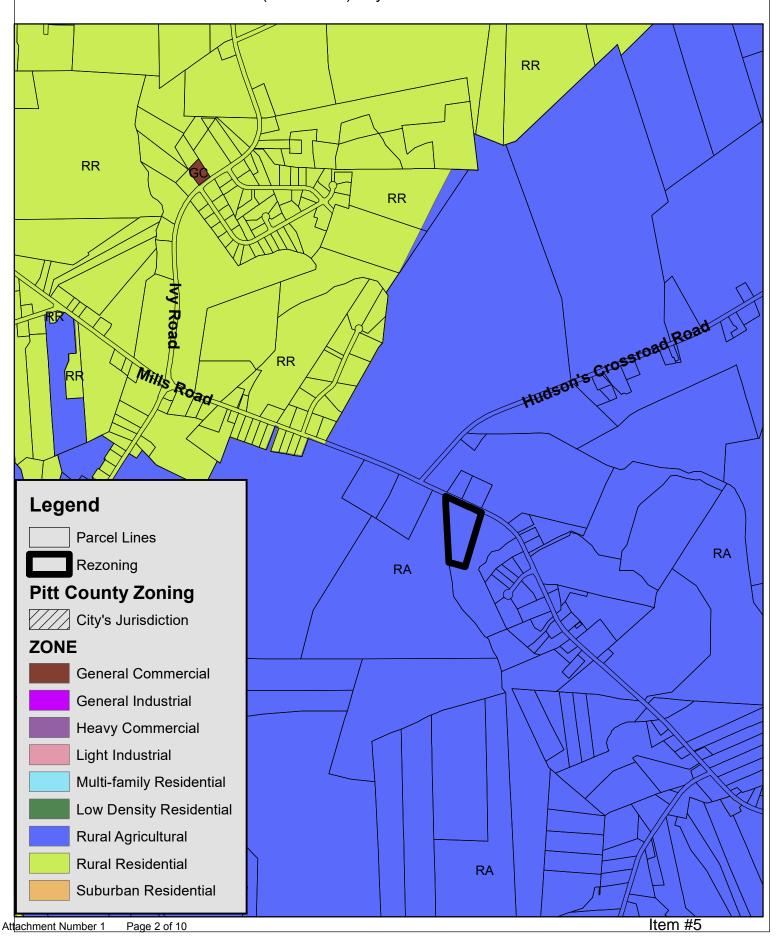
BMS Builders, LLC Acres: 7.42

From: RA (Rural Agricultural) Pitt County's Jurisdiction To: R9S (Residential) City of Greenville's Jurisdiction



BMS Builders, LLC Acres: 7.42

From: RA (Rural Agricultural) Pitt County's Jurisdiction To: R9S (Residential) City of Greenville's Jurisdiction



REZONING THOROUGHFARE/TRAFFIC VOLUME REPORT

Case No: 19-11 Applicant: BMS Builders, LLC

Property Information

Current Zoning: RA (Rural-Agricultural -Pitt County Jurisdiction)

Proposed Zoning: R9S (Residential-Single-Family [Medium Density])

Ņ

Current Acreage: 7.42 acres

Location: Mills Rd, east of Ivy Rd

Points of Access: Mills Rd

Location Map



Transportation Background Information

1.) Mills Rd-State maintained

Existing Street Section Ultimate Thoroughfare Street Section

Description/cross section 2 lanes - paved shoulder no change Right of way width (ft) 60 no change Speed Limit (mph) 55 no change

Current ADT: 4,880 (*)

Design ADT: 16,400 vehicles/day (**) 16,400 vehicles/day (**)

Controlled Access No

Thoroughfare Plan Status: Minor Thoroughfare

Other Information: There are no sidewalks along Mills Rd that service this property.

Notes: (*) 2016 NCDOT count adjusted for a 2% annual growth rate

(**) Traffic volume based an operating Level of Service D for existing geometric conditions

ADT – Average Daily Traffic volume

Transportation Improvement Program Status: n/a

Trips generated by proposed use/change

Current Zoning: 96 -vehicle trips/day (*) Proposed Zoning: 144 -vehicle trips/day (*)

Estimated Net Change: increase of 48 vehicle trips/day (assumes full-build out)

(* - These volumes are estimated and based on an average of the possible uses permitted by the current and proposed zoning.)

Impact on Existing Roads

The overall estimated trips presented above are distributed based on current traffic patterns. The estimated ADTs on Mills Rd are as follows:

1.) Mills Rd, East of Site (30%): "No build" ADT of 4,880

Estimated ADT with Proposed Zoning (full build) – 4,923 Estimated ADT with Current Zoning (full build) – 4,909

Net ADT change = 14 (<1% increase)

COG-#1110940-v1-Rezonings Starting June 2019

Attachment Number 1 Page 4 of 10 Item #5

Case No: 19-11 Applicant: BMS Builders, LLC

2.) Mills Rd, West of Site (70%): "No build" ADT of 4,880

Estimated ADT with Proposed Zoning (full build) – 4,981 Estimated ADT with Current Zoning (full build) – 4,947

Net ADT change = 34 (<1% increase)

Staff Findings/Recommendations

Based on possible uses permitted by the requested rezoning, the proposed rezoning classification could generate 144 trips to and from the site on Mills Rd, which is a net increase of 48 additional trips per day.

During the review process, measures to mitigate the traffic will be determined.

COG-#1110940-v1-Rezonings_Starting_June_2019

Attachment Number 1 Page 5 of 10 Item #5

EXISTING ZONING

RA DISTRICT (County's Jurisdiction)

(Per zoning permit and by-right - subject to standards)

SELECT USES

Bed and breakfast inn

Family Care Home

Halfway House

Mobile home on individual lot

Mobile home park (5 or less units per park)

Single-family dwelling

Civic, social, and fraternal associations

Private campground and RV Park

Race Track Operation

Riding Academy

Blacksmith

Shooting Range, Outside

Kennels or Pet Grooming

Taxidermist

Welding Shop

Convenience Store

Service Station, Gasoline Sales

Airport or Air Transportation Facility

Landfill, Construction and Demolition

Salvage Yards, Auto Parts

Animal Shelter

Turkey Shoots

Private club or recreational center

Swim and tennis club

Church

Day care center

Nursing home

Retreat or conference center

PROPOSED ZONING

R9S (Residential-Single-Family)

Permitted Uses

- (1) General:
- a. Accessory use or building
- c. On-premise signs per Article N
- (2) Residential:
- a. Single-family dwelling
- f. Residential cluster development per Article M
- k. Family care home (see also section 9-4-103)
- q. Room renting
- (3) Home Occupations (see all categories):*None

Attachment Number 1 Page 6 of 10 Item #5

- (4) Governmental:
- b. City of Greenville municipal government building or use (see also section 9-4-103)
- (5) Agricultural/Mining:
- a. Farming; agriculture, horticulture, forestry (see also section 9-4-103)
- (6) Recreational/Entertainment:
- f. Public park or recreational facility
- g. Private noncommercial park or recreational facility
- (7) Office/Financial/Medical:* None
- (8) Services:
- o. Church or place of worship (see also section 9-4-103)
- (9) Repair:* None
- (10) Retail Trade:* None
- (11) Wholesale/Rental/Vehicle-Mobile Home Trade:* None
- (12) Construction:
- c. Construction office; temporary, including modular office (see also section 9-4-103)
- (13) Transportation:* None
- (14) Manufacturing/Warehousing: * None
- (15) Other Activities (not otherwise listed all categories):* None

R9S (Residential-Single-Family) Special Uses

- (1) General:* None
- (2) Residential:* None
- (3) Home Occupations (see all categories):
- b. Home occupation; excluding barber and beauty shops
- c. Home occupation; excluding manicure, pedicure or facial salon
- (4) Governmental:
- a. Public utility building or use
- (5) Agricultural/Mining:* None
- (6) Recreational/Entertainment:
- a. Golf course; regulation
- c.(1). Tennis club; indoor and outdoor facilities
- (7) Office/Financial/Medical:* None

Attachment Number 1 Page 7 of 10 Item #5

- (8) Services:
- d. Cemetery
- g. School; junior and senior high (see also section 9-4-103)
- h. School; elementary (see also section 9-4-103)
- i. School; kindergarten or nursery (see also section 9-4-103)
- (9) Repair:* None
- (10) Retail Trade:* None
- (11) Wholesale/Rental/Vehicle-Mobile Home Trade:* None
- (12) Construction:* None
- (13) Transportation:* None
- (14) Manufacturing/Warehousing: * None
- (15) Other Activities (not otherwise listed all categories):* None

Attachment Number 1 Page 8 of 10 Item #5

BUFFERYARD SETBACK AND VEGETATION SCREENING CHART

For Illustrative Purposes Only

Bufferyard Requirments: Match proposed land use with adjacent permitted land use or adjacent vacant zone/nonconforming use to determine applicable bufferyard.

built yard requirments. Match proposed land use with adjacent permitted land use of adjacent vacant zone/noncomorning use to determine applicable to						phoable balleryara.		
PROPOSED LAND USE CLASS (#)	ADJACENT PERMITTED LAND USE CLASS (#)				ADJACENT VACANT ZONE OR NONCONFORMING USE		PUBLIC/PRIVATE STREETS OR R.R.	
	Single-Family Residential (1)	I light Commercial I Commercial Light I					Non-Residential (3) - (5)	
Multi-Family Development (2)	С	В	В	В	В	С	В	Α
Office/Institutional, Light Commercial, Service (3)	D	D	В	В	В	D	В	А
Heavy Commercial, Light Industry (4)	E	E	В	В	В	E	В	А
Heavy Industrial (5)	F	F	В	В	В	F	В	Α

Bufferyard A (street yard)					
Lot Size	Width	For every 100 linear feet			
Less than 25,000 sq.ft.	4'	2 large street trees			
25,000 to 175,000 sq.ft.	6'	2 large street trees			
Over 175,000 sq.ft.	10'	2 large street trees			
Street trees may count toward the minimum acreage.					

Bufferyard B (no screen required)					
Lot Size	Width				
Less than 25,000 sq.ft.	4'				
25,000 to 175,000 sq.ft.	6'				
Over 175,000 sq.ft.	10'				

E	Bufferyard C (screen required)						
Width For every 100 linear feet							
10'	3 large evergreen trees 4 small evergreens 16 evergreen shrubs						

Where a fence or evergreen hedge (additional materials) is provided, the bufferyard width may be reduced to eight (8) feet.

	Banciyara B (Screen required)							
Width	For every 100 linear feet							
20'	4 large evergreen trees 6 small evergreens 16 evergreen shrubs							

Buffervard D (screen required)

Bufferyard width may be reduced by fifty (50%) percent if a fence, evergreen hedge (additional material) or earth berm is provided.

Bufferyard E (screen required)					
Width	For every 100 linear feet				
30'	6 large evergreen trees 8 small evergreens 26 evergreen shrubs				

Bufferyard width may be reduced by fifty (50%) percent if a fence, evergreen hedge (additional material) or earth berm is provided.

Width For every 100 linear feet 8 large evergreen trees 10 small evergreens 36 evergreen shrubs		Bufferyard F (screen required)						
50' 10 small evergreens	Width	For every 100 linear feet						
	50'	10 small evergreens						

Bufferyard width may be reduced by fifty (50%) percent if a fence, evergreen hedge (additional material) or earth berm is provided.

Parking Area: Thirty (30) inch high screen required for all parking areas located within fifty (50) feet of a street right-of-way.

Doc. # 692424

Attachment Number 1 Page 9 of 10 Item #5

R	RESIDENTIAL DI	ENSITY CHART		
Density Level	Future Land Use and Character Type	Applicable Zoning District(s)	Units per Acre***	
	Uptown Edge (UE)	CDF and CD*	17 units per acre	
	Mixed Use, High Intensity	OR	17 units per acre	
High	(MUHI)	R6	17 units per acre	
	Residential, High Density	R6	17 units per acre	
	(HDR)	R6MH	17 units per acre	
	Medical-Transition (MT)	MR	17 units per acre	
		OR	17 units per acre	
	Mixed Use (MU)	R6	17 units per acre	
I Cala da		R6A	9 units per acre	
High to Medium	Uptown Neighborhood (UN)	R6S	7 units per acre	
	Traditional Neighborhood,	R6	17 units per acre	
	Medium-High Density (TNMH)	R6A	9 units per acre	
		R6S	7 units per acre	
	Traditional Neighborhood, Low-	R9	6 units per acre	
Medium to Low	Medium Density (TNLM)	R9S	5 units per acre	
		R15S	3 units per acre	
		R9S	5 units per acre	
	Residential, Low-Medium	R15S	3 units per acre	
	Density (LMHR)	RA20	4 units per acre	
		MRS	4 units per acre	

^{*} The residential density of the CD zoning district is based on the size of the mechanically conditioned floor area. See Section 9-4-153 in the City Code for development standards.

Attachment Number 1 Page 10 of 10 Item #5

^{***} Maximim allowable density in the respective zoning district.



City of Greenville, North Carolina

Meeting Date: 7/16/2019 Time: 6:00 PM

Title of Item:

Ordinance requested by Gregory Buck Welch Legacy, LLC to rezone a total of 65.9676 acres located near the intersection of NC Highway 33 West and Roosevelt Spain Road from RR (Rural Residential – Pitt County's Jurisdiction) to R6MH (Residential-Mobile Home).

Explanation:

Abstract: The City has received a request by Gregory Buck Welch Legacy, LLC to rezone a total of 65.9676 acres located near the intersection of NC Highway 33 West and Roosevelt Spain Road from RR (Rural Residential – Pitt County's Jurisdiction) to R6MH (Residential-Mobile Home).

*Since this property is located in Pitt County's Jurisdiction, an annexation petition has been submitted and will be considered by City Council at the same meeting as this rezoning request.

Required Notices:

Planning and Zoning meeting notice (property owner and adjoining property owner letter) mailed on July 1, 2019.

On-site sign(s) posted on July 1, 20199.

City Council public hearing notice (property owner and adjoining property owner letter) mailed - N/A at this time.

Public hearing legal advertisement published - N/A at this time.

Comprehensive Plan:

The Future Land Use and Character Map recommends commercial (c) at the intersection of NC Highway 33 West and Martin Luther King, Jr. Highway, transitioning to the west to traditional neighborhood, medium-high density (TNLM) then traditional neighborhood, low-medium density (TNLM). Further, potential conservation/open space (PCOS) is recommended along Parkers Creek.

Traditional Neighborhood, Medium-High Density

Primarily residential area featuring a mix of higher density housing types ranging from multi-family, townhomes, and small-lot single-family detached. They are typically located within a walkable distance to a neighborhood activity center. Traditional neighborhoods should have a walkable street network of small blocks, a defined center and edges, and connections to surrounding development.

Intent:

- Provide streetscape features such as sidewalks, street trees, and lighting
- Allow neighborhood-scale commercial or mixed use centers at key intersections within neighborhoods

Primary uses:

Multi-family residential

Single-family residential attached (townhomes) and detached (small-lot)

Secondary uses:

Institutional (neighborhood scale)

Traditional Neighborhood, Low-Medium Density

Residential area with a mix of housing types on small lots with a single-family neighborhood appearance. Traditional neighborhoods should have a walkable street network of small blocks, a defined center and edges, and connections to surrounding development.

Intent:

- Provide streetscape features such as sidewalks, street trees, and lighting
- Introduce neighborhood-scale commercial centers at key intersections

Primary uses:

Single-family residential

Two-family residential

Attached residential (townhomes)

Secondary uses:

Multi-family residential

Small-scale Institutional/Civic (churches and school)

Potential Conservation/Open Space

Potential conservation/open space land is typically located in areas that contain existing parkland, needed land buffers, exhibit potential for flooding, or are deemed inappropriate for development due to physical or environmental barriers. Some land within this area may not contain barriers to development, or there may be reasonable mitigation. Site analysis is needed to determine development capabilities in these areas.

The Future Land Use and Character Map identifies certain areas as potential conservation/open space. Much of this area is designated based upon data on flood-prone land and environmental constraints that may not correspond precisely with conditions on the ground. Seeing an area designated this way is the beginning of a conversation. When considering rezoning requests or other development proposals, some areas classified as potential conservation/open space may be determined not to contain anticipated limitations on development, or that existing concerns can reasonably be mitigated. In such cases, the future preferred land use should be based on adjacent Land Use and Character designations, contextual considerations, and the general policies of the comprehensive plan.

Intent:

- Conserve environmentally-sensitive land
- Buffer incompatible land uses with open space
- Provide open space network through the city for recreation
- Conservation/open space buffers adjacent to industrial development should be maintained at a width based on the type of industry and its potential to create compatibility problems
- Greenways and greenway connectors should be maintained to be consistent with the Greenway Plan.

Thoroughfare/Traffic Report Summary (PWD - Engineering Division):

The request is for three (3) existing mobile home parks and is in conjunction with an annexation request. Since no increase in density is anticipated, a traffic volume report was not generated.

History/Background:

The property is located in Pitt County's Jurisdiction.

Present Land Use:

Three (3) mobile home parks:

Water/Sewer:

These properties are currently served by septic tanks and private water wells. Sanitary sewer is available at Belvoir Elementary School. Water is available in the rights-of-way of Roosevelt Spain Road and Highway 33 West.

Historic Sites:

There are no known effects on historic sites.

Environmental Conditions/Constraints:

The property is located in the Parkers Creek/Johnson Mill Run Watershed. If stormwater rules apply, 10-year detention would be required.

The subject properties were not included in the Watershed Master Plan study area and are not located in a Special Flood Hazard Area.

Surrounding Land Uses and Zoning:

Tract 1

North: RR- Farmland South: RR- Farmland East: RR- Farmland

West: RR- One (1) single-family residence

Tract 2

North: RR- Farmland

South: RR - Farmland and two (2) single-family residences

East: RR - Gregory Buck Welch Legacy, LLC Rezoning (Tract 3), two (2)

single-family residences and Belvoir Elementary School

West: RR- Farmland

Tract 3

North: RR - Farmland and one (1) single-family residence South: RR - Farmland and one (1) single-family residence

East: RR - Farmland

West: RR- Gregory Buck Welch Legacy, LLC Rezoning (Tract 2)

Anticipated Density:

No change in use is expected.

Fiscal Note: No cost to the City.

Recommendation: In staff's opinion, the request is <u>in compliance</u> with Horizons 2026: Greenville's

Community Plan and the Future Land Use and Character Plan Map. Therefore,

staff recommends approval.

<u>"In compliance</u> with the comprehensive plan" should be construed as meaning the requested zoning is (i) either specifically recommended in the text of the Horizons Plan (or addendum to the plan) or is predominantly or completely surrounded by the same or compatible and desirable zoning and (ii) promotes the desired urban form. The requested district is considered desirable and in the public interest, and staff recommends approval of the requested rezoning.

If the Planning and Zoning Commission determines to recommend approval of the request, in order to comply with statutory requirements, it is recommended that the motion be as follows:

"Motion to recommend approval of the proposed rezoning, to advise that it is consistent with the comprehensive plan and other applicable plans, and to adopt the staff report which addresses plan consistency and other matters."

If the Planning and Zoning Commission determines to recommend denial of the request, in order to comply with statutory requirements, it is recommended that the motion be as follows:

"Motion to recommend denial of the proposed rezoning, to advise that, although the proposed amendment is consistent with the comprehensive plan, there is a more appropriate zoning classification, and to adopt the staff report which addresses plan consistency."

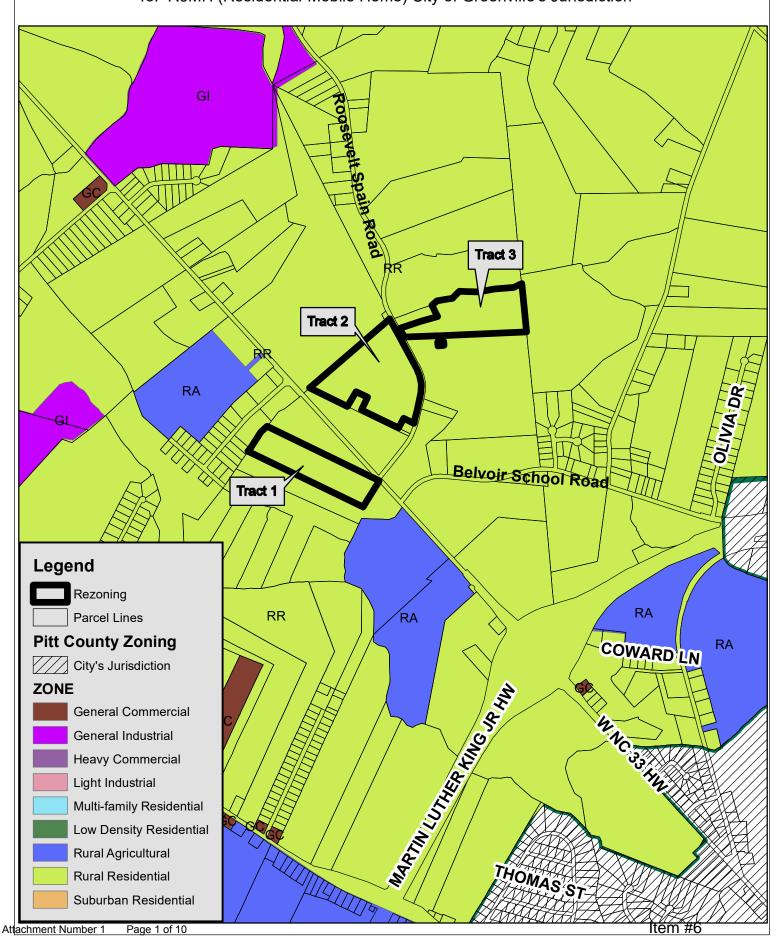
Note: In addition to the other criteria, the Planning and Zoning Commission and City Council shall consider the entire range of permitted and special uses for the existing and proposed zoning districts as listed under Title 9, Chapter 4, Article D of the Greenville City Code.

ATTACHMENTS:

Attachments

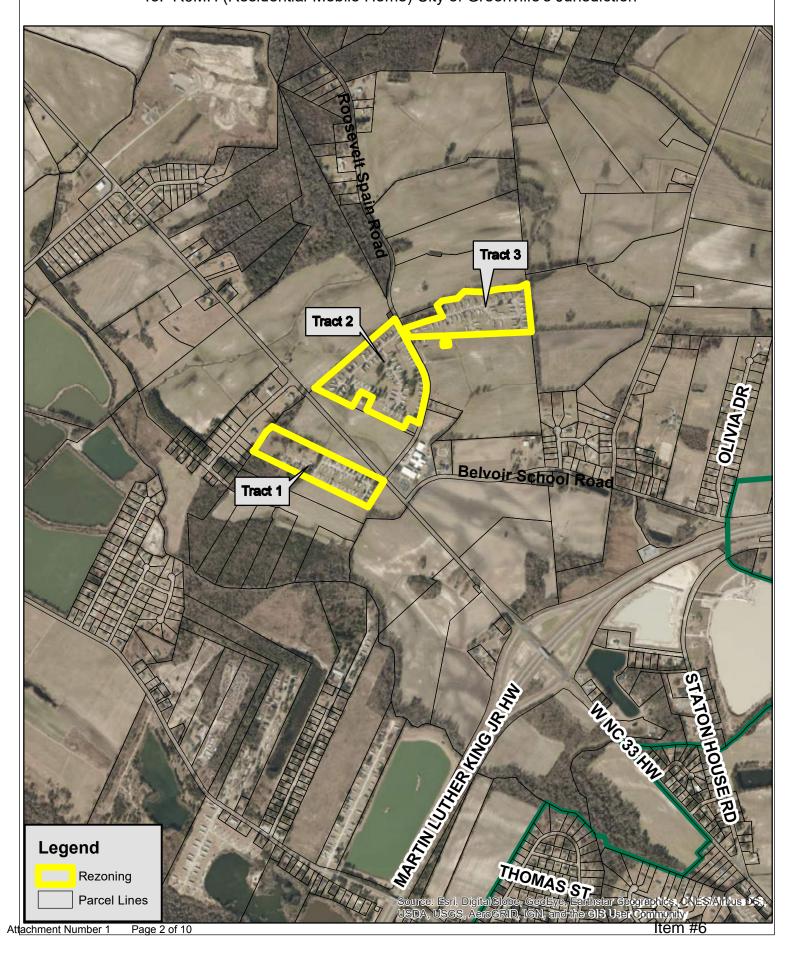
Gregory Buck Welch Legacy, LLC Total Acres: 65.9676

From: RR (Rural Residential) Pitt County's Jurisdiction
To: R6MH (Residential-Mobile Home) City of Greenville's Jurisdiction



Gregory Buck Welch Legacy, LLC Total Acres: 65.9676

From: RR (Rural Residential) Pitt County's Jurisdiction
To: R6MH (Residential-Mobile Home) City of Greenville's Jurisdiction



EXISTING ZONING

<u>RR Rural Residential District</u> (County's Jurisdiction) (Per zoning permit and by-right - subject to standards)

SELECT USES

Bed and breakfast inn
Family Care Home
Mobile home on individual lot
Mobile home park (5 or less units per park)
Multi-family (5 or less units)
Single-family dwelling
Civic, social, and fraternal associations
Riding Academy
Animal Shelter

Attachment Number 1 Page 6 of 10 Item #6

	R6MH (RESIDENTIAL-MOBILE HOME) - PERMITTED USES						
(1) General							
a.	Accessory use or building						
C.	On-premise signs per Article N						
(2) Residenti	al						
a.	Single-family dwelling						
b.	Two-family attached dwelling (duplex)						
C.	Multi-family development per Article I						
g.	Mobile home (see also section 9-4-103)						
h.	Mobile home park						
k.	Family care homes (see also 9-4-103)						
q.	Room renting						
(3) Home Oc	cupations - None						
(4) Governm	ental						
	City of Greenville municipal government building or use (see also section 9-4-103)						
(5) Agricultui							
	Farming; agricultural, horticulture, forestry (see also section 9-4-103)						
	Beekeeping; minor use (see also section 9-4-103)						
	nal/Entertainment						
	Public park or recreational facility						
	Private noncommercial park or recreational facility						
	nancial/Medical - None						
(8) Services							
	Church or place of worship (see also section 9-4-103)						
(9) Repair - N							
(10) Retail Tr							
	ale/Rental/Vehicle-Mobile Home Trade - None						
(12) Constru							
C.	Construction office; temporary, including modular office (see also section 9-4-103)						
(13) Transpo	rtation - None						
(14) Manufac	cturing/Warehousing - None						
	ctivities (not otherwise listed - all categories) - None						
	R6MH (RESIDENTIAL-MOBILE HOME) - SPECIAL USES						
(1) General -	None						
(2) Residenti	al - None						
(3) Home Oc	(3) Home Occupations						
a.	a. Home occupation; not otherwise listed						
(4) Governm	(4) Governmental						
a. Public utility building or use							
(5) Agricultural/Mining - None							
(6) Recreational/Entertainment - None							
(7) Office/Fir	(7) Office/Financial/Medical - None						
(8) Services							
a.	a. Child day care facilities						
b.	Adult day care facilities						
d.	d. Cemetery						

Attachment Number 1 Page 7 of 10 Item #6

(9) Repair - None			
(10) Retail Trade - None			
(11) Wholesale/Rental/Vehicle-Mobile Home Trade - None			
(12) Construction - None			
(13) Transportation - None			
(14) Manufacturing/Warehousing - None			
(15) Other Activities (not otherwise listed - all categories) - None			

Attachment Number 1 Page 8 of 10 Item #6

BUFFERYARD SETBACK AND VEGETATION SCREENING CHART

For Illustrative Purposes Only

Bufferyard Requirments: Match proposed land use with adjacent permitted land use or adjacent vacant zone/nonconforming use to determine applicable bufferyard.

built yard requirments. Match proposed land use with adjacent permitted land use of adjacent vacant zone/noncomorning use to determine applicable to						phoable balleryara.		
PROPOSED LAND USE CLASS (#)	ADJACENT PERMITTED LAND USE CLASS (#)				ADJACENT VACANT ZONE OR NONCONFORMING USE		PUBLIC/PRIVATE STREETS OR R.R.	
	Single-Family Residential (1)	I light Commercial I Commercial Light I					Non-Residential (3) - (5)	
Multi-Family Development (2)	С	В	В	В	В	С	В	Α
Office/Institutional, Light Commercial, Service (3)	D	D	В	В	В	D	В	А
Heavy Commercial, Light Industry (4)	E	E	В	В	В	E	В	А
Heavy Industrial (5)	F	F	В	В	В	F	В	Α

Bufferyard A (street yard)					
Lot Size Width For every 100 linear feet					
Less than 25,000 sq.ft.	4'	2 large street trees			
25,000 to 175,000 sq.ft.	6'	2 large street trees			
Over 175,000 sq.ft. 10' 2 large street trees					
Street trees may count toward the minimum acreage.					

Bufferyard B (no screen required)			
Lot Size	Width		
Less than 25,000 sq.ft.	4'		
25,000 to 175,000 sq.ft.	6'		
Over 175,000 sq.ft.	10'		

Bufferyard C (screen required)				
Width	For every 100 linear feet			
10'	3 large evergreen trees 4 small evergreens 16 evergreen shrubs			

Where a fence or evergreen hedge (additional materials) is provided, the bufferyard width may be reduced to eight (8) feet.

Bufferyard D (screen required)			
Width	For every 100 linear feet		
20'	4 large evergreen trees 6 small evergreens 16 evergreen shrubs		

Bufferyard width may be reduced by fifty (50%) percent if a fence, evergreen hedge (additional material) or earth berm is provided.

Bufferyard E (screen required)				
Width	For every 100 linear feet			
30'	6 large evergreen trees 8 small evergreens 26 evergreen shrubs			

Bufferyard width may be reduced by fifty (50%) percent if a fence, evergreen hedge (additional material) or earth berm is provided.

Bufferyard F (screen required)				
Width	For every 100 linear feet			
50'	8 large evergreen trees 10 small evergreens 36 evergreen shrubs			

Bufferyard width may be reduced by fifty (50%) percent if a fence, evergreen hedge (additional material) or earth berm is provided.

Parking Area: Thirty (30) inch high screen required for all parking areas located within fifty (50) feet of a street right-of-way.

Doc. # 692424

Attachment Number 1 Page 9 of 10 Item #6

RESIDENTIAL DENSITY CHART					
Density Level	Future Land Use and Character Type	Applicable Zoning District(s)	Units per Acre***		
High	Uptown Edge (UE)	CDF and CD*	17 units per acre		
	Mixed Use, High Intensity (MUHI)	OR	17 units per acre		
		R6	17 units per acre		
	Residential, High Density	R6	17 units per acre		
	(HDR)	R6MH	17 units per acre		
	Medical-Transition (MT)	MR	17 units per acre		
	Mixed Use (MU)	OR	17 units per acre		
		R6	17 units per acre		
I Cala da		R6A	9 units per acre		
High to Medium	Uptown Neighborhood (UN)	R6S	7 units per acre		
	Traditional Neighborhood, Medium-High Density (TNMH)	R6	17 units per acre		
		R6A	9 units per acre		
		R6S	7 units per acre		
Medium to Low	Traditional Neighborhood, Low- Medium Density (TNLM)	R9	6 units per acre		
		R9S	5 units per acre		
		R15S	3 units per acre		
	Residential, Low-Medium Density (LMHR)	R9S	5 units per acre		
		R15S	3 units per acre		
		RA20	4 units per acre		
		MRS	4 units per acre		

^{*} The residential density of the CD zoning district is based on the size of the mechanically conditioned floor area. See Section 9-4-153 in the City Code for development standards.

Attachment Number 1 Page 10 of 10 Item #6

^{***} Maximim allowable density in the respective zoning district.



City of Greenville, North Carolina

Meeting Date: 7/16/2019 Time: 6:00 PM

<u>Title of Item:</u> Request received for a preliminary subdivision plat from Buddy Lyons – LeoTerra

Development, Incorporated. The subject property is within close proximity to your property. The proposed preliminary subdivision plat entitled, "Carter Ridge", is located along the western right-of-way of B's Barbeque Road and between West 5th Street and MacGregor Downs Road and is further identified as being tax parcel number 10084.

The proposed plat consists of 324 lots totaling 127.58+/- acres.

Explanation: The purpose of this preliminary plat is to create 322 single-family lots and two

(2) lots (17.75+/- acres) for multi-family development. The proposed plat also

establishes the street pattern, utilities extensions, drainage and stormwater features that will serve the future development.

The property is zoned R6 (Residential) and R9S (Residential-Single-family).

The public hearing for this preliminary plat request was advertised in **The Daily**

Reflector on July 7 and 14, 2019.

Fiscal Note: There will be no costs to the City of Greenville associated with this subdivision

other than routine costs to provide public services.

Recommendation: Staff is attempting to keep the item on the agenda but there are still some issues

to be resolved. Staff hopes to have a recommendation at the meeting when all

the issues have been addressed.

ATTACHMENTS:

Plat

