

Agenda

Planning and Zoning Commission

September 17, 2013 6:30 PM Council Chambers, City Hall, 200 W. Fifth Street

Assistive listening devices are available upon request for meetings held in the Council Chambers. If an interpreter is needed for deaf or hearing impaired citizens, please call 252-329-4422 (voice) or 252-329-4060 (TDD) no later than two business days prior to the meeting.

- I. CALL MEETING TO ORDER -
- II. INVOCATION Jerry Weitz
- III. ROLL CALL
- IV. APPROVAL OF MINUTES August 20, 2013
- V. NEW BUSINESS

REZONINGS

- 1. Ordinance requested by Collice C. Moore and POHL Partnership to rezone 25.2285 acres located near the southeast corner of the intersection of Old Creek Road and North Creek Drive from RA20 (Residential-Agricultural), RR (Rural Residential - Pitt County's Jurisdiction) and I (Industry) to IU (Unoffensive Industry) and O (Office).
- 2. Ordinance requested by Kenneth M. Lloyd, Sr. to rezone 0.6522 acres located at the southwest corner of the intersection of Farmville Boulevard (Tenth Street Connector) and Manhattan Avenue from R6 (Residential [High Density Multi-family]) to CH (Heavy Commercial).
- 3. Ordinance requested by Michael Glenn to rezone 0.50 acres located at the northwest corner of the intersection of West 9th Street and Ficklen Street from IU (Unoffensive Industry) and CDF (Downtown Commercial Fringe) to CD (Downtown Commercial).
- 4. Ordinance requested by Stow Management, Incorporated to rezone 8.322 acres located at northeast corner of the intersection of Staton House Road and Greenpark Drive from IU (Unoffensive Industry) to CH (Heavy Commercial).

OTHER

- 5. Ordinance requested by Collice Moore to extend the City of Greenville's Extraterritorial Jurisdiction (ETJ) in the North Creek Commercial Park area.
- 6. Stormwater Detention Ordinance

VI. <u>ADJOURN</u>

DRAFT OF MINUTES PROPOSED FOR ADOPTION BY THE GREENVILLE PLANNING AND ZONING COMMISSION

August 20, 2013

The Greenville Planning and Zoning Commission met on the above date at 6:30 p.m. in the Council Chambers of City Hall.

Ms Shelley Basnight -	-Chair-*
Mr. Tony Parker - *	Ms. Chris Darden – *
Mr. Terry King – *	Ms. Ann Bellis – *
Ms. Linda Rich -*	Mr. Brian Smith - X
Mr. Doug Schrade - X	Mr. Jerry Weitz -*
Ms. Wanda Harrington-X	Mr. Torico Griffin -*
Dr. Kevin Burton- X	

The members present are denoted by an * and the members absent are denoted by an X.

VOTING MEMBERS: King, Parker, Bellis, Darden, Smith, Griffin, Rich, Weitz

<u>PLANNING STAFF</u>: Merrill Flood, Community Development Director, Chantae Gooby, Planner II, Michael Dail, Planner II and Elizabeth Blount, Staff Support Specialist II.

<u>OTHERS PRESENT</u>: Dave Holec, City Attorney, and Jonathan Edwards, Communications Technician.

<u>MINUTES</u>: Motion was made by Mr. Smith, seconded by Ms. Bellis, to accept the June 18, 2013 minutes as presented. Motion carried unanimously.

<u>NEW BUSINESS</u> REZONINGS

ORDINANCE REQUESTED BY CARL DARDEN, AGENT, TO REZONE 0.81 ACRES LOCATED ALONG THE NORTHERN RIGHT-OF-WAY OF STANTONSBURG ROAD AND 500+/- FEET EAST OF THE INTERSECTION OF STANTONSBURG ROAD AND ALLEN ROAD FROM MEDICAL-RESIDENTIAL (MR) TO MEDICAL-OFFICE (MO).APPROVED

Ms. Chantae Gooby, Planner II, delineated the property. The property is located in the northwest quadrant of the city specifically located along Stantonsburg Road. The request involves two separate parcels under common ownership. The property currently has a single family residence and a vacant lot. The proposed rezoning classification could generate a net increase of 196 additional trips per day. Under the current zoning (MR), staff would anticipate the site to yield no more than 13 multi-family units (1, 2 and 3 bedrooms). Under the proposed zoning (MO), staff would anticipate the site to yield 7,762 square feet of medical office space. The Future Land Use Plan Map recommends office/institutional/multi-family (OIMF) at the northeast corner

of the intersection of Stantonsburg Road and Allen Road. In staff's opinion, the request is in compliance with <u>Horizons: Greenville's Community Plan</u>, the Future Land Use Plan Map, and the <u>Medical District Land Use Plan Update</u>.

Chairwoman Basnight opened the public hearing.

Mr. Carl Darden, representative for applicant, spoke in favor of the petition. He stated that the request is in compliance with the Future Land Use Plan.

No one spoke in opposition.

Chairwoman Basnight closed the public hearing and opened for board discussion.

Motion made by Mr. Parker, seconded by Mr. Smith, to recommend approval of the proposed amendment to advise that it is consistent with the Comprehensive Plan and other applicable plans, and to adopt the staff report which addresses plan consistency and other matters. Motion passed unanimously.

TEXT AMENDMENT

ORDINANCE TO AMEND THE ZONING ORDINANCE BY ADDING REAR YARD PARKING STANDARDS SPECIFIC TO THE UNIVERSITY NEIGHBORHOOD REVITALIZATION INITIATIVE (UNRI) OVERLAY DISTRICT.

Mr. Merrill Flood, Director of Community Development, provided the history of the University Neighborhood Revitalization Initiative (UNRI) Overlay District and its purpose. The group made a recommendation for on street parking and to create standards for rear yard parking. The on street parking was adopted by City Council on June 13, 2103. The committee recommended the following for rear yard parking: rear yard parking being permitted on an approved surface, screened properly and limited to four vehicles per lot with several exemptions to the ordinance. The screening was modified to include screening requirements only if more than one vehicle is parked in the rear. Staff had not had the opportunity to draft the language for the ordinance to encompass the recommendation of the committee since the meeting was during the same time as the Planning and Zoning meeting. Mr. Flood stated that normally the board would table the item and allow staff to develop the amendment but that it is at the discretion of the board.

Mr. Schrade asked if the staff's opinion was to table the item.

Mr. Flood stated that tabling the item would be appropriate.

Mr. Maxwell stated that the ordinance does not clearly state the amount of back yard to be used for parking and who will monitor the screening vegetation. A lot of details in the ordinance are left for interpretation.

Mr. Flood stated that the limiting factor is four vehicles on an approved surface. The zoning ordinance already requires the replacement of vegetation if it dies.

Ms Bellis asked if one car is allowed and another car is added to a residence does the owners automatically have to install a fence.

Mr. Flood stated that a six foot fence can be installed or shrubbery if the vehicles are at the property on a regular use; not just for a guest.

Ms Bellis asked how a guest is defined.

Mr. Flood stated that it would be above the normal use and it would require interpretation of the ordinance and investigation.

Ms Bellis asked if the on street parking is just for residents.

Mr. Flood stated yes and the on street parking has been approved by City Council.

Ms Bellis asked how many on street parking permits per residence.

Mr. Flood stated three parking spaces on site and parking permits are limited to three per dwelling on the street.

Ms Bellis asked if sanitation and rescue have complained about parking on both sides of the street.

Mr. Flood stated that sanitation and rescue were part of the review process and they found that they can provide service with parking on both sides of the street.

Ms Bellis asked how many in the back would be allowed for duplexes.

Mr. Flood stated that duplexes are allowed to have four parking spaces and the current ordinance does not restrict the number of vehicles in the back yard but the new ordinance will have a limit of four vehicles per lot.

Ms Bellis asked about driveways.

Mr. Flood stated that driveways will be used in the computation of available parking area.

Ms Bellis asked the maximum number allowed per lot.

Mr. Flood stated four vehicles per lot.

Mr. Parker asked is the maximum number including the driveway.

Mr. Flood stated four total.

Mr. Parker asked the maximum number of parking for a triplex.

Mr. Flood stated that staff would need to evaluate triplexes.

Mr. Maxwell stated that the approved surfaces should consider run offs to adjoining properties.

Mr. Flood stated that the proper drainage would be covered by the manual standard design and details for residential areas which is addressed by public works.

Mr. Parker asked if the parking for UNRI could set precedence for the rest of the city.

Mr. Flood stated that citizens can make a request to expand a regulation to fit a specific area but the presented recommendations only apply to the overlay district.

Mr. Maxwell asked how the recommendations would affect existing rear yard parking.

Mr. Flood stated that the existing areas will have to conform but they will be given a period of time to bring the area up to compliance.

Mr. Parker asked about enforcement of rear yard parking.

Mr. Flood stated code enforcement and zoning will enforce the ordinance.

Mr. Maxwell asked about the plans to inform the neighborhood about the recommendations.

Mr. Flood stated that a public education campaign would be scheduled after City Council approves the recommendations.

Ms Bellis asked if the rear yard parking enforcement was affiliated with the additional code enforcement officers.

Mr. Flood stated that the Police Department is looking at the area for increased on street parking. Existing Parking Enforcement are working on the committee to determine any additional needs for enforcement of the new requirements.

Ms Bellis asked about the enforcement for Friday and Saturday nights.

Mr. Flood stated that on-street regulations that were adopted by City Council are from 8 am to 5 pm. Issues after 5 pm will be handled through the normal traffic enforcement of the Police Department.

Mr. Parker asked if an owner is having a party every weekend would the attendees be considered guests.

Mr. Flood stated that the attendees would be considered guests just as any normal situation with a party at a home and violations would be enforced by the proper channels.

Mr. Weitz asked what code section the recommendations would be in for the City Code.

Mr. Flood stated the recommendations would be in Title 9 of the Zoning Ordinance.

Mr. Weitz asked did the public provide any comments during the public input meeting.

Mr. Flood stated that approximately thirty people attended and most of the comments centered around on street parking and parking near parks. Only a couple of comments were about parking in the rear yard.

Mr. Weitz asked if there was a written record of the public input meeting.

Mr. Flood stated that Public Works may have a summary of comments but the meeting was not a public hearing.

Mr. Weitz stated that it would be advantageous for the Planning and Zoning Commission to receive a copy.

Mr. Flood stated that there was a summary of comments in the May UNRI meeting that the Commission can receive.

Mr. Weitz asked were the Comprehensive Plans regarding the Historic District considered in the staff report of compliance to the plan.

Mr. Flood stated that staff did consider the Historic District of the Comprehensive Plan. The Historic Preservation Commission is currently doing a rewrite of the design guidelines and has had extensive discussion concerning the recommendations.

Mr. Parker asked if there were any existing rear yard parking regulations for the Historic District.

Mr. Flood stated that the rear yard parking is at the discretion of the HPC and the statement is very general and states that parking should not take away from the quality of the home. The Design Review Committee and the HPC are working closely to review it whenever issues come up.

Mr. Maxwell asked if the HPC had a guideline about the height of fences around the back yard.

Mr. Flood stated yes but in the case of where the two regulations cross then the more restrictive standard will apply; hence, the variation of the screening.

Mr. Weitz asked was the University Neighborhood Plan considered in the consistency.

Mr. Flood stated that the University Neighborhood plan did not speak specifically about parking.

Mr. Weitz stated that the plan does mention drainage impact and a study showed that 1/3 of the residents did experience draining problems. The recommendations will require additional code enforcement and possible additional drainage and run-off problems which will cause a fiscal impact.

Mr. Flood stated that the recommendations have been shared with the City's review agencies.

Chairwoman Basnight asked would Public Works review the plans when an owner wanted to fix their back yard for parking.

Mr. Flood stated yes.

Mr. Parker asked if the ordinance could state that impervious surfaces were unacceptable.

Mr. Flood stated the ordinance creates impervious covering for parking and the UNRI was focusing on not having bare earth parking.

Ms Bellis asked if a permit would be required to fix a back yard for parking.

Mr. Flood stated yes for a driveway; otherwise, a zoning compliance which is a form of a permit would be required.

Mr. Parker asked if the rear yard parking would be part of the driveway permit or part of zoning compliance.

Mr. Flood stated if the owner is not doing any work to the driveway then a zoning compliance would be issued. If they get a driveway permit, the owner would probably be issued both since the regulations are new. Currently there are no standards for rear yard parking so the recommendations give oversight and review.

Mr. Weitz asked if the committee set a front yard limit.

Mr. Flood stated yes and the committee felt that four vehicles per lot on an approved surface was the limiting factor versus stating a percentage.

Mr. Weitz asked if the zoning ordinance defines parking spaces.

Mr. Flood stated that the standards for a parking space are located in the manual standard design details. The space must be able to house the entire vehicle on an approved surface.

Mr. Weitz asked about engineering addressing drainage for the parking.

Mr. Flood stated that when the overlay district was created that other agencies had to sign off and approve that the improvements were made.

Mr. Weitz asked if the Engineering Director was the final authority on the material used for the parking surface.

Mr. Flood stated Subsection G of the recommendations was written so that required improvement materials were utilized for rear yard parking.

Mr. Weitz stated that 9.4.244 of the City's code states that the Director of Engineering could approve what he or she wants concerning parking surfaces.

Mr. Flood stated that Subsection F of the recommendations gives more reliance on the ordinance to ensure approved surfaces are used.

Mr. Weitz stated that the parking regulations and the standards would prohibit the parking surfaces from meeting standards and further studies should take place; otherwise, a lot of variances will be needed.

Mr. Flood stated that parking is a system and had to be looked at in its entirety versus lot per lot. The size of lots in the neighborhood does have limiting factors but the committee decided that regulations for on street and onsite parking were needed due to the limiting factors of the neighborhood.

Mr. Weitz asked if a property had to have four vehicle spaces on their site or get a variance.

Mr. Flood stated no. If the property had four occupants, the property would have to have three onsite parking spaces if the structure met the other standards for four occupants.

Mr. Maxwell asked if the rear yard parking is constructed for four vehicles would the property owner also get 2 on street parking spaces.

Mr. Flood stated yes.

Ms Bellis asked if only four vehicles could be parked on the entire lot.

Mr. Flood stated it can only be a total of four vehicles per lot.

Mr. Parker asked if the recommendations would be brought back to the board as an ordinance.

Mr. Flood stated yes.

Attorney Holec informed the board if they wanted to continue the agenda item that no public hearing was necessary.

Motion made by Mr. Smith, seconded by Ms Harrington, to continue the zoning ordinance text amendment until the next meeting. Motion passed unanimously.

With no further business, motion made by Mr. Smith, seconded by Ms Harrington, to adjourn. Motion passed unanimously. Meeting adjourned at 7:16 p.m.

Respectfully Submitted,

Merrill Flood, Secretary to the Commission Director of Community Development Department



City of Greenville, North Carolina

Meeting Date: 9/17/2013 Time: 6:30 PM

Title of Item:	Ordinance requested by Collice C. Moore and POHL Partnership to rezone 25.2285 acres located near the southeast corner of the intersection of Old
	Creek Road and North Creek Drive from RA20 (Residential-Agricultural), RR
	(Rural Residential - Pitt County's Jurisdiction) and I (Industry) to IU
	(Unoffensive Industry) and O (Office).
	(Chonensive medistry) and O (Onnee).

Explanation:Abstract: The City has received a request from Collice C. Moore and POHL
Partnership to rezone 25.2285 acres located near the southeast corner of the
intersection of Old Creek Road and North Creek Drive from RA20 (Residential-
Agricultural), RR (Rural Residential - Pitt County's Jurisdiction) and I (Industry)
to IU (Unoffensive Industry) and O (Office).

** This rezoning request is in conjunction with a a request to extend the extraterritorial jurisdiction (ETJ).

Required Notices:

Planning and Zoning meeting notice (property owner and adjoining property owner letter) mailed on September 3, 2013. On-site sign(s) posted on September 3, 2013. City Council public hearing notice (property owner and adjoining property owner letter) mailed - N/A at this time. Public hearing legal advertisement published - N/A at this time.

Comprehensive Plan:

The subject site is located in Vision Area E.

Martin Luther King, Jr. Highway/Greenville Boulevard, between East 14th Street and North Memorial Drive, is considered a connector corridor. Connector corridors are anticipated to contain a variety of higher intensity activities and uses. Old Creek Road is considered a residential corridor. Along residential corridors, service and retail activities should be specifically restricted to the associated focus area and linear expansion should be prohibited.

There is a designated intermediate focus area at the intersection of Martin Luther King, Jr. Highway and Old Creek Road. These nodes typically contain 50,000 to 150,000 square feet of conditioned flood space.

The Future Land Use Plan Map recommends commercial (C) at the southwest corner of Martin Luther King, Jr. Highway and Old Creek Road transitioning to industrial (I) to the northeast and south with conservation/open space (COS) as a buffer to the interior very low density residential (VLDR).

The Future Land Use Map identifies certain areas for conservation/open space uses. The map is not meant to be dimensionally specific, and may not correspond precisely with conditions on the ground. When considering rezoning requests or other development proposals, some areas classified as conservation/open space may be determined not to contain anticipated development limitations. In such cases, the future preferred land use should be based on adjacent Land Use Plan designations, contextual considerations, and the general policies of the comprehensive plan.

The Comprehensive Plan specifically states "Growth and Development Goal Statement: Manage the physical development of Greenville to protect its resources and simultaneously promote responsible industrial and retail growth.

Industrial development should be located adjacent to and/or with direct access to major thoroughfares. Good neighbor industries will be permitted with proper buffering and environmental mitigation. Industries that produce excessive noise, pollution, vibrations, light or other public nuisances should not be located near residential areas.

Office/institutional/multi-family development should be used as a buffer between light industrial and commercial development and adjacent lower density residential land uses.

Adequate conservation/open space buffers should be provided between areas designated for residential development, as indicated on the future land use map, and any adjacent non-residential land use where a zone transition buffer, such as O to OR, is not a practical option.

Allow new heavy industrial development consistent with the future land use plan map.

Rezone additional parcels for industrial and commercial uses consistent with the future land use plan map. This will accommodate the future demand for additional industrial and commercial development in suitable areas.

Prohibit the development of any industry within the 100-year floodplain that may pose a risk to public health and safety. Such industries may include but not be limited to chemical refining and processing, petroleum refining and processing, and hazard material processing or storage facilities.

Thoroughfare/Traffic Report Summary (PWD- Engineering Division):

Based on the analysis comparing the existing zoning (1,043 daily trips) and requested rezoning, the proposed rezoning classification could generate 603 trips to and from the site on Old Creek Road, which is a net *decrease* of 440 trips per day. Since the traffic analysis for the requested rezoning indicates that the proposal would generate less traffic than the existing zoning, a traffic volume report was not generated.

History/Background:

The RA20-zoned portion of Tracts 1 and 2 were incorporated into the City's extra-territorial jurisdiction (ETJ) in 1972. The RR-zoned portion of Tracts 1 and 2 are currently located in Pitt County's Jurisdiction and are proposed to be incorporated in the City's ETJ in conjunction with this rezoning request. The RR zoning was established when Pitt County implemented zoning in 2003.

Tract 3 was rezoned to I (Industry) in April, 2013.

Present Land Use:

Vacant

Water/Sewer:

Water and sanitary sewer are located in the right-of-way of North Creek Drive.

Historic Sites:

There are no known effects on designated sites.

Environmental Conditions/Constraints:

Based on a preliminary revised flood study, the property is not impacted by the floodway of Moye's Run.

Surrounding Land Uses and Zoning:

North: RA20 - Agricultural South: IU - Vacant East: RA20 and RR: Agricultural and North Woods Subdivision (single-family) West: CH - Vacant, Gouras Dry Wall and Hardee and Cox Welding

Density Estimates:

Tracts 1 and 2

Under the current zoning (RA20 and RR), staff would anticipate the site to yield no more than 109 single-family lots.

	Under the proposed zoning (IU and O), the site could yield 241,769+/- square feet of warehouse/ mini-storage/industrial space.
	Tract 3
	Due to the size of the tract, it is undevelopable
	The anticipated build-out is 3-5 years.
Fiscal Note:	No cost to the City.
Recommendation:	In staff's opinion, the request is <u>in general compliance</u> with <u>Horizons:</u> <u>Greenville's Community Plan</u> and the Future Land Use Plan Map.
	"General compliance with the comprehensive plan" should be construed as meaning the requested rezoning is recognized as being located in a transition area and that the requested rezoning (i) is currently contiguous or is reasonably anticipated to be contiguous in the future to specifically recommended and desirable zoning of like type, character or compatibility, (ii) is complementary with objectives specifically recommended in the Horizons Plan, (iii) is not anticipated to create or have an unacceptable impact on adjacent area properties or travel ways, and (iv) preserves the desired urban form. It is recognized that in the absence of more detailed plans, subjective decisions must be made concerning the scale, dimension, configuration, and location of the requested zoning in the particular case. Staff is not recommending approval of the requested zoning; however, <u>staff does not have any specific objection</u> to the requested zoning.
	Note: In addition to the other criteria, the Planning and Zoning Commission and City Council shall consider the entire range of permitted and special uses for the existing and proposed districts as listed under Title 9, Chapter 4, Article D of the Greenville City Code.

Viewing Attachments Requires Adobe Acrobat. Click here to download.

Attachments / click to download

- **D** Location Map
- **D** <u>Survey</u>
- D Bufferyard and Vegetation Standards and Residential Density
- **D** <u>Traffic Memo</u>

EXISTING ZONING

RA20 (Residential-Agricultural) Permitted Uses

- (1) General:
- a. Accessory use or building
- c. On-premise signs per Article N
- (2) Residential:
- a. Single-family dwelling
- f. Residential cluster development per Article M
- k. Family care home (see also section 9-4-103)
- q. Room renting

(3) Home Occupations (see all categories):*None

(4) Governmental:

b. City of Greenville municipal government building or use (see also section 9-4-103)

(5) Agricultural/Mining:

- a. Farming; agriculture, horticulture, forestry (see also section 9-4-103)
- c. Wayside market for farm products produced on site
- e. Kennel (see also section 9-4-103)
- f. Stable; horse only (see also section 9-4-103)
- g. Stable; per definition (see also section 9-4-103)
- h. Animal boarding not otherwise listed; outside facility, as an accessory or principal use

(6) Recreational/ Entertainment:

- f. Public park or recreational facility
- g. Private noncommercial park or recreational facility
- (7) Office/ Financial/ Medical:* None
- (8) Services:
- o. Church or place of worship (see also section 9-4-103)

(9) Repair:* None

(10) Retail Trade:* None

(11) Wholesale/ Rental/ Vehicle- Mobile Home Trade:* None

(12) Construction:

c. Construction office; temporary, including modular office (see also section 9-4-103)

- (13) Transportation:* None
- (14) Manufacturing/ Warehousing: * None

(15) Other Activities (not otherwise listed - all categories):* None

RA20 (Residential-Agricultural) Special Uses

(1) General:* None

(2) Residential:

- b. Two-family attached dwelling (duplex)
- g. Mobile Home
- n. Retirement center or home
- o. Nursing, convalescent center or maternity home; major care facility

(3) Home Occupations (see all categories):

- a. Home occupation; including barber and beauty shops
- c. Home occupation; including manicure, pedicure or facial salon
- (4) Governmental:
- a. Public utility building or use

(5) Agricultural/Mining:

b. Greenhouse or plant nursery; including accessory sales

(6) Recreational/ Entertainment:

a. Golf course; regulation

c.(1). Tennis club; indoor and outdoor facilities

(7) Office/ Financial/ Medical:* None

(8) Services:

- a. Child day care facilities
- b. Adult day care facilities
- d. Cemetery
- g. School; junior and senior high (see also section 9-4-103)
- h. School; elementary (see also section 9-4-103)
- i. School; kindergarten or nursery (see also section 9-4-103)

(9) Repair:* None

- (10) Retail Trade:* None
- (11) Wholesale/ Rental/ Vehicle- Mobile Home Trade:* None
- (12) Construction:* None
- (13) Transportation:* None
- (14) Manufacturing/ Warehousing: * None
- (15) Other Activities (not otherwise listed all categories):* None

Rural Residential (RR) Pitt County Zoning List of Permitted, Special and Conditional Uses

Agricultural Production Forestry Bed and Breakfast Inn Family Care Home Manufactured Home on Individual Lot Manufactured Home Park, 5 or more lots (special use) Manufactured Home Park, 5 or less lots Modular Home Multi-family Dwelling, less than 5 units Single-family Dwelling **Duplex** Dwelling Caretaker Dwelling Communication Tower, under 60' in height Emergency Shelter Home Occupation **Rural Family Occupation** Athletic Field Civic, Social and Fraternal Associations Country Club with Golf Course Golf Course Private Campground/RV Park Private Club or Recreational Facility, Other Public Club or Recreational Facility, Other **Riding Academy** Swim and Tennis Club Cemetery or Mausoleum on same property as Church Cemetery or Mausoleum not on same property as Church Church or other Place of Worship College, University, Technical Institute (special use) Day Care Center, Adult and Child Elementary or Secondary School Fire Station/Emergency Medical Service Library Nursing and Convalescent Home Orphanage Law Enforcement Substation Retreat/Conference Center Tutoring/Mentoring Center, less than 5 students Veterinary Clinic Radio, Television or Communication Tower, over 60' in height Sewage Treatment Plant (conditional use) Utility Lines Utility Related Appurtenances Water Treatment Plant (conditional use) Arts and Crafts Shows Automobile Parking on same lot as principal use Christmas Tree Sales Emergency Shelter Horse Shows Outdoor Fruit and Vegetable Markets **Outdoor Religious Events** Shopping Center Special Temporary Event Subdivision Temporary Construction, Storage or Office; Real Estate Sales or Rental Office Temporary Emergency, Construction, and Repair Residence

I (Industry) *Permitted Uses*

(1) General:

- a. Accessory use or building
- b. Internal service facilities
- c. On-premise signs per Article N
- d. Off-premise signs per Article N
- e. Temporary uses; of listed district uses
- f. Retail sales; incidental
- g. Incidental assembly of products sold at retail or wholesale as an accessory to principle use

(2) Residential:* None

(3) Home Occupations (see all categories):*None

(4) Governmental:

- a. Public utility building or use
- b. City of Greenville municipal government building or use (see also section 9-4-103)
- c. County or state government building or use not otherwise listed; excluding outside storage and major or minor repair
- d. Federal government building or use
- e. County government operation center

(5) Agricultural/Mining:

- a. Farming; agriculture, horticulture, forestry (see also section 9-4-103)
- b. Greenhouse or plant nursery; including accessory sales
- e. Kennel (see also section 9-4-103)
- f. Stable; horse only (see also section 9-4-103)
- g. Stable; per definition (see also section 9-4-103)
- h. Animal boarding not otherwise listed; outside facility, as an accessory or principal use
- i. Livestock sales pavilion, auditorium, yard, distribution or transshipment facility
- j. Quarry, mining, excavation and works including material storage and distribution; sand, stone, gravel

(6) Recreational/Entertainment:

- f. Public park or recreational facility
- g. Private noncommercial park or recreational facility
- p. Circus, carnival or fairs

(7) Office/ Financial/ Medical:

- b. Operation/processing center
- c. Office; customer service not otherwise listed, including accessory service delivery vehicle parking and indoor storage
- g. Catalogue processing center

(8) Services:

- n. Auditorium
- s. Hotel, motel, bed and breakfast inn; limited stay lodging (see also residential quarters for resident manager, supervisor or caretaker and section 9-4-103)
- y. Television, and/or radio broadcast facilities including receiving and transmission equipment and towers or cellular telephone and wireless communication towers [unlimited height, except as provided by regulations]
- z. Printing or publishing service including graphic art, map, newspapers, magazines and books
- aa. Catering service including food preparation (see also restaurant; conventional and fast food)
- gg. Vocational rehabilitation center
- nn. Industrial laundries

(9) Repair:

- a. Major repair; as an accessory or principal use
- b. Minor repair; as an accessory or principal use
- c. Upholster; automobile, truck, boat or other vehicle, trailer or van
- d. Upholsterer; furniture
- e. Furniture refinishing, stripping or repair facility
- f. Appliance; household and office equipment repair
- h. Appliance; commercial and industrial equipment repair not otherwise listed

(10) Retail Trade:

- b. Gasoline or automotive fuel sale; accessory or principal use, retail
- h. Restaurant; conventional
- i. Restaurant; fast food
- cc. Farm supply and commercial implement sales
- dd. Industrial implement, machinery or tool sales

(11) Wholesale/ Rental/ Vehicle- Mobile Home Trade:

- a. Wholesale; durable and nondurable goods, not otherwise listed
- d. Rental of automobile, noncommercial trucks or trailers, recreational vehicles, motorcycles and boats
- e. Rental of tractors and/or trailers, or other commercial or industrial vehicles or machinery

(12) Construction:

- a. Licensed contractor; general, electrical, plumbing, mechanical, etc. including outside storage
- c. Construction office; temporary, including modular office (see also section 9-4-103)
- d. Building supply; lumber and materials sales, plumbing and/or electrical supply including outside storage

(13) Transportation:

- a. Railroad freight or distribution and/or passenger station
- d. Truck terminal or distribution center
- e. Parcel delivery service
- f. Ambulance service
- g. Airport and related activities; private
- h. Parking lot or structure; principal use

(14) Manufacturing/ Warehousing:

- a. Ice plant and freezer lockers
- b. Dairy; production, storage and shipment facilities
- c. Bakery; production, storage and shipment facilities
- d. Stone or monument cutting, engraving
- e. Mobile home repair or rework facility; no sales allowed
- g. Cabinet, woodwork or frame shop; excluding furniture manufacturing or upholster
- h. Engraving; metal, glass or wood
- j. Moving and storage; including outside storage
- k. Mini-storage warehouse, household; excluding outside storage
- 1. Warehouse or mini-storage warehouse, commercial or industrial; including outside storage
- m. Warehouse; accessory to approved commercial or industrial uses within the district; excluding outside storage
- n. Petroleum (bulk) storage facility; excluding retail sales
- o. Feed and grain elevator, mixing, redrying, storage or sales facility
- p. Tobacco redrying or processing plant
- q. Fertilizer or lime manufacture or bulk storage
- r. Manufacturing of acid, toxic chemicals or other hazardous materials or explosive products not otherwise listed
- s. Manufacture of nonhazardous products; general, including nonhazardous and nontoxic chemicals and/or materials not otherwise listed

- t. Manufacture of nonhazardous medical supplies or medical products, including distribution
- u. Tire recapping or retreading plant
- v. Bottling or packing plant for nonhazardous materials or products
- w. Bottling or packing plant for hazardous, flammable or explosive materials or products
- y. Recycling collection station of facilities
- z. Metallurgy, steel fabrication, welding
- aa. Meat, poultry or fish processing or packing plant
- bb. Slaughterhouse
- cc. Manufacture of pharmaceutical, biological, botanical, medical, and cosmetic products, and related materials

(15) Other Activities (not otherwise listed - all categories):* None

I (Industry) Special Uses

(1) General:* None

(2) Residential:

- i. Residential quarters for resident manager, supervisor or caretaker; excluding mobile home
- j. Residential quarters for resident manager, supervisor or caretaker; including mobile home

(3) Home Occupations (see all categories):* None

- (4) Governmental:
 - f. Correctional facility
- (5) Agricultural/Mining:* None

(6) Recreational/ Entertainment:

- e. Miniature golf or putt-putt course
- i. Commercial recreation; indoor and outdoor, not otherwise listed
- k. Firearm ranges; indoor or outdoor

(7) Office/ Financial/ Medical:

- a. Office; professional and business, not otherwise listed
- (8) Services:
- a. Child day care facilities
- b. Adult day care facilities
- 1. Convention center; private
- s.(1). Hotel, motel, bed and breakfast inn; extended stay lodging (see also residential quarters for resident manager, supervisor or caretaker and section 9-4-103)
- (9) Repair:* None
- (10) Retail Trade:
 - j. Restaurant; regulated outdoor activities
- (11) Wholesale/ Rental/ Vehicle- Mobile Home Trade:* None
- (12) Construction:* None
- (13) Transportation:* None

(14) Manufacturing/ Warehousing:

- f. Junkyard automobile graveyard or materials reclamation facility
- x. Sanitary landfill or incinerator; public or private

(15) Other Activities (not otherwise listed - all categories):

- c. Other activities; commercial services not otherwise listed
- e. Other activities; industrial services not otherwise listed

PROPOSED ZONING

IU (Unoffensive Industry) Permitted Uses

(1) General:

- a. Accessory use or building
- b. Internal service facilities
- c. On-premise signs per Article N
- d. Off-premise signs per Article N
- e. Temporary uses; of listed district uses
- f. Retail sales; incidental
- g. Incidental assembly of products sold at retail or wholesale as an accessory to principle use

(2) Residential:* None

(3) Home Occupations (see all categories):*None

(4) Governmental:

- a. Public utility building or use
- b. City of Greenville municipal government building or use (see also section 9-4-103)
- c. County or state government building or use not otherwise listed; excluding outside storage and major or minor repair
- d. Federal government building or use
- e. County government operation center

(5) Agricultural/Mining:

- a. Farming; agriculture, horticulture, forestry (see also section 9-4-103)
- b. Greenhouse or plant nursery; including accessory sales
- d. Farmers market
- e. Kennel (see also section 9-4-103)
- f. Stable; horse only (see also section 9-4-103)
- g. Stable; per definition (see also section 9-4-103)
- h. Animal boarding not otherwise listed; outside facility, as an accessory or principal use

(6) Recreational/ Entertainment:

- f. Public park or recreational facility
- g. Private noncommercial park or recreational facility
- p. Circus, carnival or fairs

(7) Office/ Financial/ Medical:

- b. Operation/processing center
- c. Office; customer service not otherwise listed, including accessory service delivery vehicle parking and indoor storage
- f. Veterinary clinic or animal hospital (see also animal boarding; outside facility, kennel and stable)
- g. Catalogue processing center

(8) Services:

- n. Auditorium
- s. Hotel, motel, bed and breakfast inn; limited stay lodging (see also residential quarters for resident manager, supervisor or caretaker and section 9-4-103)
- z. Printing or publishing service including graphic art, map, newspapers, magazines and books
- aa. Catering service including food preparation (see also restaurant; conventional and fast food)
- bb. Civic organization
- gg. Vocational rehabilitation center
- mm. Commercial laundries; linen supply
- nn. Industrial laundries
- y. Television, and/or radio broadcast facilities including receiving and transmission equipment and towers or cellular telephone and wireless communication towers [unlimited height, except as provided by regulations]

(9) Repair:

- b. Minor repair; as an accessory or principal use
- c. Upholster; automobile, truck, boat or other vehicle, trailer or van
- d. Upholsterer; furniture
- f. Appliance; household and office equipment repair
- h. Appliance; commercial and industrial equipment repair not otherwise listed

(10) Retail Trade:

- b. Gasoline or automotive fuel sale; accessory or principal use, retail
- h. Restaurant; conventional
- i. Restaurant; fast food
- cc. Farm supply and commercial implement sales

(11) Wholesale/ Rental/ Vehicle- Mobile Home Trade:

- a. Wholesale; durable and nondurable goods, not otherwise listed
- d. Rental of automobile, noncommercial trucks or trailers, recreational vehicles, motorcycles and boats
- e. Rental of tractors and/or trailers, or other commercial or industrial vehicles or machinery

(12) Construction:

- b. Licensed contractor; general, electrical, plumbing, mechanical, etc. including outside storage
- c. Construction office; temporary, including modular office (see also section 9-4-103)
- d. Building supply; lumber and materials sales, plumbing and/or electrical supply including outside storage

(13) Transportation:

- a. Railroad freight or distribution and/or passenger station
- d. Truck terminal or distribution center
- e. Parcel delivery service
- f. Ambulance service
- g. Airport and related activities; private
- h. Parking lot or structure; principal use

(14) Manufacturing/ Warehousing:

- a. Ice plant and freezer lockers
- b. Dairy; production, storage and shipment facilities
- c. Bakery; production, storage and shipment facilities
- d. Stone or monument cutting, engraving
- g. Cabinet, woodwork or frame shop; excluding furniture manufacturing or upholster
- h. Engraving; metal, glass or wood
- j. Moving and storage; including outside storage
- k. Mini-storage warehouse, household; excluding outside storage
- 1. Warehouse or mini-storage warehouse, commercial or industrial; including outside storage
- m. Warehouse; accessory to approved commercial or industrial uses within a district; excluding outside

storage

- o. Feed and grain elevator, mixing, redrying, storage or sales facility
- p. Tobacco redrying or processing plant
- s. Manufacture of nonhazardous products; general, including nonhazardous and nontoxic chemicals and/or materials not otherwise listed
- t. Manufacture of nonhazardous medical supplies or medical products, including distribution
- u. Tire recapping or retreading plant
- v. Bottling or packing plant for nonhazardous materials or products
- y. Recycling collection station of facilities
- cc. Manufacture of pharmaceutical, biological, botanical, medical, and cosmetic products, and related materials

(15) Other Activities (not otherwise listed - all categories):* None

IU (Unoffensive Industry) Special Uses

(1) General:* None

(2) Residential:

i. Residential quarters for resident manager, supervisor or caretaker; excluding mobile home

j. Residential quarters for resident manager, supervisor or caretaker; including mobile home

o. Nursing, convalescent center or maternity home; major care facility

(3) Home Occupations (see all categories):* None

(4) Governmental:* None

(5) Agricultural/Mining:* None

(6) Recreational/ Entertainment:

- e. Miniature golf or putt-putt course
- i. Commercial recreation; indoor and outdoor, not otherwise listed
- k. Firearm ranges; indoor or outdoor

(7) Office/ Financial/ Medical:

a. Office; professional and business, not otherwise listed

(8) Services:

- a. Child day care facilities
- b. Adult day care facilities
- 1. Convention center; private
- o. Church or place of worship (see also section 9-4-103)
- s.(1). Hotel, motel, bed and breakfast inn; extended stay lodging (see also residential quarters for resident manager, supervisor or caretaker and section 9-4-103)

(9) Repair:

a. Major repair; as an accessory or principal use

(10) Retail Trade:

- j. Restaurant; regulated outdoor activities
- (11) Wholesale/ Rental/ Vehicle- Mobile Home Trade:g. Mobile home sales including accessory mobile home office

(12) Construction:* None

(13) Transportation:

- c. Taxi and limousine service
- (14) Manufacturing/ Warehousing:
- z. Metallurgy, steel fabrication, welding

(15) Other Activities (not otherwise listed - all categories):

- c. Other activities; commercial services not otherwise listed
- e. Other activities; industrial services not otherwise listed

O (Office) Permitted Uses

(1) General:

- a. Accessory use or building
- b. Internal service facilities
- c. On-premise signs per Article N
- f. Retail sales; incidental

(2) Residential:* None

(3) Home Occupations (see all categories):*None

(4) Governmental:

- b. City of Greenville municipal government building or use (see also section 9-4-103)
- c. County or state government building or use not otherwise listed; excluding outside storage and major or minor repair
- d. Federal government building or use

(5) Agricultural/ Mining:

a. Farming; agriculture, horticulture, forestry (see also section 9-4-103)

- (6) Recreational/ Entertainment:
- f. Public park or recreational facility

(7) Office/ Financial/ Medical:

- a. Office; professional and business, not otherwise listed
- d. Bank, savings and loan or other savings or investment institutions
- e. Medical, dental, ophthalmology or similar clinic, not otherwise listed

(8) Services:

- c. Funeral home
- e. Barber or beauty shop
- g. School; junior and senior high (see also section 9-4-103)
- h. School; elementary (see also section 9-4-103)
- i. School; kindergarten or nursery (see also section 9-4-103)
- o. Church or place of worship (see also section 9-4-103)
- p. Library
- q. Museum
- r. Art Gallery
- u. Art studio including art and supply sales
- v. Photography studio including photo and supply sales
- w. Recording studio
- x. Dance studio

(9) Repair:* None

(10) Retail Trade:s. Book or card store, news standw. Florist

(11) Wholesale/ Rental/ Vehicle- Mobile Home Trade:* None

(12) Construction:

c. Construction office; temporary, including modular office (see also section 9-4-103)

(13) Transportation:* None

(14) Manufacturing/ Warehousing: * None

(15) Other Activities (not otherwise listed - all categories):* None

O (Office) Special Uses

(1) General:* None

(2) Residential:

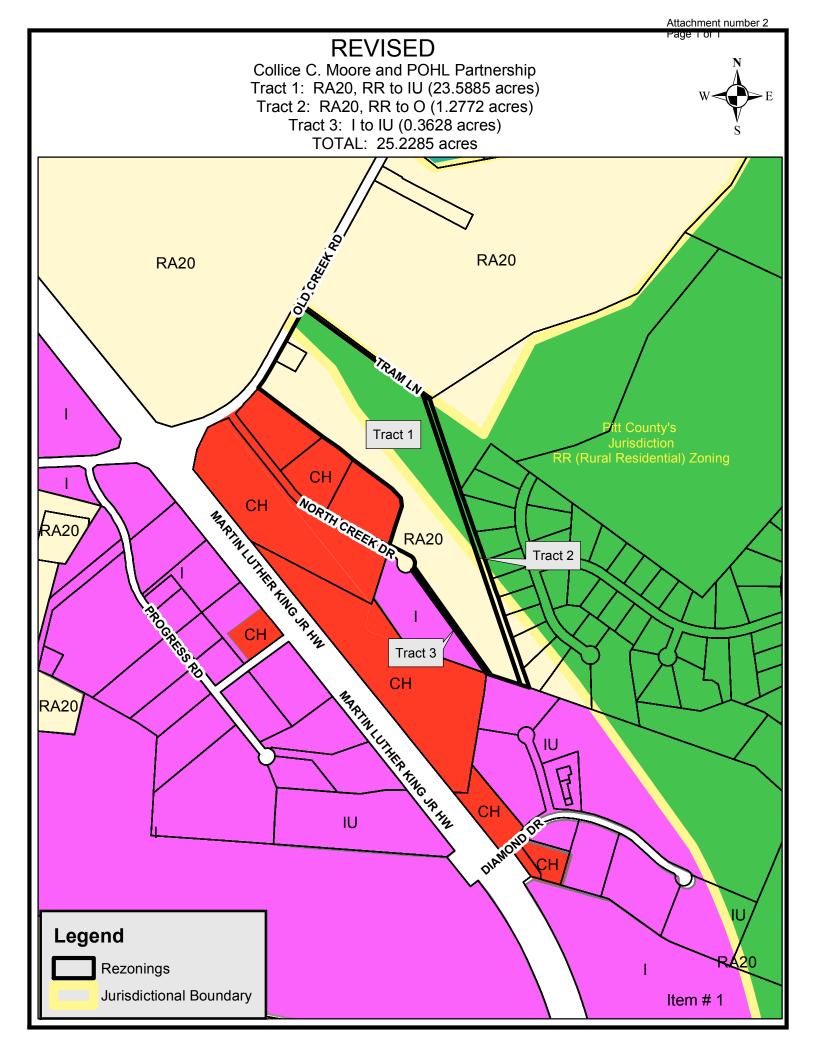
i. Residential quarters for resident manager, supervisor or caretaker; excluding mobile homes

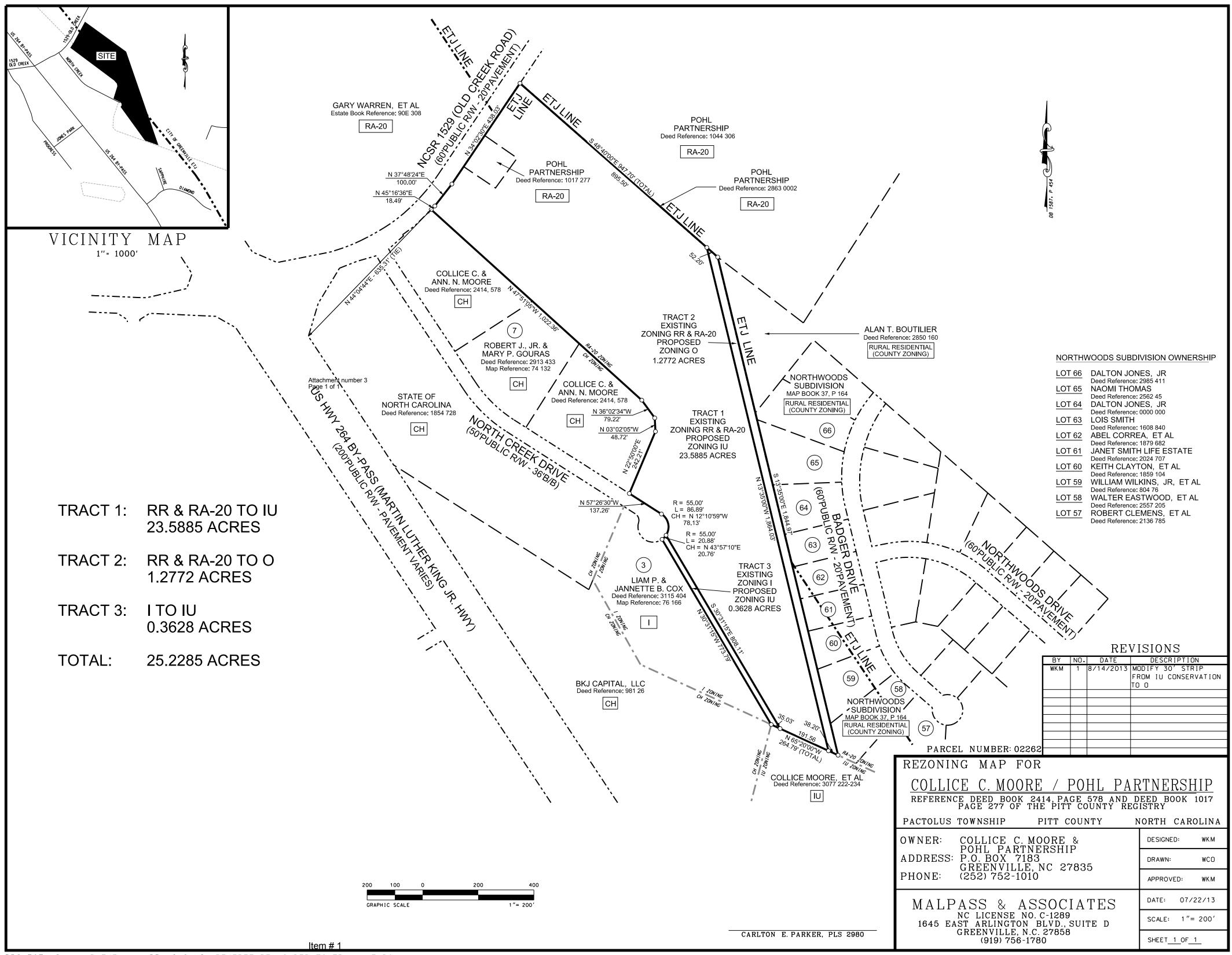
(3) Home Occupations (see all categories):* None

- (4) Governmental:
- a. Public utility building or use
- (5) Agricultural/Mining:* None
- (6) Recreational/ Entertainment:* None
- (7) Office/ Financial/ Medical:* None

(8) Services:

- a. Child day care facilities
- b. Adult day care facilities
- j. College and other institutions of higher learning
- l. Convention center; private
- bb. Civic organizations
- cc. Trade and business organizations
- (9) Repair:* None
- (10) Retail Trade:* None
- (11) Wholesale/ Rental/ Vehicle- Mobile Home Trade:* None
- (12) Construction:* None
- (13) Transportation:* None
- (14) Manufacturing/ Warehousing: * None
- (15) Other Activities (not otherwise listed all categories):* None





04/30/07

BUFFERYARD SETBACK AND VEGETATION SCREENING CHART

For Illustrative Purposes Only

PROPOSED LAND USE CLASS (#)		ADJACENT PERMITTED LAND USE CLASS (#)		ADJACENT VACANT ZONE OR NONCONFORMING USE		PUBLIC/PRIVATE STREETS OR R.R.		
	Single-Family Residential (1)	Multi-Family Residential (2)	Office/Institutional, light Commercial, Service (3)	Heavy Commercial, Light Industry (4)	Heavy Industrial (5)	Residential (1) - (2)	Non-Residential (3) - (5)	
Multi-Family Development (2)	C	В	Β.	В	В	С	В	A
Office/Institutional, Light Commercial, Service (3)	D	D	В	В	В	D	В	A
Heavy Commercial, Light Industry (4)	E	E	B	В	в	E	В	A
Heavy Industrial (5)	F	F	В	В	В	F	В	A

	Bufferyard A (st	reet yard)
Lot Size	Width	For every 100 linear feet
Less than 25,000 sq.ft.	4'	2 large street trees
25,000 to 175,000 sq.ft.	6'	2 large street trees
Over 175,000 sq.ft.	10'	2 large street trees

Bufferyard B (no sci	reen required)
Lot Size	Width
Less than 25,000 sq.ft.	4'
25,000 to 175,000 sq.ft.	6'
Over 175,000 sq.ft.	10'

		-
Width	For every 100 linear feet	
10'	3 large evergreen trees 4 small evergreens	
	16 evergreen shrubs	

Where a fence or evergreen hedge (additional materials) is provided, the bufferyard width may be reduced to eight (8) feet.

Buf	feryard E (screen required)
Width	For every 100 linear feet
30'	6 large evergreen trees 8 small evergreens 26 evergreen shrubs
	nay be reduced by fifty (50%) percent if a nedge (additional material) or earth berm is provided.

E	Bufferyard D (screen required)
Width	For every 100 linear feet
20'	4 large evergreen trees 6 small evergreens 16 evergreen shrubs

Bufferyard width may be reduced by fifty (50%) percent if a fence, evergreen hedge (additional material) or earth berm is provided.

	ufferyard F (screen required)
Width	For every 100 linear feet
50'	8 large evergreen trees 10 small evergreens 36 evergreen shrubs
	th may be reduced by fifty (50%) percent if a n hedge (additional material) or earth berm is provided.

Parking Area: Thirty (30) inch high screen required for all parking areas located within fifty (50) feet of a street right-of-way.

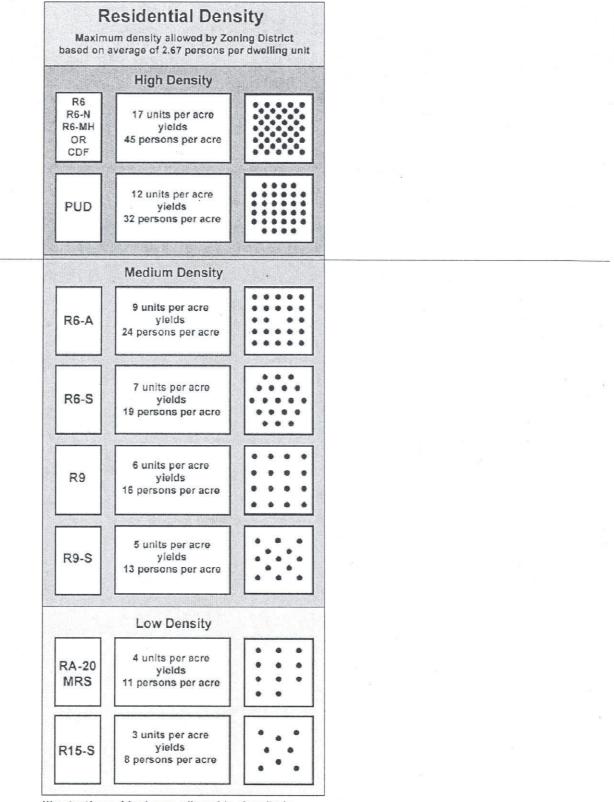


Illustration: Maximum allowable density in Residential Zoning Districts

MEMORANDUM

TO: Chantae M. Gooby, Planning & CD

FROM: Rik DiCesare, P.E., PTOE, City Traffic Engineer

KDC

SUBJECT: Rezoning Thoroughfare/Traffic Volume Report for August 20, 2013, Planning & Zoning Commission Meeting

DATE: August 7, 2013

10

We have reviewed the following rezoning request:

Case #13-06 Collice Moore & POHL Partnership

Based on the analysis comparing the existing zoning (1043 daily trips) and requested rezoning, the proposed rezoning classification could generate 603 trips to and from the site on Old Creek Road, which is a net *decrease* of 440 less trips per day. Since the traffic analysis for the requested rezoning indicates that the proposal would generate less traffic than the existing zoning, a traffic volume report was not generated.

If you have any questions, do not hesitate to contact me at Ext. 4066, or Stacey Pigford at Ext. 4678.

cc: Stacey Pigford, P.E., Assistant Traffic Engineer



City of Greenville, North Carolina

Meeting Date: 9/17/2013 Time: 6:30 PM

<u>Title of Item:</u>	Ordinance requested by Kenneth M. Lloyd, Sr. to rezone 0.6522 acres located at the southwest corner of the intersection of Farmville Boulevard (Tenth Street Connector) and Manhattan Avenue from R6 (Residential [High Density Multi- family]) to CH (Heavy Commercial).
Explanation:	Abstract: The City has received a request from Kenneth M. Lloyd, Sr. to rezone 0.6522 acres located at the southwest corner of the intersection of Farmville Boulevard (Tenth Street Connector) and Manhattan Avenue from R6 (Residential [High Density Multi-family]) to CH (Heavy Commercial).
	Required Notice:
	 Planning and Zoning Commission meeting notice (property owner and adjoining property owner(s) letters) mailed on September 3, 2013. On-site sign(s) posted on September 3, 2013. City Council public hearing notice (property owners and adjoining property owner(s) letters) mailed - N/A at this time. Public hearing legal advertisement published - N/A at this time.
	Comprehensive Plan:
	The subject property is located in Vision Area G.
	Management Actions:
	G. Link Farmville Boulevard with 10th Street.
	Farmville Boulevard is designated as a connector corridor between Memorial Drive and West 14th Avenue. Connector corridors are anticipated to contain a variety of higher intensity land uses. This section of Farmville Boulevard will be impacted by the Tenth Street Connector.
	The Future Land Use Plan Map recommends commercial (C) at the

southeast corner of the intersection of Farmville Boulevard and Line Avenue transitioning to high density residential (HDR) to the south and office/institutional/multi-family (OIMF) to the east.

Thoroughfare/Traffic Volume (PWD - Engineering Division) Report Summary:

Based on possible uses permitted by the requested rezoning, the proposed rezoning classification could generate 2,764 trips to and from the site on Farmville Boulevard, which is a net increase of 2,697 additional trips per day.

During the review process, measures to mitigate traffic impacts will be determined.

This site in impacted by the Tenth Street Connector.

History/Background:

In 1969, the property was zoned CH (Heavy Commercial) and R6 (Residential).

Present Land Use:

Vacant

Water/Sewer:

Water and sanitary sewer are is located in the rights-of-way of Farmville Boulevard and Line Avenue.

Historic Sites:

There is no known effect on designated sites.

Environmental Conditions/Constraints:

There are no known environmental conditions/constraints.

Surrounding Land Uses and Zoning:

North: R6S - four (4) single-family residences South: R6 - two (1) single-family residences East: R6 - one (1) single-family residence West: CH - Hardee and Cox Welding

Density Estimates:

Under the current zoning (R6), the site could yield no more than 10 multi-family units (1, 2 and 3 bedrooms).

Under the proposed zoning (CH), the site could yield 6,250+/- square feet of

	conventional or fast food restaurant/convenience store space.
	The anticipated build-out time is within 1-2 years.
Fiscal Note:	No cost to the City.
Recommendation:	In staff's opinion, the request is in general compliance with <u>Horizons:</u> <u>Greenville's Community Plan</u> and the Future Land Use Plan Map.
	"General compliance with the comprehensive plan" should be construed as meaning the requested rezoning is recognized as being located in a transition area and that the requested rezoning (i) is currently contiguous or is reasonably anticipated to be contiguous in the future, to specifically recommended and desirable zoning of like type, character or compatibility, (ii) is complementary with objectives specifically recommended in the Horizons Plan, (iii) is not anticipated to create or have an unacceptable impact on adjacent area properties or travel ways, and (iv) preserves the desired urban form. It is recognized that in the absence of more detailed plans, subjective decisions must be made concerning the scale, dimension, configuration, and location of the requested zoning in the particular case. Staff is not recommending approval of the requested zoning.
	Note: In addition to the other criteria, the Planning and Zoning Commission and City Council shall consider the entire range of permitted and special uses for the existing and proposed zoning districts as listed under Title 9, Chapter 4, Article D of the Greenville City Code.

Viewing Attachments Requires Adobe Acrobat. Click here to download.

Attachments / click to download

Location Map

- Survey
- Bufferyard and Vegetation Standards and Residential Density
- traffic report
- List_of_Uses_R6_to_CH_962551

EXISTING ZONING

R6 (Residential) *Permitted Uses*

(1) General:

- a. Accessory use or building
- c. On-premise signs per Article N

(2) Residential:

- a. Single-family dwelling
- b. Two-family attached dwelling (duplex)
- c. Multi-family development per Article 1
- f. Residential cluster development per Article M
- k. Family care home (see also section 9-4-103)
- q. Room renting

(3) Home Occupations (see all categories):*None

(4) Governmental:

- b. City of Greenville municipal government building or use (see also section 9-4-103)
- (5) Agricultural/Mining:
- a. Farming; agriculture, horticulture, forestry (see also section 9-4-103)
- (6) Recreational/ Entertainment:
- f. Public park or recreational facility
- g. Private noncommercial park or recreational facility

(7) Office/ Financial/ Medical:* None

- (8) Services:
- o. Church or place of worship (see also section 9-4-103)

(9) Repair:* None

- (10) Retail Trade:* None
- (11) Wholesale/ Rental/ Vehicle- Mobile Home Trade:* None

(12) Construction:

- a. Construction office; temporary, including modular office (see also section 9-4-103)
- (13) Transportation:* None
- (14) Manufacturing/ Warehousing: * None
- (15) Other Activities (not otherwise listed all categories):* None

R6 (Residential) *Special Uses*

(1) General:* None

(2) Residential:

- d. Land use intensity multifamily (LUI) development rating 50 per Article K
- e. Land use intensity dormitory (LUI) development rating 67 per Article K
- 1. Group care facility
- n. Retirement center or home
- p. Board or rooming house
- r. Fraternity or sorority house
- o.(1). Nursing, convalescent center or maternity home; minor care facility

(3) Home Occupations (see all categories):

- a. Home occupation; including barber and beauty shops
- c. Home occupation; including manicure, pedicure or facial salon
- (4) Governmental:
- a. Public utility building or use
- (5) Agricultural/Mining:* None
- (6) Recreational/ Entertainment:
- a. Golf course; regulation
- c.(1). Tennis club; indoor and outdoor facilities

(7) Office/ Financial/ Medical:* None

(8) Services:

- a. Child day care facilities
- b. Adult day care facilities
- d. Cemetery
- g. School; junior and senior high (see also section 9-4-103)
- h. School; elementary (see also section 9-4-103)
- i. School; kindergarten or nursery (see also section 9-4-103)
- m. Multi-purpose center
- t. Guest house for a college and other institutions of higher learning
- (9) Repair:* None
- (10) Retail Trade:* None
- (11) Wholesale/ Rental/ Vehicle- Mobile Home Trade:* None
- (12) Construction:* None
- (13) Transportation:* None
- (14) Manufacturing/ Warehousing: * None
- (15) Other Activities (not otherwise listed all categories):* None

PROPOSED ZONING

CH (Heavy Commercial) Permitted Uses

(1) General:

- a. Accessory use or building
- b. Internal service facilities
- c. On-premise signs per Article N
- d. Off-premise signs per Article N
- e. Temporary uses; of listed district uses
- f. Retail sales; incidental
- g. Incidental assembly of products sold at retail or wholesale as an accessory to principle use

(2) Residential:* None

(3) Home Occupations (see all categories):*None

(4) Governmental:

- a. Public utility building or use
- b. City of Greenville municipal government building or use (see also section 9-4-103)
- c. County or state government building or use not otherwise listed; excluding outside storage and major or minor repair
- d. Federal government building or use
- e. County government operation center
- g. Liquor store, state ABC

(5) Agricultural/Mining:

- a. Farming; agriculture, horticulture, forestry (see also section 9-4-103)
- b. Greenhouse or plant nursery; including accessory sales
- d. Farmers market
- e. Kennel (see also section 9-4-103)
- h. Animal boarding not otherwise listed; outside facility, as an accessory or principal use

(6) Recreational/ Entertainment:

- b. Golf course; par three
- c. Golf driving range
- c.(1). Tennis club; indoor and outdoor facilities
- e. Miniature golf or putt-putt course
- f. Public park or recreational facility
- h. Commercial recreation; indoor only, not otherwise listed
- i. Commercial recreation; indoor and outdoor, not otherwise listed
- j. Bowling alleys
- n. Theater; movie or drama, indoor only
- o. Theater; movie or drama, including outdoor facility
- q. Circus, carnival or fair, temporary only (see also section 9-4-103)
- s. Athletic club; indoor only
- t. Athletic club; indoor and outdoor facility

(7) Office/ Financial/ Medical:

- a. Office; professional and business, not otherwise listed
- b. Operation/processing center
- c. Office; customer service not otherwise listed, including accessory service delivery vehicle parking and indoor storage
- d. Bank, savings and loan or other savings or investment institutions
- e. Medical, dental, ophthalmology or similar clinic, not otherwise listed
- f. Veterinary clinic or animal hospital (see also animal boarding; outside facility, kennel and stable)
- g. Catalogue processing center
- (8) Services:
- c. Funeral home
- e. Barber or beauty shop
- f. Manicure, pedicure, or facial salon
- n. Auditorium
- o. Church or place of worship (see also section 9-4-103)
- q. Museum
- r. Art Gallery
- s. Hotel, motel, bed and breakfast inn; limited stay lodging (see also residential quarters for resident manager, supervisor or caretaker and section 9-4-103)
- u. Art studio including art and supply sales
- v. Photography studio including photo and supply sales
- y. Television, and/or radio broadcast facilities including receiving and transmission equipment and towers or cellular telephone and wireless communication towers [unlimited height, except as provided by regulations]
- z. Printing or publishing service including graphic art, map, newspapers, magazines and books
- aa. Catering service including food preparation (see also restaurant; conventional and fast food)
- bb. Civic organization
- cc. Trade or business organization
- hh. Exercise and weight loss studio; indoor only
- kk. Launderette; household users
- ll. Dry cleaners; household users
- mm. Commercial laundries; linen supply
- oo. Clothes alteration or shoe repair shop
- pp. Automobile wash

(9) *Repair*:

- b. Minor repair; as an accessory or principal use
- c. Upholster; automobile, truck, boat or other vehicle, trailer or van
- d. Upholsterer; furniture
- f. Appliance; household and office equipment repair
- g. Jewelry, watch, eyewear or other personal item repair

(10) Retail Trade:

- a. Miscellaneous retail sales; non-durable goods, not otherwise listed
- b. Gasoline or automotive fuel sale; accessory or principal use
- c. Grocery; food or beverage, off premise consumption (see also Wine Shop)
- c.1 Wine shop (see also section 9-4-103)
- d. Pharmacy

- e. Convenience store (see also gasoline sales)
- f. Office and school supply, equipment sales
- g. Fish market; excluding processing or packing
- h. Restaurant; conventional
- i. Restaurant; fast food
- k. Medical supply sales and rental of medically related products
- 1. Electric; stereo, radio, computer, television, etc. sales and accessory repair
- m. Appliance; household use, sales and accessory repair, excluding outside storage
- n. Appliance; commercial or industrial use, sales and accessory repair, including outside storage
- p. Furniture and home furnishing sales not otherwise listed
- q. Floor covering, carpet and wall covering sales
- r. Antique sales; excluding vehicles
- s. Book or card store, news stand
- t. Hobby or craft shop
- u. Pet shop (see also animal boarding; outside facility)
- v. Video or music store; records, tape, compact disk, etc. sales
- w. Florist
- x. Sporting goods sales and rental shop
- y. Auto part sales (see also major and minor repair)
- aa. Pawnbroker
- bb. Lawn and garden supply and household implement sales and accessory sales
- cc. Farm supply and commercial implement sales
- ee. Christmas tree sales lot; temporary only (see also section 9-4-103)

(11) Wholesale/ Rental/ Vehicle- Mobile Home Trade:

- a. Wholesale; durable and nondurable goods, not otherwise listed
- b. Rental of home furniture, appliances or electronics and medically related products (see also (10) k.)
- c. Rental of cloths and accessories; formal wear, etc.
- d. Rental of automobile, noncommercial trucks or trailers, recreational vehicles, motorcycles and boats
- e. Rental of tractors and/or trailers, or other commercial or industrial vehicles or machinery
- f. Automobiles, truck, recreational vehicle, motorcycles and boat sales and service (see also major and minor repair)
- g. Mobile home sales including accessory mobile home office

(12) Construction:

- a. Licensed contractor; general, electrical, plumbing, mechanical, etc. excluding outside storage
- c. Construction office; temporary, including modular office (see also section 9-4-103)
- d. Building supply; lumber and materials sales, plumbing and/or electrical supply excluding outside storage
- f. Hardware store

(13) Transportation:

- c. Taxi or limousine service
- e. Parcel delivery service
- f. Ambulance service
- h. Parking lot or structure; principal use

(14) Manufacturing/ Warehousing:

- a. Ice plant and freezer lockers
- b. Dairy; production, storage and shipment facilities
- c. Bakery; production, storage and shipment facilities
- g. Cabinet, woodwork or frame shop; excluding furniture manufacturing or upholster
- h. Engraving; metal, glass or wood
- i. Moving and storage of nonhazardous materials; excluding outside storage
- k. Mini-storage warehouse, household; excluding outside storage
- m. Warehouse; accessory to approved commercial or industrial uses within a district; excluding outside storage
- u. Tire recapping or retreading plant
- (15) Other Activities (not otherwise listed all categories):* None

CH (Heavy Commercial) *Special Uses*

- (1) General:* None
- (2) Residential:
- i. Residential quarters for resident manager, supervisor or caretaker; excluding mobile home
- j. Residential quarters for resident manager, supervisor or caretaker; including mobile home
- (3) Home Occupations (see all categories):* None
- (4) Governmental:* None
- (5) Agricultural/Mining:* None
- (6) Recreational/ Entertainment:
- d. Game center
- 1. Billiard parlor or pool hall
- m. Public or private club
- r. Adult uses

(7) Office/ Financial/ Medical:* None

(8) Services:

- a. Child day care facilities
- b. Adult day care facilities
- 1. Convention center; private
- dd. Massage establishment

(9) *Repair*:

a. Major repair; as an accessory or principal use

(10) Retail Trade:

- j. Restaurant; regulated outdoor activities
- n. Appliance; commercial use, sales and accessory repair, excluding outside storage
- z. Flea market

(11) Wholesale/ Rental/ Vehicle- Mobile Home Trade:* None

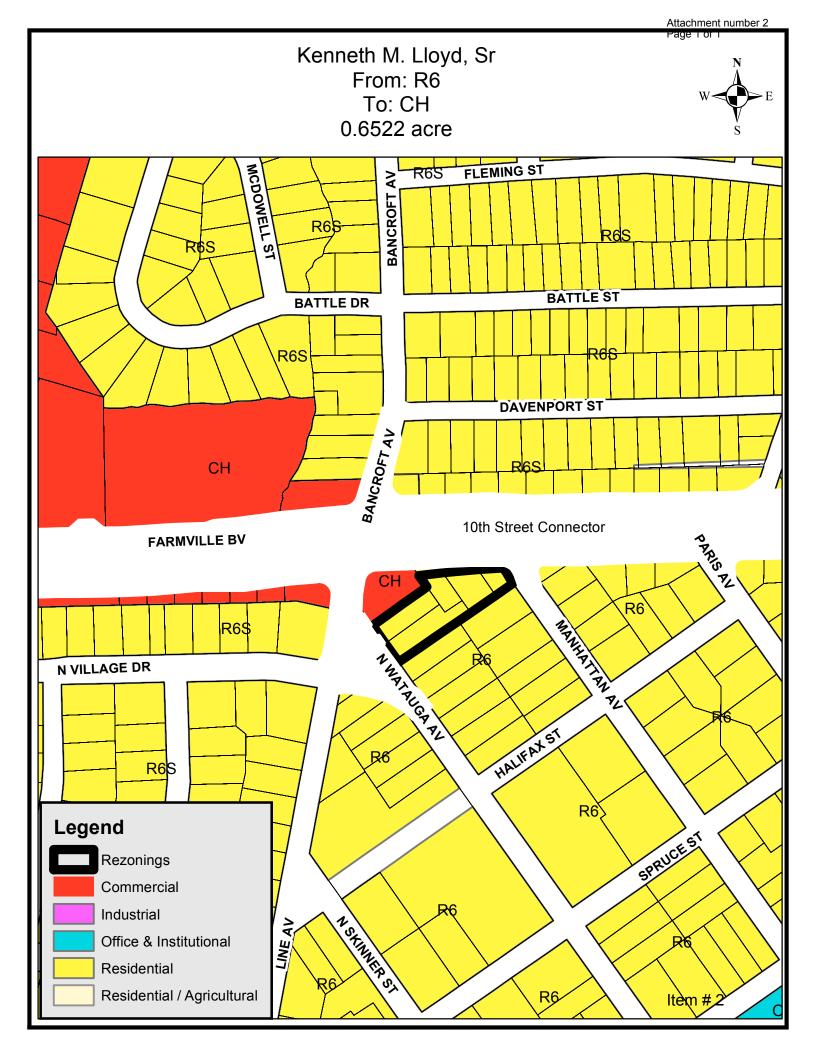
- (12) Construction:* None
- (13) Transportation:* None

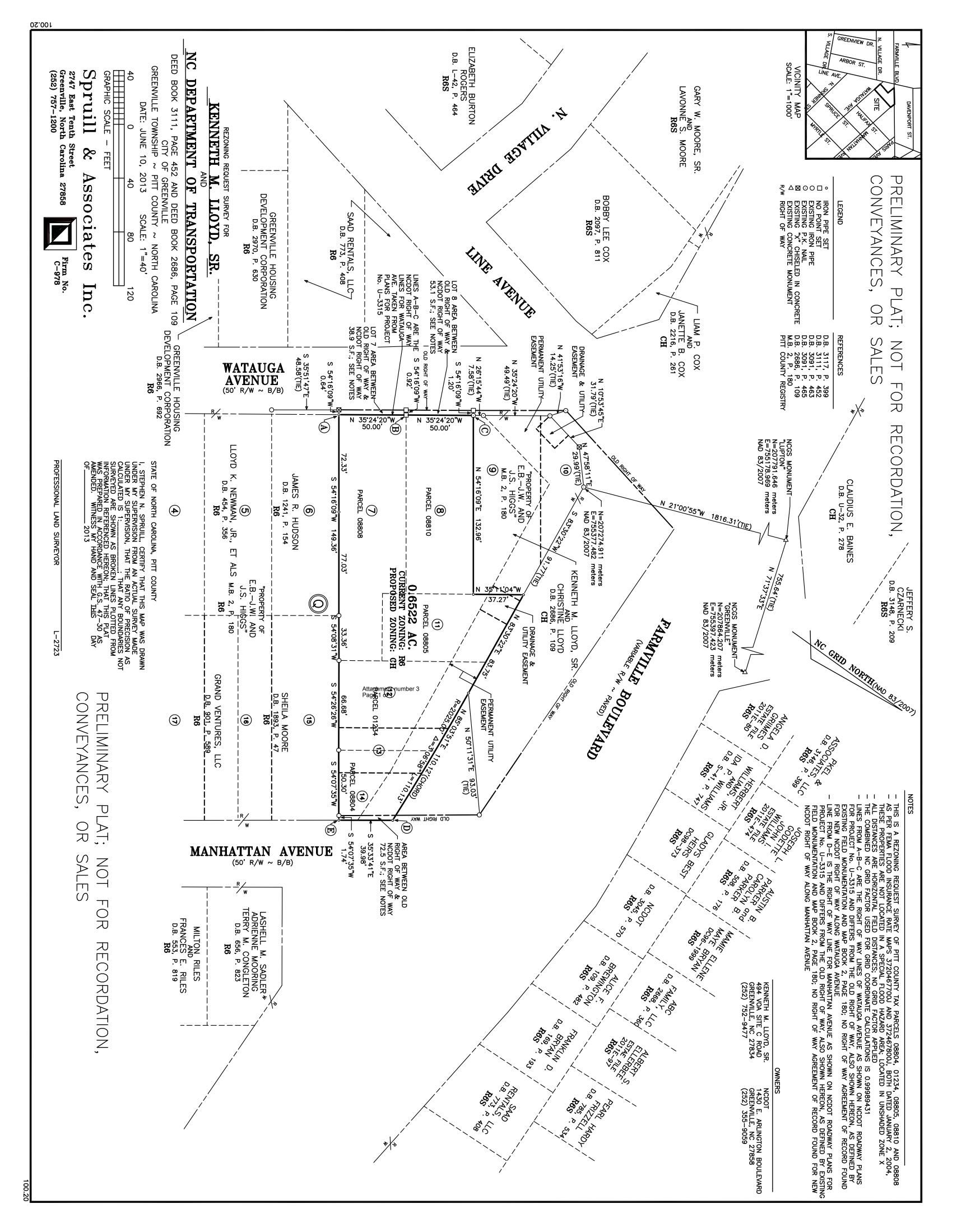
(14) Manufacturing/ Warehousing:

- d. Stone or monument cutting, engraving
- j. Moving and storage; including outside storage
- 1. Warehouse or mini-storage warehouse, commercial or industrial; including outside storage
- y. Recycling collection station or facilities

(15) Other Activities (not otherwise listed - all categories):

- a. Other activities; personal services not otherwise listed
- b. Other activities; professional activities not otherwise listed
- c. Other activities; commercial services not otherwise listed
- d. Other activities; retail sales not otherwise listed





04/30/07

BUFFERYARD SETBACK AND VEGETATION SCREENING CHART

For Illustrative Purposes Only

PROPOSED LAND USE CLASS (#)		ADJACENT F	PERMITTED LAND US	SE CLASS (#)			VACANT ZONE OR	PUBLIC/PRIVATE STREETS OR R.R
	Single-Family Residential (1)	Multi-Family Residential (2)	Office/Institutional, light Commercial, Service (3)	Heavy Commercial, Light Industry (4)	Heavy Industrial (5)	Residential (1) - (2)	Non-Residential (3) - (5)	
Multi-Family Development (2)	C	В	Β.	В	В	С	В	А
Office/Institutional, Light Commercial, Service (3)	D	D	В	В	В	D	В	А
Heavy Commercial, Light Industry (4)	E	E	В	В	В	E	В	A
Heavy Industrial (5)	F	F	В	В	В	F	В	A

	Bufferyard A (st	reet yard)
Lot Size	Width	For every 100 linear feet
Less than 25,000 sq.ft.	4'	2 large street trees
25,000 to 175,000 sq.ft.	6'	2 large street trees
Over 175,000 sq.ft.	10'	2 large street trees

Bufferyard B (no sci	reen required)
Lot Size	Width
Less than 25,000 sq.ft.	4'
25,000 to 175,000 sq.ft.	6'
Over 175,000 sq.ft.	10'

Width	For every 100 linear feet
	3 large evergreen trees
10'	4 small evergreens
	16 evergreen shrubs

Where a fence or evergreen hedge (additional materials) is provided, the bufferyard width may be reduced to eight (8) feet.

Buf	feryard E (screen required)
Width	For every 100 linear feet
30'	6 large evergreen trees 8 small evergreens 26 evergreen shrubs
	nay be reduced by fifty (50%) percent if a hedge (additional material) or earth berm is provided.

Width For every 100 linear feet 4 large evergreen trees 6 small evergreens 16 supergreen obruha	E	Bufferyard D (screen required)	
20' 6 small evergreens	Width	For every 100 linear feet	
ro evergreen strubs	20'	0 0	

Bufferyard width may be reduced by fifty (50%) percent if a fence, evergreen hedge (additional material) or earth berm is provided.

	ufferyard F (screen required)
Width	For every 100 linear feet
50'	8 large evergreen trees 10 small evergreens
	36 evergreen shrubs
	th may be reduced by fifty (50%) percent if a n hedge (additional material) or earth berm is provided.

Parking Area: Thirty (30) inch high screen required for all parking areas located within fifty (50) feet of a street right-of-way.

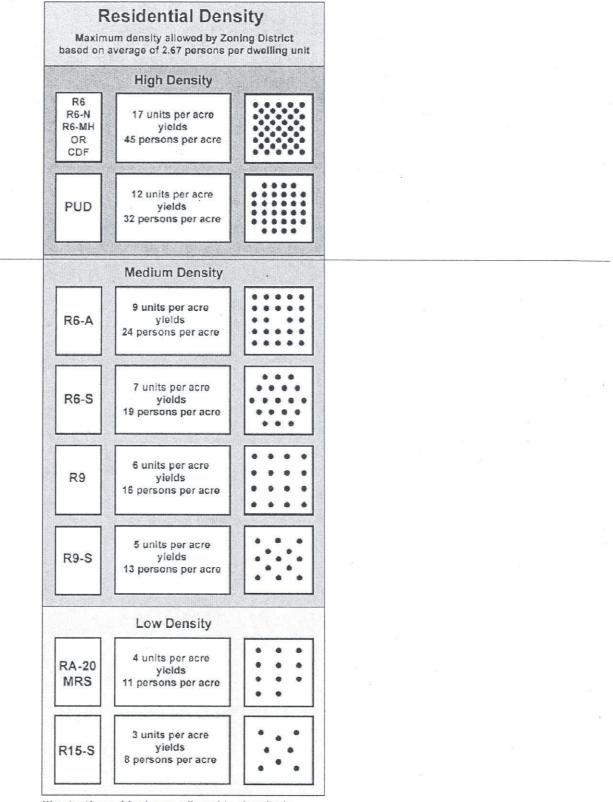


Illustration: Maximum allowable density in Residential Zoning Districts

	A his second	Attachment number
	REZONING THOROUGI	HFARE/TRAFFIC VOLUME REPORT Page 1 of 2
Case No: 13-07	Арр	plicant: Kenneth M. Lloyd
<u>Property Informati</u> Current Zoning:	on R6 (Residential [High Density Multi-	-Family])
Proposed Zoning:	CH (Heavy Commercial)	N PARWYLLEBY PARWYLLEBY Pryposet Pryposet Pryposet
Current Acreage:	0.6522 acres	NVELAGE DR
Location:	Corner of Farmville Blvd & Line Ave	enue
Points of Access:	Farmville Boulevard	Location Map
Transportation Back	sground Information	
Description/cro Right of way w Speed Limit (n Current ADT: Design ADT: Controlled Acc Thoroughfare	vidth (ft) 55 nph) 35 13,200 (*) 35,000 vehicles/day (** cess No Plan Status: Major Thoroughfare	90 Ultimate Design ADT: 35,000 vehicles/day (**) *) Farmville Blvd that service this property.
		n operating Level of Service D for existing geometric conditions
	on Improvement Program Status: 10 and sidewalks.	th Street Connector Project will widen Farmville Blvd to 4 lanes with a
Trips generated by p	roposed use/change	
Current Zoning:	67 -vehicle trips/day (*)	Proposed Zoning: 2,764 -vehicle trips/day (*)
	e: increase of 2697 vehicle trips/day estimated and based on an average of	y (assumes full-build out) The possible uses permitted by the current and proposed zoning.)
Impact on Existing R	oads	
The overall estimat Farmville Blvd are		uted based on current traffic patterns. The estimated ADTs on
1.) Farmville Bl	vd , East of Site (50%):	"No build" ADT of 13,200
	ed ADT with Proposed Zoning (full bu ed ADT with Current Zoning (full bu Net ADT cha	nild) – <u>13,234</u>
COG-#962461-v1-R	ezoning_Case_13-07Kenneth_MLloyd.XLS	5
an a		Item # 2

Case No: 13-07

Applicant: Kenneth M. Lloyd

2.) Farmville Blvd , West of Site (50%):

"No build" ADT of 13,200

Estimated ADT with Proposed Zoning (full build) – 14,582 Estimated ADT with Current Zoning (full build) – 13,234 Net ADT change = 1,348 (10% increase)

Staff Findings/Recommendations

Based on possible uses permitted by the requested rezoning, the proposed rezoning classification could generate 2764 trips to and from the site on Farmville Blvd, which is a net increase of 2697 additional trips per day.

During the review process, measures to mitigate traffic impacts will be determined.

Item # 2



City of Greenville, North Carolina

Meeting Date: 9/17/2013 Time: 6:30 PM

<u>Title of Item:</u>	Ordinance requested by Michael Glenn to rezone 0.50 acres located at the northwest corner of the intersection of West 9 th Street and Ficklen Street from IU (Unoffensive Industry) and CDF (Downtown Commercial Fringe) to CD (Downtown Commercial).
Explanation:	Abstract: The City has received a request from Michael Glenn to rezone 0.50 acres located at the northwest corner of the intersection of West 9 th Street and Ficklen Street from IU (Unoffensive Industry) and CDF (Downtown Commercial Fringe) to CD (Downtown Commercial).
	Required Notices:
	 Planning and Zoning meeting notice (property owner and adjoining property owner letter) mailed on September 3, 2013. On-site sign(s) posted on September 3, 2013. City Council public hearing notice (property owner and adjoining property owner letter) mailed - N/A at this time. Public hearing legal advertisement published - N/A at this time.
	Comprehensive Plan:
	The subject area is located in Vision Area G.
	The Future Land Use Plan Map recommends commercial (C) for the area bounded by Dickinson Avenue, Reade Circle, Evans Street and 10th Street.
	The subject property is located in the designated regional focus area described as the central business district (Uptown area). These nodes typically contain 400,000 plus square feet of conditioned floor space.
	Thoroughfare/Traffic Report Summary (PWD- Engineering Division):
	Based on the analysis comparing the existing zoning (17 daily trips) and
	Item # 3

requested rezoning, the proposed rezoning classification could generate 53 trips to and from the site on West 9th Street, which is a net increase of 36 trips per day. Since the additional traffic will be dispersed to three (3) adjacent thoroughfares, the impact on traffic along these thoroughfares is negligible. Therefore, a traffic volume report was not generated.

History/Background:

In 1969, the property was zoned IU (Unoffensive Industry) and CDF (Commercial Downtown Fringe).

Present Land Use:

Vacant building

Water/Sewer:

Water and sanitary sewer are located in the rights-of-way of West 9th Street and Ficklen Street.

Historic Sites:

The subject property is located in the National Register Tobacco Warehouse Historic District. This is an honorary designation that does not regulate the appearance of structures contained within the district.

There are no known effects on designated sites

Environmental Conditions/Constraints:

There are no known environmental conditions/constraints.

Surrounding Land Uses and Zoning:

North: IU - Greenville Automotive Center; CDF - vacant lot South: IU - Building Hope Community Life Center, Trade/Wilco, vacant building East: IU - UNX Chemical West: CDF - Tony's Automotive Center

Density Estimates:

Under the current zoning (IU), staff would anticipate the site to yield 4,792+/-square feet of manufacturing/warehouse uses.

Under the proposed zoning (CD), staff would anticipate the site to yield 4,792+/-square feet of office/retail space.

The CDF-zoned portion is undevelopable due to size.

The anticipated build-out time is 1-2 years. **Fiscal Note:** No cost to the City. **Recommendation:** In staff's opinion, the request is in compliance with Horizons: Greenville's Community Plan, the Future Land Use Plan Map and the West Greenville 45-Block Revitalization Plan. "In compliance with the comprehensive plan" should be construed as meaning the requested rezoning is (i) either specifically recommended in the text of the Horizons Plan (or addendum to the plan) or is predominantly or completely surrounded by the same or compatible zoning and (ii) promotes the desired urban form. The requested district is considered desirable and in the public interest, and staff recommends approval of the requested rezoning. Note: In addition to other criteria, the Planning and Zoning Commission and City Council shall consider the entire range of permitted and special uses for the existing and proposed districts as listed under Title 9, Chapter 4, Article D of the Greenville City Code.

Viewing Attachments Requires Adobe Acrobat. Click here to download.

Attachments / click to download

- Location Map
- Bufferyard and Vegetation Standards and Residential Density
- D Tobacco Warehouse District Map
- Traffic Memo
- List_of_Uses_CDF_to_CD_719111

EXISTING ZONING

IU (Unoffensive Industry) *Permitted Uses*

(1) General:

- a. Accessory use or building
- b. Internal service facilities
- c. On- premise signs per Article N
- d. Off-premise signs per Article N
- e. Temporary uses; of listed district uses
- f. Retail sales; incidental
- g. Incidental assembly of products sold at retail or wholesale as an accessory to principle use

(2) Residential: * None

(3) Home Occupations (see all categories): *None

(4) Governmental:

- a. Public utility building or use
- b. City of Greenville municipal government building or use (see also section 9-4-103)
- c. County or state government building or use not otherwise listed; excluding outside storage and major or minor repair
- d. Federal government building or use
- e. County government operation center

(5) Agricultural/Mining:

- a. Farming; agriculture, horticulture, forestry (see also section 9-4-103)
- b. Greenhouse or plant nursery; including accessory sales
- d. Farmers market
- e. Kennel (see also section 9-4-103)
- f. Stable; horse only (see also section 9-4-103)
- g. Stable; per definition (see also section 9-4-103)
- h. Animal boarding not otherwise listed; outside facility, as an accessory or principal use

(6) Recreational/ Entertainment:

- f. Public park or recreational facility
- g. Private noncommercial park or recreational facility
- p. Circus, carnival or fairs

(7) Office/ Financial/ Medical:

- b. Operation/processing center
- c. Office; customer service not otherwise listed, including accessory service delivery vehicle parking and indoor storage
- f. Veterinary clinic or animal hospital (see also animal boarding; outside facility, kennel and stable)
- g. Catalogue processing center

(8) Services:

- n. Auditorium
- s. Hotel, motel, bed and breakfast inn; limited stay lodging (see also residential quarters for resident manager, supervisor or caretaker and section 9-4-103)
- z. Printing or publishing service including graphic art, map, newspapers, magazines and books
- aa. Catering service including food preparation (see also restaurant; conventional and fast food)
- bb. Civic organization
- gg. Vocational rehabilitation center

- mm. Commercial laundries; linen supply
- nn. Industrial laundries
- yy. Television, and/or radio broadcast facilities including receiving and transmission equipment and towers or cellular telephone and wireless communication towers [unlimited height, except as provided by regulations]

(9) Repair:

- b. Minor repair; as an accessory or principal use
- c. Upholster; automobile, truck, boat or other vehicle, trailer or van
- d. Upholsterer; furniture
- f. Appliance; household and office equipment repair
- h. Appliance; commercial and industrial equipment repair not otherwise listed

(10) Retail Trade:

- b. Gasoline or automotive fuel sale; accessory or principal use, retail
- h. Restaurant; conventional
- i. Restaurant; fast food
- cc. Farm supply and commercial implement sales

(11) Wholesale/ Rental/ Vehicle- Mobile Home Trade:

- a. Wholesale; durable and nondurable goods, not otherwise listed
- d. Rental of automobile, noncommercial trucks or trailers, recreational vehicles, motorcycles and boats
- e. Rental of tractors and/or trailers, or other commercial or industrial vehicles or machinery

(12) Construction:

- b. Licensed contractor; general, electrical, plumbing, mechanical, etc. including outside storage
- c. Construction office; temporary, including modular office (see also section 9-4-103)
- d. Building supply; lumber and materials sales, plumbing and/or electrical supply including outside storage

(13) Transportation:

- a. Railroad freight or distribution and/or passenger station
- d. Truck terminal or distribution center
- e. Parcel delivery service
- f. Ambulance service
- g. Airport and related activities; private
- h. Parking lot or structure; principal use

(14) Manufacturing/ Warehousing:

- a. Ice plant and freezer lockers
- b. Dairy; production, storage and shipment facilities
- c. Bakery; production, storage and shipment facilities
- d. Stone or monument cutting, engraving
- g. Cabinet, woodwork or frame shop; excluding furniture manufacturing or upholster
- h. Engraving; metal, glass or wood
- j. Moving and storage; including outside storage
- k. Mini-storage warehouse, household; excluding outside storage
- 1. Warehouse or mini-storage warehouse, commercial or industrial; including outside storage
- m. Warehouse; accessory to approved commercial or industrial uses within a district; excluding outside storage
- o. Feed and grain elevator, mixing, redrying, storage or sales facility
- p. Tobacco redrying or processing plant
- s. Manufacture of nonhazardous products; general, including nonhazardous and nontoxic chemicals and/or materials not otherwise listed
- t. Manufacture of nonhazardous medical supplies or medical products, including distribution
- u. Tire recapping or retreading plant
- v. Bottling or packing plant for nonhazardous materials or products

y. Recycling collection station of facilities

cc. Manufacture of pharmaceutical, biological, botanical, medical, and cosmetic products, and related materials

(15) Other Activities (not otherwise listed - all categories):* None

IU (Unoffensive Industry) *Special Uses*

(1) General:* None

(2) Residential:

- i. Residential quarters for resident manager, supervisor or caretaker; excluding mobile home
- j. Residential quarters for resident manager, supervisor or caretaker; including mobile home
- o. Nursing, convalescent center or maternity home; major care facility

(3) Home Occupations (see all categories):* None

- (4) Governmental:* None
- (5) Agricultural/ Mining:* None

(6) Recreational/ Entertainment:

- e. Miniature golf or putt-putt course
- i. Commercial recreation; indoor and outdoor, not otherwise listed
- k. Firearm ranges; indoor or outdoor

(7) Office/ Financial/ Medical:

a. Office; professional and business, not otherwise listed

(8) Services:

- a. Child day care facilities
- b. Adult day care facilities
- 1. Convention center; private
- o. Church or place of worship (see also section 9-4-103)
- s.(1). Hotel, motel, bed and breakfast inn; extended stay lodging (see also residential quarters for resident manager, supervisor or caretaker and section 9-4-103)

(9) *Repair*:

a. Major repair; as an accessory or principal use

(10) Retail Trade:

- j. Restaurant; regulated outdoor activities
- (11) Wholesale/ Rental/ Vehicle- Mobile Home Trade:
- g. Mobile home sales including accessory mobile home office

(12) Construction:* None

(13) Transportation:

c. Taxi and limousine service

(14) Manufacturing/ Warehousing:z. Metallurgy, steel fabrication, welding

(15) Other Activities (not otherwise listed - all categories):

- c. Other activities; commercial services not otherwise listed
- e. Other activities; industrial services not otherwise listed

CDF (Downtown Commercial Fringe) Permitted Uses

(1) General:

- a. Accessory use or building
- b. Internal service facilities
- c. On-premise signs per Article N
- e. Temporary uses; of listed district uses
- f. Retail sales; incidental
- g. Incidental assembly of products sold at retail or wholesale as an accessory to principle use

(2) Residential:

- a. Single-family dwelling
- b. Two-family attached dwelling (duplex)
- c. Multi-family development per Article 1
- k. Family care home (see also section 9-4-103)
- q. Room renting

(3) Home Occupations (see all categories):*None

(4) Governmental:

- b. City of Greenville municipal government building or use (see also section 9-4-103)
- c. County or state government building or use not otherwise listed; excluding outside storage and major or minor repair
- d. Federal government building or use
- g. Liquor store, state ABC

(5) Agricultural/ Mining:

a. Farming; agriculture, horticulture, forestry (see also section 9-4-103)

(6) Recreational/ Entertainment:

- f. Public park or recreational facility
- g. Private noncommercial park or recreation facility
- o. Theater; movie or drama, including outdoor facility

(7) Office/ Financial/ Medical:

- a. Office; professional and business, not otherwise listed
- c. Office; customer service not otherwise listed, including accessory service delivery vehicle parking and indoor storage
- d. Bank, savings and loan or other savings or investment institutions
- e. Medical, dental, ophthalmology or similar clinic, not otherwise listed

(8) Services:

- c. Funeral home
- e. Barber or beauty shop
- f. Manicure, pedicure, or facial salon
- g. School; junior and senior high (see also section 9-4-103)
- h. School; elementary (see also section 9-4-103)
- i. School; kindergarten or nursery (see also section 9-4-103)
- k. Business or trade school
- n. Auditorium
- o. Church or place of worship (see also section 9-4-103)

- p. Library
- q. Museum
- r. Art Gallery
- s. Hotel, motel, bed and breakfast inn; limited stay lodging (see also residential quarters for resident manager, supervisor or caretaker and section 9-4-103)
- u. Art studio including art and supply sales
- v. Photography studio including photo and supply sales
- w. Recording studio
- z. Printing or publishing service including graphic art, map, newspapers, magazines and books
- aa. Catering service including food preparation (see also restaurant; conventional and fast food)
- kk. Launderette; household users
- ll. Dry cleaners; household users
- mm. Commercial laundries; linen supply
- oo. Clothes alteration or shoe repair shop
- pp. Automobile wash

(9) Repair:

- d. Upholsterer; furniture
- f. Appliance; household and office equipment repair
- g. Jewelry, watch, eyewear or other personal item repair

(10) Retail Trade:

- a. Miscellaneous retail sales; non-durable goods, not otherwise listed
- c. Grocery; food or beverage, off premise consumption (see also Wine Shop)
- c.1 Wine shop (see also section 9-4-103)
- d. Pharmacy
- e. Convenience store (see also gasoline sales)
- f. Office and school supply, equipment sales
- h. Restaurant; conventional
- i. Restaurant; fast food
- 1. Electric; stereo, radio, computer, television, etc. sales and accessory repair
- m. Appliance; household use, sales and accessory repair, excluding outside storage
- n. Appliance; commercial use, sales and accessory repair, excluding outside storage
- p. Furniture and home furnishing sales not otherwise listed
- q. Floor covering, carpet and wall covering sales
- r. Antique sales; excluding vehicles
- s. Book or card store, news stand
- v. Video or music store; records, tape, compact disk, etc. sales
- w. Florist
- x. Sporting goods sales and rental shop
- y. Auto part sales (see also major and minor repair)
- ee. Christmas tree sales lot; temporary only (see also section 9-4-103)

(11) Wholesale/ Rental/ Vehicle- Mobile Home Trade:

- c. Rental of cloths and accessories; formal wear, etc.
- f. Automobiles, truck, recreational vehicle, motorcycles and boat sales and service (see also major and minor repair)

(12) Construction:

- a. Licensed contractor; general, electrical, plumbing, mechanical, etc. excluding outside storage
- c. Construction office; temporary, including modular office (see also section 9-4-103)
- e. Building supply; lumber and materials sales, plumbing and/or electrical supply excluding outside storage
- f. Hardware store

(13) Transportation:

- b. Bus station; passenger and related freight
- c. Taxi or limousine service
- e. Parcel delivery service
- f. Ambulance service

(14) Manufacturing/ Warehousing:

c. Bakery; production, storage and shipment facilities

(15) Other Activities (not otherwise listed - all categories):* None

CDF (Downtown Commercial Fringe) Special Uses

(1) General:* None

(2) Residential:

- d. Land use intensity multifamily (LUI) development rating 50 per Article K
- e. Land use intensity multifamily (LUI) development rating 67 per Article K
- j. Residential quarters for resident manager, supervisor or caretaker; including mobile homes
- m. Shelter for homeless or abused
- n. Retirement center or home
- o. Nursing, convalescent center or maternity home; major care facility
- o.(1). Nursing, convalescent center or maternity home; minor care facility
- r. Fraternity or sorority house

(3) Home Occupations (see all categories):

- a. Home occupation; including barber and beauty shops
- c. Home occupation; including manicure, pedicure or facial salon

(4) Governmental:

- a. Public utility building or use
- (5) Agricultural/ Mining:* None

(6) Recreational/ Entertainment:

- d. Game center
- i. Commercial recreation; indoor and outdoor not otherwise listed
- 1. Billiard parlor or pool hall
- m. Public or private club

(7) Office/ Financial/ Medical:* None

(8) Services:

- a. Child day care facilities
- b. Adult day care facilities
- 1. Convention center; private
- x. Dance studio
- bb. Civic organizations
- cc. Trade or business organizations
- hh. Exercise and weight loss studios; indoor only

(9) Repair:

- a. Major repair; as an accessory or principal use
- b. Minor repair; as an accessory or principal use

(10) Retail Trade:

- b. Gasoline or automotive fuel sales; accessory or principal use, retail
- g. Fish market; excluding processing or packing
- j. Restaurant; regulated outdoor activities
- t. Hobby or craft shop
- u. Pet shop (see also animal boarding; outside facility)

(11) Wholesale/ Rental/ Vehicle- Mobile Home Trade:* None

(12) Construction:

d. Building supply; lumber and materials sales, plumbing and/or electrical supply including outside storage

(13) Transportation:

h. Parking lot or structure; principal use

(14) Manufacturing/ Warehousing:

g. Cabinet, woodwork or frame shop; excluding furniture manufacturing or upholstery

(15) Other Activities (not otherwise listed - all categories):

- a. Other activities; personal services not otherwise listed
- b. Other activities; professional activities not otherwise listed
- c. Other activities; commercial services not otherwise listed
- d. Other activities; retail sales not otherwise listed

PROPOSED ZONING

CD (Downtown Commercial) Permitted Uses

(1) General:

- a. Accessory use or building
- b. Internal service facilities
- c. On-premise signs per Article N
- e. Temporary uses; of listed district uses
- f. Retail sales; incidental
- g. Incidental assembly of products sold at retail or wholesale as an accessory to principle use

(2) Residential:

- c. Multi-family development per Article 1
- i. Residential quarters for resident manager, supervisor or caretaker; excluding mobile home
- n. Retirement center or home
- o. Nursing, convalescent center or maternity home; major care facility
- q. Room renting

(3) Home Occupations (see all categories):*None

(4) Governmental:

- a. Public utility building or use
- b. City of Greenville municipal government building or use (see also section 9-4-103)
- c. County or state government building or use not otherwise listed; excluding outside storage and major or minor repair
- d. Federal government building or use
- g. Liquor store, state ABC

(5) Agricultural/Mining:

a. Farming; agriculture, horticulture, forestry (see also section 9-4-103)

(6) Recreational/ Entertainment:

- f. Public park or recreational facility
- g. Private noncommercial park or recreation facility
- h. Commercial recreation; indoor only, not otherwise listed
- j. Bowling alleys
- o. Theater; movie or drama, including outdoor facility
- s. Athletic club; indoor only

(7) Office/ Financial/ Medical:

- a. Office; professional and business, not otherwise listed
- b. Operational/processing center
- c. Office; customer service not otherwise listed, including accessory service delivery vehicle parking and indoor storage
- d. Bank, savings and loan or other savings or investment institutions
- e. Medical, dental, ophthalmology or similar clinic, not otherwise listed
- f. Veterinary clinic or animal hospital (see also animal boarding; outside facility, kennel and stable)
- g. Catalogue processing center

(8) Services:

- c. Funeral home
- e. Barber or beauty shop
- f. Manicure, pedicure, or facial salon
- j. College or other institutions of higher learning
- k. Business or trade school
- n. Auditorium
- o. Church or place of worship (see also section 9-4-103)
- p. Library
- q. Museum
- r. Art Gallery
- s. Hotel, motel, bed and breakfast inn; limited stay lodging (see also residential quarters for resident manager, supervisor or caretaker and section 9-4-103)
- u. Art studio including art and supply sales
- v. Photography studio including photo and supply sales
- w. Recording studio
- x. Dance studio
- y. Television, and/or radio broadcast facilities including receiving and transmission equipment and towers or cellular telephone and wireless communication towers [unlimited height, except as provided by regulations]
- z. Printing or publishing service including graphic art, map, newspapers, magazines and books
- aa. Catering service including food preparation (see also restaurant; conventional and fast food)
- bb. Civic organizations
- cc. Trade or business organizations
- hh. Exercise and weight loss studios; indoor only
- kk. Launderette; household users
- ll. Dry cleaners; household users
- oo. Clothes alteration or shoe repair shop

(9) Repair:

- f. Appliance; household and office equipment repair
- g. Jewelry, watch, eyewear or other personal item repair

(10) Retail Trade:

- a. Miscellaneous retail sales; non-durable goods, not otherwise listed
- c. Grocery; food or beverage, off premise consumption (see also Wine Shop)
- c.1 Wine shop (see also section 9-4-103)
- d. Pharmacy
- e. Convenience store (see also gasoline sales)
- f. Office and school supply, equipment sales
- h. Restaurant; conventional
- i. Restaurant; fast food
- 1. Electric; stereo, radio, computer, television, etc. sales and accessory repair
- m. Appliance; household use, sales and accessory repair, excluding outside storage
- p. Furniture and home furnishing sales not otherwise listed
- q. Floor covering, carpet and wall covering sales
- r. Antique sales; excluding vehicles
- s. Book or card store, news stand
- t. Hobby or craft shop
- u. Pet shop (see also animal boarding; outside facilities)
- v. Video or music store; records, tape, compact disk, etc. sales
- w. Florist
- x. Sporting goods sales and rental shop
- y. Auto part sales (see also major and minor repair)
- ee. Christmas tree sales lot; temporary only (see also section 9-4-103)

(11) Wholesale/ Rental/ Vehicle- Mobile Home Trade:

- c. Rental of cloths and accessories; formal wear, etc.
- d. Rental of automobiles, noncommercial trucks or trailers, recreational vehicle, motorcycles and boats

(12) Construction:

- a. Licensed contractor; general, electrical, plumbing, mechanical, etc. excluding outside storage
- c. Construction office; temporary, including modular office (see also section 9-4-103)
- f. Hardware store

(13) Transportation:

- b. Bus station; passenger and related freight
- c. Taxi or limousine service
- e. Parcel delivery service
- h. Parking lot or structure; principal use

(14) Manufacturing/ Warehousing:

- g. Cabinet, woodwork or frame shop; excluding furniture manufacturing or upholstery
- h. Engraving; metal, glass or wood

(15) Other Activities (not otherwise listed - all categories): * None

CD (Downtown Commercial) Special Uses

- (1) General:* None
- (2) Residential:
- e.(1) Dormitory development

(3) Home Occupations (see all categories):* None

(4) Governmental:* None

(5) Agricultural/ Mining:* None

(6) Recreational/ Entertainment:

- d. Game center
- 1. Billiard parlor or pool hall
- m. Public or private club
- t. Athletic club; indoor and outdoor facilities

(7) Office/ Financial/ Medical:* None

(8) Services:

- a. Child day care facilities
- b. Adult day care facilities
- i. School; kindergarten or nursery (see also section 9-4-103)
- 1. Convention center; private

(9) *Repair*:

b. Minor repair; as an accessory or principal use

(10) Retail Trade:

- b. Gasoline or automotive fuel sales; accessory or principal use, retail
- g. Fish market; excluding processing or packing
- j. Restaurant; regulated outdoor activities
- n. Appliance; commercial use, sales and accessory repair, excluding outside storage

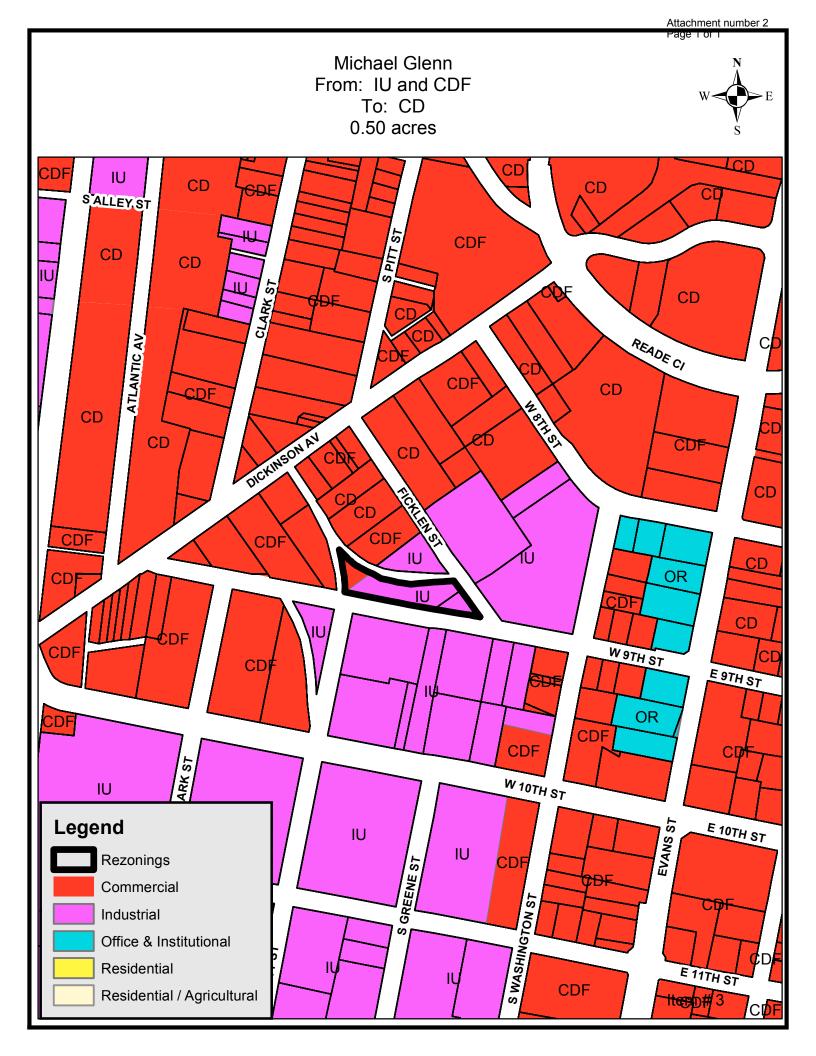
aa. Pawnbroker

(11) Wholesale/ Rental/ Vehicle- Mobile Home Trade:* None

- (12) Construction:* None
- (13) Transportation:* None
- (14) Manufacturing/ Warehousing:
- y. Recycling collection station or facilities

(15) Other Activities (not otherwise listed - all categories):

- a. Other activities; personal services not otherwise listed
- b. Other activities; professional activities not otherwise listed
- c. Other activities; commercial services not otherwise listed
- d. Other activities; retail sales not otherwise listed



04/30/07

BUFFERYARD SETBACK AND VEGETATION SCREENING CHART

For Illustrative Purposes Only

PROPOSED LAND USE CLASS (#)		ADJACENT F	PERMITTED LAND U	SE CLASS (#)			ACANT ZONE OR FORMING USE	PUBLIC/PRIVATE STREETS OR R.R
	Single-Family Residential (1)	Multi-Family Residential (2)	Office/Institutional, light Commercial, Service (3)	Heavy Commercial, Light Industry (4)	Heavy Industrial (5)	Residential (1) - (2)	Non-Residential (3) - (5)	
Multi-Family Development (2)	C	В	Β.	В	В	С	В	А
Office/Institutional, Light Commercial, Service (3)	D	D	В	В	В	D	В	A
Heavy Commercial, Light Industry (4)	E	E	B	В	В	E	В	A
Heavy Industrial (5)	F	F	В	В	В	F	В	A

	Bufferyard A (st	reet yard)
Lot Size	Width	For every 100 linear feet
Less than 25,000 sq.ft.	4'	2 large street trees
25,000 to 175,000 sq.ft.	6'	2 large street trees
Over 175,000 sq.ft.	10'	2 large street trees

Bufferyard B (no sci	reen required)
Lot Size	Width
Less than 25,000 sq.ft.	4'
25,000 to 175,000 sq.ft.	6'
Over 175,000 sq.ft.	10'

Width	For every 100 linear feet
10'	3 large evergreen trees
	4 small evergreens
	16 evergreen shrubs

Where a fence or evergreen hedge (additional materials) is provided, the bufferyard width may be reduced to eight (8) feet.

Bufferyard E (screen required)	
Width	For every 100 linear feet
30'	6 large evergreen trees 8 small evergreens 26 evergreen shrubs
	nay be reduced by fifty (50%) percent if a nedge (additional material) or earth berm is provided.

Bufferyard D (screen required)	
Width	For every 100 linear feet
20'	4 large evergreen trees 6 small evergreens 16 evergreen shrubs

Bufferyard width may be reduced by fifty (50%) percent if a fence, evergreen hedge (additional material) or earth berm is provided.

Width	For every 100 linear feet
50'	8 large evergreen trees 10 small evergreens 36 evergreen shrubs
	th may be reduced by fifty (50%) percent if a n hedge (additional material) or earth berm is provided.

Parking Area: Thirty (30) inch high screen required for all parking areas located within fifty (50) feet of a street right-of-way.


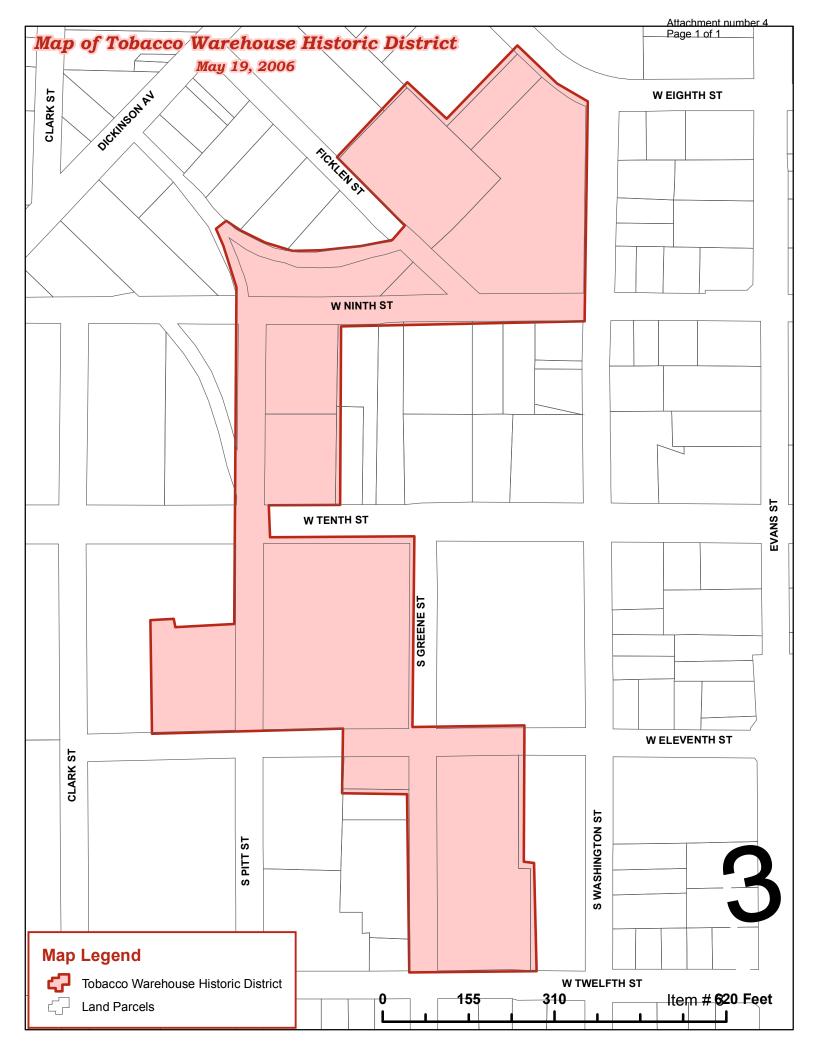


Illustration: Maximum allowable density in Residential Zoning Districts



MEMORANDUM

TO: Chantae M. Gooby, Planning & CD

FROM: Rik DiCesare, P.E., PTOE, City Traffic Engineer

RDC

SUBJECT: Rezoning Thoroughfare/Traffic Volume Report for September 17, 2013, Planning & Zoning Commission Meeting

DATE: September 9, 2013

We have reviewed the following rezoning request:

Case #13-07 Kenneth M. Lloyd

Based on possible uses permitted by the requested rezoning, the proposed rezoning classification could generate 2764 trips to and from the site on Farmville Blvd, which is a net increase of 2697 additional trips per day.

During the review process, measures to mitigate traffic impacts will be determined.

Case #13-08 Michael Glenn

Based on the analysis comparing the existing zoning (17 daily trips) and requested rezoning, the proposed rezoning classification could generate 53 trips to and from the site on W. 9th Street, which is a net increase of 36 trips per day. Since the additional traffic will be dispersed to 3 adjacent thoroughfares the impact on traffic along these thoroughfares is negligible. Therefore, a traffic volume report was not generated.

Case #13-09 Stow Management, Inc.

Based on possible uses permitted by the requested rezoning, the proposed rezoning classification could generate 5074 trips to and from the site via Memorial Drive, which is a net increase of 547 additional trips per day.

During the review process, measures to mitigate traffic impacts will be determined.

If you have any questions, do not hesitate to contact me at Ext. 4066, or Stacey Pigford at Ext. 4678.

cc: Stacey Pigford, P.E., Assistant Traffic Engineer



City of Greenville, North Carolina

Meeting Date: 9/17/2013 Time: 6:30 PM

Title of Item:Ordinance requested by Stow Management, Incorporated to rezone 8.322 acres
located at northeast corner of the intersection of Staton House Road and
Greenpark Drive from IU (Unoffensive Industry) to CH (Heavy Commercial).

Explanation: Abstract:

The City has received a request from Stow Management, Incorporated to rezone 8.322 acres located at northeast corner of the intersection of Staton House Road and Greenpark Drive from IU (Unoffensive Industry) to CH (Heavy Commercial).

Required Notices:

Planning and Zoning meeting notice (property owner and adjoining property owner letter) mailed on September 3, 2013. On-site sign(s) posted on September 3, 2013. City Council public hearing notice (property owner and adjoining property owner letter) mailed on - N/A. Public hearing legal advertisement published on - N/A.

Comprehensive Plan:

The subject property is located in Vision Area A.

Memorial Drive is considered a "gateway" corridor from the Tar River and continuing north. Gateway corridors serve as primary entranceways into the City and help define community character. Gateway corridors may accommodate a variety of intensive, large scale uses, in appropriately located focus areas with lower intensity office and/or high density residential development in the adjacent transition areas.

There is a designated intermediate focus area located at the intersection of North

Memorial Drive and Belvoir Highway. These nodes typically contain between 50,000 to 150,000 square feet of conditioned floor space.

The Future Land Use Plan Map recommends commercial (C) at the focus area transitioning to industry (I) to the north and west and conservation/open space (COS) to the south as a buffer to the interior medium density residential (MDR) and to identify potential environmental constraints.

Further, the Future Land Use Plan Map recommends industry (I) south of the Martin Luther King, Jr. Highway / North Memorial Drive interchange with COS to identify potential environmental constraints.

Thoroughfare/Traffic Volume Report Summary (PWD - Engineering Division):

Based on possible uses permitted by the requested rezoning, the proposed rezoning classification could generate 5,074 trips to and from the site via North Memorial Drive, which is a net increase of 547 additional trips per day.

During the review process, measures to mitigate traffic impacts will be determined.

History/Background:

In 1969, the subject property was zoned IU (Unoffensive Industry).

The subject property is comprised of Lots 15-19 on the approved preliminary plat for North Green Commercial Park.

Present Land Use:

Vacant

Water/Sewer:

Water and sanitary sewer are available at the property.

Historic Sites:

There are no known effects on designated sites.

Environmental Conditions/Constraints:

There are no known effects on the designated area.

Surrounding Land Uses and Zoning:

North: IU - Vacant (portion under common ownership as applicant) South: IU - Colony Tire The Fuel Dock Truckstop East: CH - Sheetz Convenience Store and vacant West: IU - Vacant (under common ownership as applicant) and stormwater facility

Density Estimates:

Under the current zoning (IU), the site could accommodate a building of 79,751+/- square feet of mini-storage/conventional and fast food restaurant space.

Under the current zoning (CH), the site could accommodate a building of 79,751+/- square feet of retail/mini-storage/conventional and fast food restaurant space.

The anticipated build-out time is 3-5 years.

Additional Staff Comments:

The property is located outside of the recognized Industrial Area.

The size of the subject property is small in comparison to the adjacent property proposed for industrial use. An amendment to the Future Land Use Plan Map may be necessary in light of future rezonings.

existing and proposed zoning distrticts as listed under Title 9, Chpater 4, Article

Fiscal Note: No cost to the City. **Recommendation:** In staff's opinion, the request is in general compliance with Horizons: Greenville's Community Plan and the Future Land Use Plan Map. "General compliance with the comprehensive plan" should be construed as meaning the requested zoning is recognized as being located in a transition area and that the requested zoning (i) is currently contiguous, or is reasonably anticipated to be contiguous in the future, to specifically recommended and desirable zoning of like type, character, or compatibility, (ii) is complementary with objectives specifically recommended in the Horizons Plan, (iii) is not anticipated to create or have an unacceptable impact on adjacent area properties or travel ways, and (iv) preserves the desired urban form. It is recognized that in the absence of more detailed plans, subjective decisions must be made concerning scale, dimension, configuration, and location of the requested zoning in the particular case. Staff is not recommending approval of the requested zoning; however, staff does not have any specific objection to the requested zoning. Note: in addition to the other criteria, the Planning and Zoning Commission and City Council shall consider the entire range of permitted and special uses for the

Viewing Attachments Requires Adobe Acrobat. Click here to download.

Attachments / click to download

Location Map

Survey

Bufferyard and Vegetation Standards

traffic report

List_of_uses_IU_to_CH_962698

EXISTING ZONING

IU (Unoffensive Industry) Permitted Uses

- (1) General:
- a. Accessory use or building
- b. Internal service facilities
- c. On-premise signs per Article N
- d. Off-premise signs per Article N
- e. Temporary uses; of listed district uses
- f. Retail sales; incidental
- g. Incidental assembly of products sold at retail or wholesale as an accessory to principle use
- (2) Residential:* None
- (3) Home Occupations (see all categories):*None

(4) Governmental:

- a. Public utility building or use
- b. City of Greenville municipal government building or use (see also section 9-4-103)
- c. County or state government building or use not otherwise listed; excluding outside storage and major or minor repair
- d. Federal government building or use
- e. County government operation center

(5) Agricultural/Mining:

- a. Farming; agriculture, horticulture, forestry (see also section 9-4-103)
- b. Greenhouse or plant nursery; including accessory sales
- d. Farmers market
- e. Kennel (see also section 9-4-103)
- f. Stable; horse only (see also section 9-4-103)
- g. Stable; per definition (see also section 9-4-103)
- h. Animal boarding not otherwise listed; outside facility, as an accessory or principal use

(6) Recreational/Entertainment:

- f. Public park or recreational facility
- g. Private noncommercial park or recreational facility
- p. Circus, carnival or fairs

(7) Office/ Financial/ Medical:

- b. Operation/processing center
- c. Office; customer service not otherwise listed, including accessory service delivery vehicle parking and indoor storage
- f. Veterinary clinic or animal hospital (see also animal boarding; outside facility, kennel and stable)
- g. Catalogue processing center

(8) Services:

n. Auditorium

- s. Hotel, motel, bed and breakfast inn; limited stay lodging (see also residential quarters for resident manager, supervisor or caretaker and section 9-4-103)
- z. Printing or publishing service including graphic art, map, newspapers, magazines and books
- aa. Catering service including food preparation (see also restaurant; conventional and fast food)
- bb. Civic organization
- gg. Vocational rehabilitation center
- mm. Commercial laundries; linen supply
- nn. Industrial laundries
- y. Television, and/or radio broadcast facilities including receiving and transmission equipment and towers or cellular telephone and wireless communication towers [unlimited height, except as provided by regulations]

(9) Repair:

- b. Minor repair; as an accessory or principal use
- c. Upholster; automobile, truck, boat or other vehicle, trailer or van
- d. Upholsterer; furniture
- f. Appliance; household and office equipment repair
- h. Appliance; commercial and industrial equipment repair not otherwise listed

(10) Retail Trade:

- b. Gasoline or automotive fuel sale; accessory or principal use, retail
- h. Restaurant; conventional
- i. Restaurant; fast food
- cc. Farm supply and commercial implement sales

(11) Wholesale/ Rental/ Vehicle- Mobile Home Trade:

- a. Wholesale; durable and nondurable goods, not otherwise listed
- d. Rental of automobile, noncommercial trucks or trailers, recreational vehicles, motorcycles and boats
- e. Rental of tractors and/or trailers, or other commercial or industrial vehicles or machinery

(12) Construction:

- b. Licensed contractor; general, electrical, plumbing, mechanical, etc. including outside storage
- c. Construction office; temporary, including modular office (see also section 9-4-103)
- d. Building supply; lumber and materials sales, plumbing and/or electrical supply including outside storage

(13) Transportation:

- a. Railroad freight or distribution and/or passenger station
- d. Truck terminal or distribution center
- e. Parcel delivery service
- f. Ambulance service
- g. Airport and related activities; private
- h. Parking lot or structure; principal use

(14) Manufacturing/ Warehousing:

- a. Ice plant and freezer lockers
- b. Dairy; production, storage and shipment facilities

- c. Bakery; production, storage and shipment facilities
- d. Stone or monument cutting, engraving
- g. Cabinet, woodwork or frame shop; excluding furniture manufacturing or upholster
- h. Engraving; metal, glass or wood
- j. Moving and storage; including outside storage
- k. Mini-storage warehouse, household; excluding outside storage
- 1. Warehouse or mini-storage warehouse, commercial or industrial; including outside storage
- m. Warehouse; accessory to approved commercial or industrial uses within a district; excluding outside storage
- o. Feed and grain elevator, mixing, redrying, storage or sales facility
- p. Tobacco redrying or processing plant
- s. Manufacture of nonhazardous products; general, including nonhazardous and nontoxic chemicals and/or materials not otherwise listed
- t. Manufacture of nonhazardous medical supplies or medical products, including distribution
- u. Tire recapping or retreading plant
- v. Bottling or packing plant for nonhazardous materials or products
- y. Recycling collection station of facilities
- cc. Manufacture of pharmaceutical, biological, botanical, medical, and cosmetic products, and related materials

(15) Other Activities (not otherwise listed - all categories): * None

IU (Unoffensive Industry) Special Uses

(1) General:* None

(2) Residential:

- i. Residential quarters for resident manager, supervisor or caretaker; excluding mobile home
- j. Residential quarters for resident manager, supervisor or caretaker; including mobile home
- o. Nursing, convalescent center or maternity home; major care facility
- (3) Home Occupations (see all categories):* None
- (4) Governmental:* None
- (5) Agricultural/Mining:* None
- (6) Recreational/ Entertainment:
- e. Miniature golf or putt-putt course
- i. Commercial recreation; indoor and outdoor, not otherwise listed
- k. Firearm ranges; indoor or outdoor
- (7) Office/ Financial/ Medical:
- a. Office; professional and business, not otherwise listed

(8) Services:

- a. Child day care facilities
- b. Adult day care facilities
- 1. Convention center; private
- o. Church or place of worship (see also section 9-4-103)
- s.(1). Hotel, motel, bed and breakfast inn; extended stay lodging (see also residential quarters for resident manager, supervisor or caretaker and section 9-4-103)

(9) Repair:

a. Major repair; as an accessory or principal use

(10) Retail Trade:

- j. Restaurant; regulated outdoor activities
- (11) Wholesale/ Rental/ Vehicle- Mobile Home Trade:
- g. Mobile home sales including accessory mobile home office
- (12) Construction:* None
- (13) Transportation:
- c. Taxi and limousine service
- (14) Manufacturing/ Warehousing:
- z. Metallurgy, steel fabrication, welding
- (15) Other Activities (not otherwise listed all categories):
- c. Other activities; commercial services not otherwise listed
- e. Other activities; industrial services not otherwise listed

PROPOSED ZONING

CH (Heavy Commercial) Permitted Uses

(1) General:

- a. Accessory use or building
- b. Internal service facilities
- c. On-premise signs per Article N
- d. Off-premise signs per Article N
- e. Temporary uses; of listed district uses
- f. Retail sales; incidental
- g. Incidental assembly of products sold at retail or wholesale as an accessory to principle use
- (2) Residential:* None

(3) Home Occupations (see all categories):*None

- (4) Governmental:
- a. Public utility building or use

- b. City of Greenville municipal government building or use (see also section 9-4-103)
- c. County or state government building or use not otherwise listed; excluding outside storage and major or minor repair
- d. Federal government building or use
- e. County government operation center
- g. Liquor store, state ABC

(5) Agricultural/Mining:

- a. Farming; agriculture, horticulture, forestry (see also section 9-4-103)
- b. Greenhouse or plant nursery; including accessory sales
- d. Farmers market
- e. Kennel (see also section 9-4-103)
- h. Animal boarding not otherwise listed; outside facility, as an accessory or principal use

(6) Recreational/Entertainment:

- b. Golf course; par three
- c. Golf driving range
- c.(1). Tennis club; indoor and outdoor facilities
- e. Miniature golf or putt-putt course
- f. Public park or recreational facility
- h. Commercial recreation; indoor only, not otherwise listed
- i. Commercial recreation; indoor and outdoor, not otherwise listed
- j. Bowling alleys
- n. Theater; movie or drama, indoor only
- o. Theater; movie or drama, including outdoor facility
- q. Circus, carnival or fair, temporary only (see also section 9-4-103)
- s. Athletic club; indoor only
- t. Athletic club; indoor and outdoor facility

(7) Office/ Financial/ Medical:

- a. Office; professional and business, not otherwise listed
- b. Operation/processing center
- c. Office; customer service not otherwise listed, including accessory service delivery vehicle parking and indoor storage
- d. Bank, savings and loan or other savings or investment institutions
- e. Medical, dental, ophthalmology or similar clinic, not otherwise listed
- f. Veterinary clinic or animal hospital (see also animal boarding; outside facility, kennel and stable)
- g. Catalogue processing center

(8) Services:

- c. Funeral home
- e. Barber or beauty shop
- f. Manicure, pedicure, or facial salon
- n. Auditorium
- o. Church or place of worship (see also section 9-4-103)
- q. Museum
- r. Art Gallery
- s. Hotel, motel, bed and breakfast inn; limited stay lodging (see also residential quarters for resident manager, supervisor or caretaker and section 9-4-103)
- u. Art studio including art and supply sales

- v. Photography studio including photo and supply sales
- y. Television, and/or radio broadcast facilities including receiving and transmission equipment and towers or cellular telephone and wireless communication towers [unlimited height, except as provided by regulations]
- z. Printing or publishing service including graphic art, map, newspapers, magazines and books
- aa. Catering service including food preparation (see also restaurant; conventional and fast food)
- bb. Civic organization
- cc. Trade or business organization
- hh. Exercise and weight loss studio; indoor only
- kk. Launderette; household users
- ll. Dry cleaners; household users
- mm. Commercial laundries; linen supply
- oo. Clothes alteration or shoe repair shop
- pp. Automobile wash

(9) *Repair*:

- b. Minor repair; as an accessory or principal use
- c. Upholster; automobile, truck, boat or other vehicle, trailer or van
- d. Upholsterer; furniture
- f. Appliance; household and office equipment repair
- g. Jewelry, watch, eyewear or other personal item repair

(10) Retail Trade:

- a. Miscellaneous retail sales; non-durable goods, not otherwise listed
- b. Gasoline or automotive fuel sale; accessory or principal use
- c. Grocery; food or beverage, off premise consumption (see also Wine Shop)
- c.1 Wine shop (see also section 9-4-103)
- d. Pharmacy
- e. Convenience store (see also gasoline sales)
- f. Office and school supply, equipment sales
- g. Fish market; excluding processing or packing
- h. Restaurant; conventional
- i. Restaurant; fast food
- k. Medical supply sales and rental of medically related products
- 1. Electric; stereo, radio, computer, television, etc. sales and accessory repair
- m. Appliance; household use, sales and accessory repair, excluding outside storage
- n. Appliance; commercial or industrial use, sales and accessory repair, including outside storage
- p. Furniture and home furnishing sales not otherwise listed
- q. Floor covering, carpet and wall covering sales
- r. Antique sales; excluding vehicles
- s. Book or card store, news stand
- t. Hobby or craft shop
- u. Pet shop (see also animal boarding; outside facility)
- v. Video or music store; records, tape, compact disk, etc. sales
- w. Florist
- x. Sporting goods sales and rental shop
- y. Auto part sales (see also major and minor repair)
- aa. Pawnbroker
- bb. Lawn and garden supply and household implement sales and accessory sales

- cc. Farm supply and commercial implement sales
- ee. Christmas tree sales lot; temporary only (see also section 9-4-103)
- (11) Wholesale/ Rental/ Vehicle- Mobile Home Trade:
- a. Wholesale; durable and nondurable goods, not otherwise listed
- b. Rental of home furniture, appliances or electronics and medically related products (see also (10) k.)
- c. Rental of cloths and accessories; formal wear, etc.
- d. Rental of automobile, noncommercial trucks or trailers, recreational vehicles, motorcycles and boats
- e. Rental of tractors and/or trailers, or other commercial or industrial vehicles or machinery
- f. Automobiles, truck, recreational vehicle, motorcycles and boat sales and service (see also major and minor repair)
- g. Mobile home sales including accessory mobile home office

(12) Construction:

- a. Licensed contractor; general, electrical, plumbing, mechanical, etc. excluding outside storage
- c. Construction office; temporary, including modular office (see also section 9-4-103)
- d. Building supply; lumber and materials sales, plumbing and/or electrical supply excluding outside storage
- f. Hardware store

(13) Transportation:

- c. Taxi or limousine service
- e. Parcel delivery service
- f. Ambulance service
- h. Parking lot or structure; principal use

(14) Manufacturing/ Warehousing:

- a. Ice plant and freezer lockers
- b. Dairy; production, storage and shipment facilities
- c. Bakery; production, storage and shipment facilities
- g. Cabinet, woodwork or frame shop; excluding furniture manufacturing or upholster
- h. Engraving; metal, glass or wood
- i. Moving and storage of nonhazardous materials; excluding outside storage
- k. Mini-storage warehouse, household; excluding outside storage
- m. Warehouse; accessory to approved commercial or industrial uses within a district; excluding outside storage
- u. Tire recapping or retreading plant

(15) Other Activities (not otherwise listed - all categories):* None

CH (Heavy Commercial) Special Uses

- (1) General:* None
- (2) Residential:
- i. Residential quarters for resident manager, supervisor or caretaker; excluding mobile home

- j. Residential quarters for resident manager, supervisor or caretaker; including mobile home
- (3) Home Occupations (see all categories):* None
- (4) Governmental:* None
- (5) Agricultural/Mining:* None
- (6) Recreational/ Entertainment:
- d. Game center
- l. Billiard parlor or pool hall
- m. Public or private club
- r. Adult uses

(7) Office/ Financial/ Medical:* None

(8) Services:

- a. Child day care facilities
- b. Adult day care facilities
- 1. Convention center; private
- dd. Massage establishment

(9) Repair:

a. Major repair; as an accessory or principal use

(10) Retail Trade:

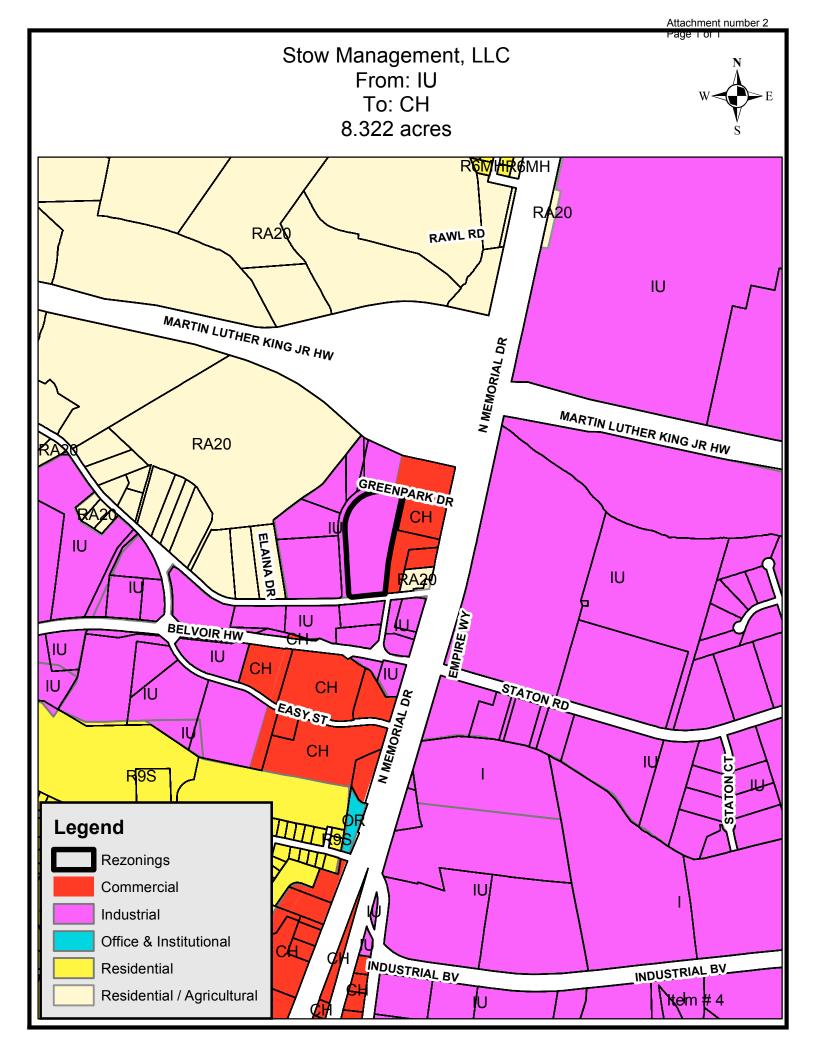
- j. Restaurant; regulated outdoor activities
- n. Appliance; commercial use, sales and accessory repair, excluding outside storage
- z. Flea market
- (11) Wholesale/ Rental/ Vehicle- Mobile Home Trade:* None
- (12) Construction:* None
- (13) Transportation:* None

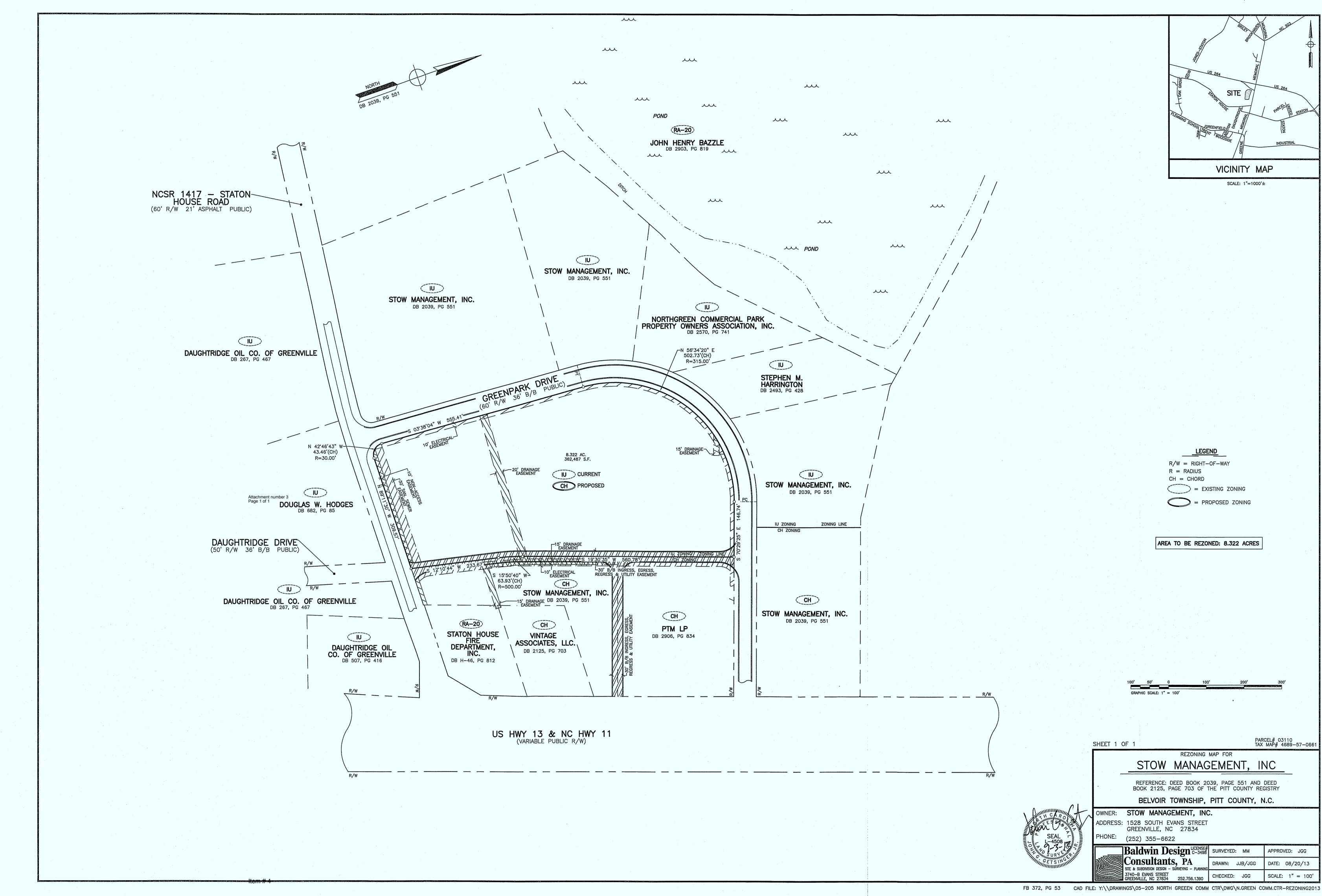
(14) Manufacturing/ Warehousing:

- d. Stone or monument cutting, engraving
- j. Moving and storage; including outside storage
- 1. Warehouse or mini-storage warehouse, commercial or industrial; including outside storage
- y. Recycling collection station or facilities

(15) Other Activities (not otherwise listed - all categories):

- a. Other activities; personal services not otherwise listed
- b. Other activities; professional activities not otherwise listed
- c. Other activities; commercial services not otherwise listed
- d. Other activities; retail sales not otherwise listed





04/30/07

BUFFERYARD SETBACK AND VEGETATION SCREENING CHART

For Illustrative Purposes Only

Bufferyard Requ	uirments: Matel	h proposed land u	se with adjacent per	mitted land use or	adjacent vacan	t zone/nonconform	ing use to determine a	oplicable bufferyard.
PROPOSED LAND USE CLASS (#)		ADJACENT PERMITTED LAND USE CLASS (#)				ADJACENT N NONCON	PUBLIC/PRIVATE STREETS OR R.R.	
	Single-Family Residential (1)	Multi-Family Residential (2)	Office/Institutional, light Commercial, Service (3)	Heavy Commercial, Light Industry (4)	Heavy Industrial (5)	Residential (1) - (2)	Non-Residential (3) - (5)	
Multi-Family Development (2)	С	В	В	В	B	С	В	A
Office/Institutional, Light Commercial, Service (3)	D	D	В	В	В	D	В	A
Heavy Commercial, Light Industry (4)	ε	Е	В	в	В	E	8	A
Heavy Industrial (5)	F	F	В	В	B	F	В	A

	Bufferyard A	(street yard)		
Lot Size	Width	For every 100 linear feet		
Less than 25,000 sq.ft. 4' 2 large street trees				
25,000 to 175,000 sq.ft.	6'	2 large street trees		
Over 175,000 sq.ft. 10' 2 large street trees				
Street tree	s may count tow	ard the minimum acreage.		

Bufferyard B (no	screen required)
Lot Size	Width
Less than 25,000 sq.ft.	4'
25,000 to 175,000 sq.ft.	6'
Over 175,000 sq.ft.	10'

Buf	feryard C (screen required)
Width	For every 100 linear feet
10'	3 large evergreen trees 4 small evergreens 16 evergreen shrubs

Where a fence or evergreen hedge (additional materials) is provided, the bufferyard width may be reduced to eight (8) feet.

	Bufferyard E (screen required)
Width	For every 100 linear feet
30'	6 large evergreen trees 8 small evergreens 26 evergreen shrubs
	h may be reduced by fifty (50%) percent if a en hedge (additional material) or earth berm is provided.

Width	For every 100 linear feet
20'	4 large evergreen trees 6 small evergreens 16 evergreen shrubs
20	-

evergreen hedge (additional material) or earth berm is provided.

	Bufferyard F (screen required)
Width	For every 100 linear feet
50'	8 large evergreen trees 10 small evergreens 36 evergreen shrubs
	d width may be reduced by fifty (50%) percent if a rgreen hedge (additional material) or earth berm is provided.

Parking Area: Thirty (30) inch high screen required for all parking areas located within fifty (50) feet of a street right-of-way.

Property Information Current Zoning: IU (Unoffensive Industry) Proposed Zoning: CH (Heavy Commercial) Current Acreage: 8.322 acres Location: Memorial Dr, just north of Staton House Rd Points of Access: Staton House Rd, Memorial Drive Location: Memorial Dr., just north of Staton House Rd Dist of Access: Staton House Rd, Memorial Drive Location: Memorial Drive State maintained Description/cross section 4-lane divided, grass median Right of way width (ft) 190 Speed Limit (mph) 45 Current ADT: 20,200 (*) Utimate Design ADT: 35,000 vehicles/day (**) Controlled Access No Thoroughfare Plan Status: Major Thoroughfare Other Information: There are no sidewalks along Memorial Drive that service this property. Notes: (*) 2010 NCDOT count adjusted with a 2% growth rate (**) Traffic volume based an aparating Evel of Service D for existing geometric conditions ADT - Average Daty Traffic Volume Transportation Improvement Program Status: No projects planned. Trips generated by proposed ase/change Current Zoning: 4,527 -vehicle trips/day (assumes full-build out) (* - These volumes are estimated and b	Case No: 13-09		NING THOROUGHFAF	: Stow Management, Inc.
Current Zoning: IU (Unoffensive Industry) Proposed Zoning: CH (Heavy Commercial) Current Acreage: 8.322 acres Location: Memorial Dr, just north of Staton House Rd Points of Access: Staton House Rd, Memorial Drive Transportation Background Information Location Map 1.) Memorial Drive- State maintained Existing Street Section Existing Street Section 4-lane divided, grass median Right of way width (ft) 190 Speed Limit (nph) 45 Current ADT: 20,200 (*) Ultimate Thoroughfare Street Section Thoroughfare Plan Status: Noor While/Gray Controlled Access No Thoroughfare Plan Status: Noor Orhoughfare Distage ADT: 35,000 vehicles/day (**) Controlled Access: No Notes: (*) 2010 NCDOT count adjusted with a 2% growth rate (**) Traffic vohume based an operating Level of Service D for existing geometric conditions ADT - Average Daily Traffic volume Transportation Improvement Program Status: No projects planned. Trips cenerated by proposed use/change Current Zoning: 4,527 -vehicle trips/day (*a) Proposed Zoning: 5,074 -vehicle trips/day (*) Estimated Net Change: increase of 547 vehicle trips/day (assumes full-build			and a second	
Proposed Zoning: CH (Heavy Commercial) Current Acreage: 8.322 acres Location: Memorial Dr, just north of Staton House Rd Points of Access: Staton House Rd, Memorial Drive Transportation Background Information Location: 1.) Memorial Drive-State maintained Ultimate Thoroughfare Street Section Description/cross section 4-lane divided, grass median Right of way width (ti) 190 Speed Limit (mph) 45 Current ADT: 20,200 (*) Ultimate Design ADT: 35,000 vehicles/day (*) Control Access No Thoroughfare Plan Status: Major Thoroughfare Other Information: There are no sidewalks along Memorial Drive that service this property. Notes: (*) 2010 NCDOT count adjusted with a 2% growth rate (*) ') Traffic volume based an oparating Level of Service D for existing geometric conditions ADT - Average Daily Traffic volume Transportation Improvement Program Status: No projects planned. Trips generated by proposed use/change Current Zoning: 4,527 -vehicle trips/day (*) Proposed Zoning: 5,074 -vehicle trips/day (*) Estimated Net Change: increase of 547 vehicle trips/day (assumes full-build out) (* - These volume				Oncernant on
Proposed Zoning: CH (Heavy Commercial) Current Acreage: 8.322 acres Location: Memorial Dr, just north of Staton House Rd Points of Access: Staton House Rd, Memorial Drive Controlled Background Information L) Memorial Drive - State maintained Existing Street Section Description/cross section Lexisting Street Section Description/cross section Description/cross section Lexisting Street Section Description/cross section Lexisting Composed Lexity Location Map Current ADT: Description/cross section Controlled Access No Thoroughfare Plan Status: Major Thoroughfare Other Information: There are no sidewalks along Memorial Drive that service this property. Notes: (*) 2010 NCDOT count adjusted with a 2% growth rate (**) Traffic volume Transportation Improvement Program Status: No projects planned. Trips generated by proposed uss/change Current Zoning: 4,527 -vchicle trips/day (*) Proposed Zoning: 5,074 -vchicle trips/day (*) Estimated Net Change: Increase of 547 vehicle trips/day (assumes full-build out) (* -These volumes are estimated and based on an average of the possible uses permitted by the current and proposed zoning.) Impact on Existing Roads The overall estimated trips presented above are distributed based on current traffic patterns. The estimated ADTs on Memorial Drive are as follows: L) Memorial Drive rows of Sile (40%): No build* ADT of 20,200 Estimated ADT with Current Zoning (full build) - 22,201	Current Zoning:	IU (Unoffer	sive Industry)	
Location: Memorial Dr, just north of Staton House Rd Points of Access: Staton House Rd, Memorial Drive Location Map Transportation Background Information Existing Street Section Ultimate Thoroughfare Street Section Description/cross section 4-lane divided, grass median 4-lane divided, grass median Right of way width (ft) 190 190 Speed Limit (mph) 45 190 Current ADT: 20,200 (*) Ultimate Design ADT: 35,000 vehicles/day (*) Controlled Access No Thoroughfare Plan Status: Major Thoroughfare Other Information: There are no sidewalks along Memorial Drive that service this property. Notes: (*) 2010 NCDOT count adjusted with a 2% growth rate (*) Traffic volume based an operating Level of Service D for existing geometric conditions ADT - Average Daily Traffic volume Mathed Net Change: Increase of 547 vehicle trips/day (*) Proposed Zoning: 5,074 -vehicle trips/day (*) Estimated Net Change: increase of 547 vehicle trips/day (assumes full-build out) (*) The overall estimated and based on an average of the possible uses permitted by the current and proposed zoning.) Impact on Existing Roads "No build" ADT of 20,200 Estimated ADT with Proposed Zoning (full build) - 22,201 22,011 </td <td>Proposed Zoning:</td> <td>CH (Heavy</td> <td>Commercial)</td> <td></td>	Proposed Zoning:	CH (Heavy	Commercial)	
Points of Access: Staton House Rd, Memorial Drive Location Map Transportation Background Information Advantage Description/cross section Alane divided, grass median Base divided with 0190 Speed Limit (mph) Adsort ADT: 20,200 (*) Ultimate Design ADT: 35,000 vehicles/day (**) Controlled Access No Thoroughfare Plan Status: Major Thoroughfare Other Information: There are no sidewalks along Memorial Drive that service this property. Notes: (*) 2010 NCDOT count adjusted with a 2% growth rate (*) Traffic volume based an operating Level of Service D for existing geometric conditions ADT - Average Daily Traffic volume Transportation Improvement Program Status: No projects planned. Estimated Net Change: increase of 547 vehicle trips/day (assumes full-build out) *. These volumes are estimated and based on an average of the possible uses permitted by the current and proposed zoning.) Impact on Existing Roads: 1.) Memorial Drive are as follows:	Current Acreage:	8.322 acres	• •	
Transportation Background Information 1.) Memorial Drive- State maintained Existing Street Section Ultimate Thoroughfare Street Section Description/cross section 4-lane divided, grass median Right of way width (ft) 190 Speed Limit (mph) 45 Current ADT: 20,200 (*) Ultimate Design ADT: 35,000 vehicles/day (**) Controlled Access No Thoroughfare Plan Status: Major Thoroughfare Other Information: There are no sidewalks along Memorial Drive that service this property. Notes: (*) 2010 NCDOT count adjusted with a 2% growth rate (**) Traffic volume based an operating Level of Service D for existing geometric conditions ADT - Average Dally Traffic volume Transportation Improvement Program Status: No projects planned. Erips generated by proposed use/change Current Zoning: 4,527 -vehicle trips/day (*) Proposed Zoning: 5,074 -vehicle trips/day (*) Estimated Net Change: increase of 547 vehicle trips/day (assumes full-build out) * - These volumes are estimated and based on an average of the possible uses permitted by the current and proposed zoning.) impact on Existing Roads The overall estimated trips presented above are distributed based on current traffic patterns. The estimated ADTs on Memorial Drive are as follows: 1.) Memorial Drive , North o	Location:	Memorial D	r, just north of Staton House Rd	
1.) Memorial Drive- State maintend Existing Street Section Ultimate Thoroughfare Street Section Description/cross section 4-lane divided, grass median 4-lane divided, grass median Right of way width (ft) 190 190 Speed Limit (mph) 45 190 Current ADT: 20,200 (*) Ultimate Design ADT: 35,000 vehicles/day (*) Controlled Access No Thoroughfare Plan Status: Major Thoroughfare Other Information: There are on sidewalks along Memorial Drive that service this property. Notes: (*) 2010 NCDOT count adjusted with a 2% growth rate (**) Traffic volume based an operating Level of Service D for existing geometric conditions ADT - Average Daily Traffic volume Transportation Improvement Program Status: No projects planned. Estimated Net Change: increase of 547 vehicle trips/day (assumes full-build out) * - These volumes are estimated and based on an average of the possible uses permitted by the current and proposed zoning.) Impact on Existing Roads The overall estimated trips presented above are distributed based on current traffic patterns. The estimated ADT son Memorial Drive are as follows: "No build" ADT of 20,200 Estimated ADT with Proposed Zoning (full build) – 22,230 Estimated ADT with Current Zoning (full build) – 22,011	Points of Access:	Staton Hous	e Rd, Memorial Drive	Location Map
Existing Street Section Ultimate Thoroughfare Street Section Description/cross section 4-lane divided, grass median Right of way widh (f) 190 Speed Limit (mph) 45 Current ADT: 20,200 (*) Ultimate Design ADT: 35,000 vehicles/day (*) Controlled Access No Thoroughfare Plan Status: Major Thoroughfare Other Information: There are no sidewalks along Memorial Drive that service this property. Notes: (*) 2010 NCDOT count adjusted with a 2% growth rate (**) Traffic volume based an operating Level of Service D for existing geometric conditions ADT – Average Daily Traffic volume Transportation Improvement Program Status: No projects planned. Crips generated by proposed use/change Current Zoning: 4,527 -vehicle trips/day (*) Proposed Zoning: 5,074 -vehicle trips/day (*) Stimated Net Change: increase of 547 vehicle trips/day (assumes full-build out) * * - These volumes are estimated and based on an average of the possible uses permitted by the current and proposed zoning.) mpact on Existing Roads The overall estimated trips presented above are distributed based on current traffic patterns. The estimated ADTs on Memorial Drive are as follows: 1.) Memorial Drive, North o	Transportation Bac	ekground Info	rmation	
Right of way width (ft) 190 Speed Limit (mph) 45 Current ADT: 20,200 (*) Ultimate Design ADT: 35,000 vehicles/day (*) Design ADT: 35,000 vehicles/day (**) Controlled Access No Thoroughfare Plan Status: Major Thoroughfare Other Information: There are no sidewalks along Memorial Drive that service this property. Notes: (*) 2010 NCDOT count adjusted with a 2% growth rate (**) Traffic volume based an operating Level of Service D for existing geometric conditions ADT – Average Daily Traffic volume Transportation Improvement Program Status: No projects planned. Crips generated by proposed use/change Current Zoning: 4,527 -vehicle trips/day (*) Y runes are estimated and based on an average of the possible uses permitted by the current and proposed zoning.) mpact on Existing Roads The overall estimated trips presented above are distributed based on current traffic patterns. The estimated ADTs on Memorial Drive are as follows: 1.) Memorial Drive , North of Site (40%): "No build" ADT of 20,200 Estimated ADT with Proposed Zoning (full build) – 22,230 Estimated ADT with Current Zoning (full build) – 22,201			Existing Street Section	
Speed Limit (mph) 45 Current ADT: 20,200 (*) Ultimate Design ADT: 35,000 vehicles/day (**) Controlled Access No Thoroughfare Plan Status: Major Thoroughfare Other Information: There are no sidewalks along Memorial Drive that service this property. Notes: (*) 2010 NCDOT count adjusted with a 2% growth rate (**) Traffic volume based an operating Level of Service D for existing geometric conditions ADT - Average Daily Traffic volume Transportation Improvement Program Status: No projects planned. Erips generated by proposed use/change Current Zoning: 4,527 Current Zoning: 4,527 -vehicle trips/day (*) Proposed Zoning: 5,074 -vehicle trips/day (*) Estimated Net Change: increase of 547 vehicle trips/day (assumes full-build out) * - These volumes are estimated and based on an average of the possible uses permitted by the current and proposed zoning.) mpact on Existing Roads The overall estimated trips presented above are distributed based on current traffic patterns. The estimated ADTs on Memorial Drive are as follows: 1.) Memorial Drive , North of Site (40%): "No build" ADT of 20,200 Estimated ADT with Proposed Zoning (full build) – 22,230 Estimated ADT with Current Zoning (full build) – 22,011				
Current ADT: 20,200 (*) Ultimate Design ADT: 35,000 vehicles/day (*) Design ADT: 35,000 vehicles/day (**) Controlled Access No Thoroughfare Plan Status: Major Thoroughfare Other Information: There are no sidewalks along Memorial Drive that service this property. Notes: (*) 2010 NCDOT count adjusted with a 2% growth rate. (**) Traffic volume based an operating Level of Service D for existing geometric conditions ADT - Average Daily Traffic volume Transportation Improvement Program Status: No projects planned. Crips generated by proposed use/change Current Zoning: 4,527 - vehicle trips/day (*) Proposed Zoning: Stimated Net Change: increase of 547 vehicle trips/day (assumes full-build out) * - These volumes are estimated and based on an average of the possible uses permitted by the current and proposed zoning.) mpact on Existing Roads The overall estimated trips presented above are distributed based on current traffic patterns. The estimated ADTs on Memorial Drive are as follows: 1.) Memorial Drive , North of Site (40%): "No build" ADT of 20,200 Estimated ADT with Proposed Zoning (full build) – 22,211			ALC: NOT THE REAL PROPERTY OF	190
Design ADT: 35,000 vehicles/day (**) Controlled Access No Thoroughfare Plan Status: Major Thoroughfare Other Information: There are no sidewalks along Memorial Drive that service this property. Notes: (*) 2010 NCDOT count adjusted with a 2% growth rate (**) Traffic volume based an operating Level of Service D for existing geometric conditions ADT – Average Daily Traffic volume Transportation Improvement Program Status: No projects planned. Crips generated by proposed use/change Exercise of 547 vehicle trips/day (*) Current Zoning: 4,527 -vehicle trips/day (assumes full-build out) * - These volumes are estimated and based on an average of the possible uses permitted by the current and proposed zoning.) mpact on Existing Roads The overall estimated trips presented above are distributed based on current traffic patterns. The estimated ADTs on Memorial Drive are as follows: "No build" ADT of 20,200 Ly Memorial Drive , North of Site (40%): "No build" ADT of 20,200 Estimated ADT with Proposed Zoning (full build) – 22,230 Estimated ADT with Current Zoning (full build) – 22,011				Ultimate Design ADT: 35,000 vehicles/day (**)
Controlled Access No Thoroughfare Plan Status: Major Thoroughfare Other Information: There are no sidewalks along Memorial Drive that service this property. Notes: (*) 2010 NCDOT count adjusted with a 2% growth rate (**) Traffic volume based an operating Level of Service D for existing geometric conditions ADT – Average Daily Traffic volume Transportation Improvement Program Status: No projects planned. Current Zoning: 4,527 -vehicle trips/day (*) Proposed Zoning: 5,074 -vehicle trips/day (*) Stimated Net Change: increase of 547 vehicle trips/day (assumes full-build out) * * - These volumes are estimated and based on an average of the possible uses permitted by the current and proposed zoning.) mpact on Existing Roads "No build" ADT of 20,200 Estimated ADT with Proposed Zoning (full build) – 22,230 Estimated ADT with Current Zoning (full build) – 22,230 Estimated ADT with Current Zoning (full build) – 22,011		•		
Other Information: There are no sidewalks along Memorial Drive that service this property. Notes: (*) 2010 NCDOT count adjusted with a 2% growth rate (**) Traffic volume based an operating Level of Service D for existing geometric conditions ADT – Average Daily Traffic volume Transportation Improvement Program Status: No projects planned. Current Zoning: 4,527 -vehicle trips/day (*) Proposed Zoning: 5,074 -vehicle trips/day (*) Stimated Net Change: increase of 547 vehicle trips/day (assumes full-build out) * * - These volumes are estimated and based on an average of the possible uses permitted by the current and proposed zoning.) mpact on Existing Roads The overall estimated trips presented above are distributed based on current traffic patterns. The estimated ADTs on Memorial Drive are as follows: 1.) Memorial Drive , North of Site (40%): "No build" ADT of 20,200 Estimated ADT with Proposed Zoning (full build) – 22,201 Estimated ADT with Current Zoning (full build) – 22,011		ccess		
Notes: (*) 2010 NCDOT count adjusted with a 2% growth rate (**) Traffic volume based an operating Level of Service D for existing geometric conditions ADT - Average Daily Traffic volume Transportation Improvement Program Status: No projects planned. Crips generated by proposed use/change Current Zoning: 4,527 -vehicle trips/day (*) Proposed Zoning: 5,074 -vehicle trips/day (*) Estimated Net Change: increase of 547 vehicle trips/day (assumes full-build out) * * - These volumes are estimated and based on an average of the possible uses permitted by the current and proposed zoning.) impact on Existing Roads The overall estimated trips presented above are distributed based on current traffic patterns. The estimated ADTs on Memorial Drive are as follows: 1.) Memorial Drive , North of Site (40%): "No build" ADT of 20,200 Estimated ADT with Proposed Zoning (full build) – 22,230 Estimated ADT with Current Zoning (full build) – 22,011	Thoroughfar	e Plan Status:	Major Thoroughfare	
(**) Traffic volume based an operating Level of Service D for existing geometric conditions ADT – Average Daily Traffic volume Transportation Improvement Program Status: No projects planned. Erips generated by proposed use/change Current Zoning: 4,527 -vehicle trips/day (*) Proposed Zoning: 5,074 -vehicle trips/day (*) Estimated Net Change: increase of 547 vehicle trips/day (assumes full-build out) * - These volumes are estimated and based on an average of the possible uses permitted by the current and proposed zoning.) mpact on Existing Roads The overall estimated trips presented above are distributed based on current traffic patterns. The estimated ADTs on Memorial Drive are as follows: 1.) Memorial Drive , North of Site (40%): "No build" ADT of 20,200 Estimated ADT with Proposed Zoning (full build) – 22,230 Estimated ADT with Current Zoning (full build) – 22,011	Other Informa	ation: There a	re no sidewalks along Memor	ial Drive that service this property.
Trips generated by proposed use/change Current Zoning: 4,527 -vehicle trips/day (*) Proposed Zoning: 5,074 -vehicle trips/day (*) Estimated Net Change: increase of 547 vehicle trips/day (assumes full-build out) (* - These volumes are estimated and based on an average of the possible uses permitted by the current and proposed zoning.) Impact on Existing Roads The overall estimated trips presented above are distributed based on current traffic patterns. The estimated ADTs on Memorial Drive are as follows: 1.) Memorial Drive , North of Site (40%): "No build" ADT of 20,200 Estimated ADT with Proposed Zoning (full build) – 22,230 Estimated ADT with Current Zoning (full build) – 22,011	Notes:	(**)	Traffic volume based an opera	ating Level of Service D for existing geometric conditions
Current Zoning: 4,527 -vehicle trips/day (*) Proposed Zoning: 5,074 -vehicle trips/day (*) Estimated Net Change: increase of 547 vehicle trips/day (assumes full-build out) * * - These volumes are estimated and based on an average of the possible uses permitted by the current and proposed zoning.) Impact on Existing Roads The overall estimated trips presented above are distributed based on current traffic patterns. The estimated ADTs on Memorial Drive are as follows: 1.) Memorial Drive , North of Site (40%): "No build" ADT of 20,200 Estimated ADT with Proposed Zoning (full build) – 22,230 Estimated ADT with Current Zoning (full build) – 22,011	Transportat	ion Improven	nent Program Status: No proje	ects planned.
Estimated Net Change: increase of 547 vehicle trips/day (assumes full-build out) * - These volumes are estimated and based on an average of the possible uses permitted by the current and proposed zoning.) Impact on Existing Roads The overall estimated trips presented above are distributed based on current traffic patterns. The estimated ADTs on Memorial Drive are as follows: 1.) Memorial Drive , North of Site (40%): Estimated ADT with Proposed Zoning (full build) – 22,230 Estimated ADT with Current Zoning (full build) – 22,011	Frips generated by	proposed use/	change	
 (* - These volumes are estimated and based on an average of the possible uses permitted by the current and proposed zoning.) (mpact on Existing Roads The overall estimated trips presented above are distributed based on current traffic patterns. The estimated ADTs on Memorial Drive are as follows: 1.) Memorial Drive, North of Site (40%): "No build" ADT of 20,200 Estimated ADT with Proposed Zoning (full build) – 22,230 Estimated ADT with Current Zoning (full build) – 22,011 	Current Zoning	: 4,527 -veh	icle trips/day (*)	Proposed Zoning: 5,074 -vehicle trips/day (*)
The overall estimated trips presented above are distributed based on current traffic patterns. The estimated ADTs on Memorial Drive are as follows: 1.) Memorial Drive , North of Site (40%): "No build" ADT of 20,200 Estimated ADT with Proposed Zoning (full build) – 22,230 Estimated ADT with Current Zoning (full build) – 22,011	Estimated Net Char (* - These volumes a	ige: increase of re estimated an	of 547 vehicle trips/day (assumed based on an average of the po	nes full-build out) ossible uses permitted by the current and proposed zoning.)
Memorial Drive are as follows: "No build" ADT of 20,200 1.) Memorial Drive , North of Site (40%): "No build" ADT of 20,200 Estimated ADT with Proposed Zoning (full build) – 22,230 Estimated ADT with Current Zoning (full build) – 22,011	Impact on Existing	Roads		
Estimated ADT with Proposed Zoning (full build) – 22,230 Estimated ADT with Current Zoning (full build) – 22,011			ented above are distributed ba	ased on current traffic patterns. The estimated ADTs on
Estimated ADT with Current Zoning (full build) – 22,011	1.) Memorial l	Drive , North	of Site (40%):	"No build" ADT of 20,200
Estimated ADT with Current Zoning (full build) – 22,011	Estim	ated ADT with	Proposed Zoning (full build) -	22,230
			Current Zoning (full build) -	22,011
COG-#962488-v1-Rezoning_Case_#13-09Slow_ManagementIncXLS	COC.#062499 v4	Rezoning Case 4	13-09 - Stow Management Inc. YIS	8

4 28

Case No: 13-09

Applicant: Stow Management, Inc.

2.) Memorial Drive, South of Site (60%):

"No build" ADT of 20,200

Estimated ADT with Proposed Zoning (full build) - 23,244 Estimated ADT with Current Zoning (full build) - 22,916 Net ADT change =

328 (1% increase)

Staff Findings/Recommendations

Based on possible uses permitted by the requested rezoning, the proposed rezoning classification could generate 5074 trips to and from the site via Memorial Drive, which is a net increase of 547 additional trips per day.

During the review process, measures to mitigate traffic impacts will be determined.



City of Greenville, North Carolina

Meeting Date: 9/17/2013 Time: 6:30 PM

<u>Title of Item:</u>	Ordinance requested by Collice Moore to extend the City of Greenville's Extraterritorial Jurisdiction (ETJ) in the North Creek Commercial Park area.
Explanation:	Abstract: The City has received a request from Collice C. Moore for an extension of the City of Greenville's Extra-Territorial Jurisdiction (ETJ) for property identified as North Creek Commercial Park, containing approximately 10.1125 acres.
	Explanation: When the City of Greenville extended its Extra-Territorial Jurisdiction (ETJ) in 1972, it established the boundary in this area as being 1000 feet east of the right-of-way of US 264. This boundary was drawn irrespective of property lines. Consequently, some properties were split by this boundary, and this property is one of those that were split.
	The property owner desires to have the remainder of their property included within the City of Greenville's ETJ for consideration of future development. It is likely that future property uses would require city sewer, requiring voluntary annexation. The inclusion of this property would allow the property owner the opportunity to pursue a City zoning classification so the property can be marketed.
	On April 11, 2013, the Greenville City Council adopted a resolution asking the Pitt County Commissioners for approval of the proposed ETJ extension.
	On May 15, 2013, the Pitt County Planning Board recommended approval in extending the City's ETJ.
	On July 8, 2013, the Pitt County Commissioners approved the request.

Fiscal Note:

No costs to the City of Greenville associated with this request.

Recommendation: Conduct a public hearing and approve the attached ordinance extending the extraterritorial jurisdiction of the City of Greenville.

Viewing Attachments Requires Adobe Acrobat. Click here to download.

Attachments / click to download

- **D** ETJ Extension Request Site Map
- City Resolution
- D Pitt County Resolution
- North_Creek_Commercial_Park_ETJ_Extension_960951

Attachment number 1 Page 1 of 2

ORDINANCE NO. AN ORDINANCE EXTENDING THE EXTRATERRITORIAL JURISDICTION OF THE CITY OF GREENVILLE, NORTH CAROLINA

WHEREAS, N.C.G.S. 160A-360 allows a municipality to exercise powers conferred by Article 19 of Chapter 160A of the North Carolina General Statutes within a defined extraterritorial jurisdiction;

WHEREAS, in accordance with the provisions of N.C.G.S. 160A-360(e), Pitt County has agreed upon an extension of the City of Greenville extraterritorial jurisdiction to include an area in which the owner of all of the property located in the area has requested that the City of Greenville exercise its extraterritorial jurisdiction;

WHEREAS, N.C.G.S. 160A-360 requires cities exercising extraterritorial jurisdiction to adopt an ordinance specifying the extraterritorial area by setting forth the boundaries of such extraterritorial area by drawing the same on a map or by written description or by a combination of a map and written description;

WHEREAS, the Greenville Planning and Zoning Commission, at its September 17, 2013, meeting, recommended the extension of the extraterritorial area as delineated on a map entitled "Boundaries of the Extraterritorial Jurisdiction of the City of Greenville, North Carolina" and recorded in Map Book 21, Page 129 and 129A -129H, dated April 26, 1972, and approved by the City Council on June 26, 1972, and as amended by ordinances subsequently adopted by the City Council of the City of Greenville; and

WHEREAS, notice of a public hearing to be held on the question of adopting an ordinance extending the extraterritorial jurisdiction of the City of Greenville was published in <u>The Daily</u> <u>Reflector</u> as by law provided and a public hearing was held;

NOW, THEREFORE, THE CITY COUNCIL OF THE CITY OF GREENVILLE DOES ORDAIN:

<u>Section 1</u>. That the following described area shall become part of the extraterritorial jurisdiction of the City of Greenville:

- To Wit: Extension of the Extraterritorial Jurisdiction of the City of Greenville in the area of North Creek Commercial Park.
- Location: North of North Creek Drive and east of Old Creek Road.

Lying and being situate in Pactolus Township, Pitt County, North Carolina and being more particularly described as follows:

Beginning at a point in the eastern right of way of NCSR 1529 (Old Creek Road) said point being located N 40-43-27 E - 1038.93' from the intersection of the eastern right of way of NCSR 1529 and the northern right of way of US Hwy 264 By-pass thence from said point of beginning with the eastern right of way of

NCSR 1529 N 32-02-30 E – 149.67' to the southern line of the POHL Partnership property as recorded in deed book 1044 page 306 of the Pitt County Registry, thence leaving the eastern right of way of NCSR 1529 with the southern line of the POHL Partnership property S 48-40-00 E – 947.70' to the western line of the Alan T. Boutilier property as recorded in deed book 2850 page 160, thence leaving with the southern line of the POHL Partnership property thence with the western line of the Alan T. Boutilier property and the western line of Northwoods Subdivision as recorded in map book 37 page 164 S 13-35-00 E – 1129.78' thence leaving the western line of Northwoods Subdivision N 33-32-30 W – 1919.72' to the point of beginning containing 10.1125 acres.

Section 2. That the extraterritorial jurisdiction of the City of Greenville shall be the targement number 1 shown on the map entitled "Boundaries of the Extraterritorial Jurisdiction of the City of Greenville, North Carolina" recorded in Map Book 21, Page 129 and 129A-129H dated April 26, 1972 and approved by the City Council of the City of Greenville at its June 26, 1972, meeting, those areas added or deleted from the extraterritorial jurisdiction by ordinances subsequently adopted by the City Council of the area described in Section 1 of this Ordinance.

<u>Section 3.</u> That the City Clerk of the City of Greenville shall cause a certified copy of this Ordinance and map and any subsequent amendments to be recorded in the Office of the Register of Deeds of Pitt County.

Section 4. This Ordinance shall become effective upon adoption.

ADOPTED this 10th day of October, 2013.

Allen M. Thomas, Mayor

ATTEST:

Carol L. Barwick, City Clerk

Document #960951

February 13, 2013

City of Greenville Planning Department c/o Mr. Andy Thomas PO Box 7207 Greenville, NC 27835-7207

RE: Collice C. Moore/North Creek Commercial Park – Proposed ETJ Extension Portion of Parcel Number 02262 and Parcel Number 46068

To whom it may concern,

Collice C. Moore et al hereby requests that the City of Greenville's ETJ be extended to include the property described as a portion of Pitt County parcel number 02262 and Parcel Number 46068, containing approximately 10.5+/- acres located on the eastern side of Old Creek Road as shown on the attached maps. Currently the subject parcel is partially within the City of Greenville's ETJ. The property is currently vacant and is used for agriculture.

The subject property which in not within the City of Greenville's ETJ is currently zoned Pitt County Zoning RR. The portion of the subject property within the ETJ of the City of Greenville is zoned RA-20 and CH. Properties adjacent to the subject property which are within the Pitt County Zoning Jurisdiction, Pitt County Parcel Numbers – 80550, 53832, 53831, 53830, 53829 and 53828 are zoned RR.

Inclusion of the remainder of Parcel Number 02262 and Parcel Number 46068 into the City of Greenville's ETJ will allow the owners of the property to be able to develop the property with the use of sanitary sewer. The developers constructed and paid for a sanitary sewer pump station on an additional adjacent parcel they owned which is owned and operated by Greenville Utilities Commission. The pump station which was constructed as a regional pump station has the potential to provide sewer service to this property as well as large area located outside of the property presently owned by myself.

Considerations for Greenville ETJ Expansion

The Following items address considerations as noted by the Pitt County Board of Commissioners Draft Policy for Expansions of Municipal ETJ:

- 1) The City of Greenville currently has subdivision and zoning regulations in place that are administered by a planning board and staff.
- 2) The subject property is adjacent to property currently within the City of Greenville's city limits and ETJ.
- 3) Water and electric service is currently available from Greenville Utilities. Sewer service is available and is presently in place for some of the proposed ETJ extension.

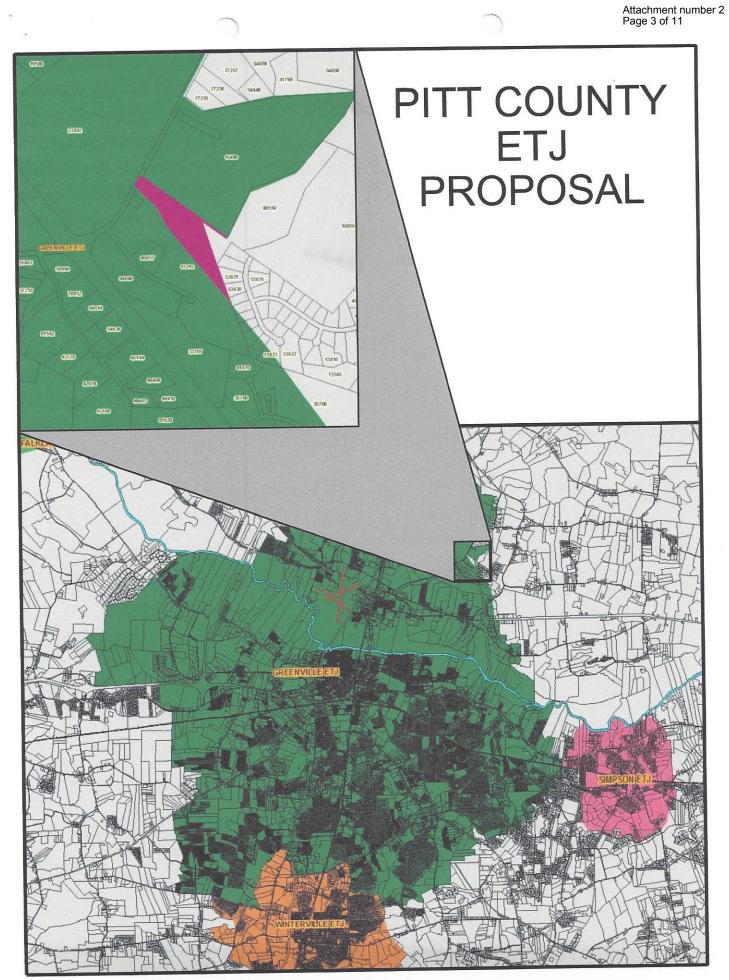
4) The subject property is not located within two miles of any other planning jurisdiction's corporate limits. The property's location being adjacent to the existing Greenville City Limits and ETJ would imply there will be no impact to neighboring municipalities.

Respectfully

Call C. Moon

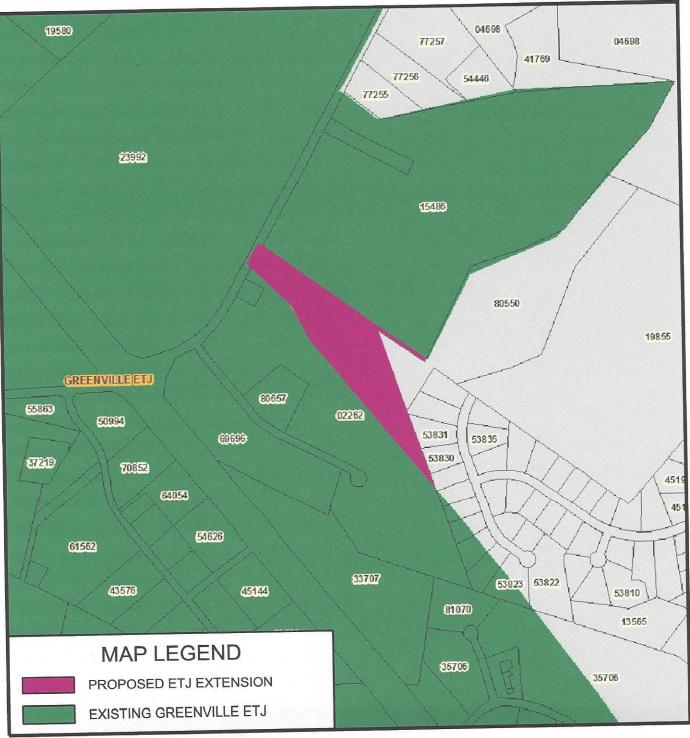
Collice Moore:

Attachments: Maps

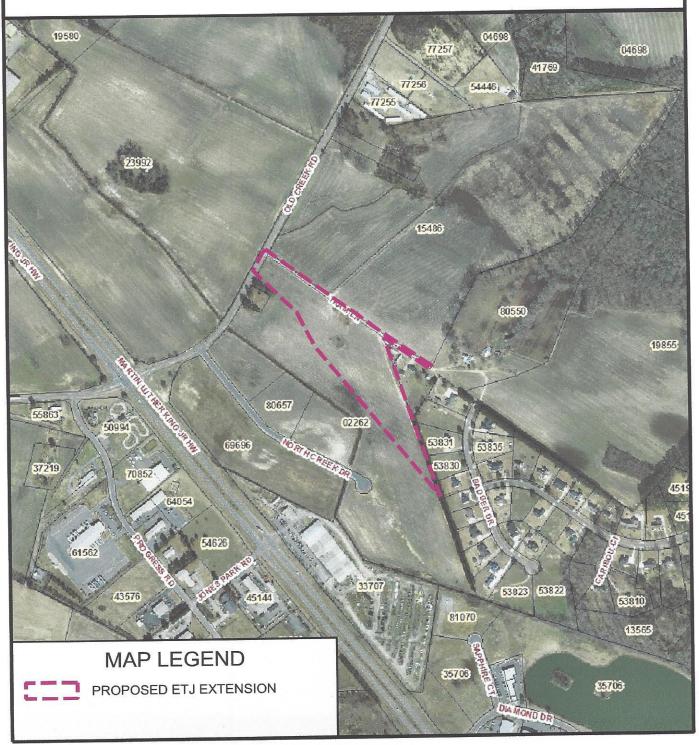


Attachment number 2 Page 4 of 11

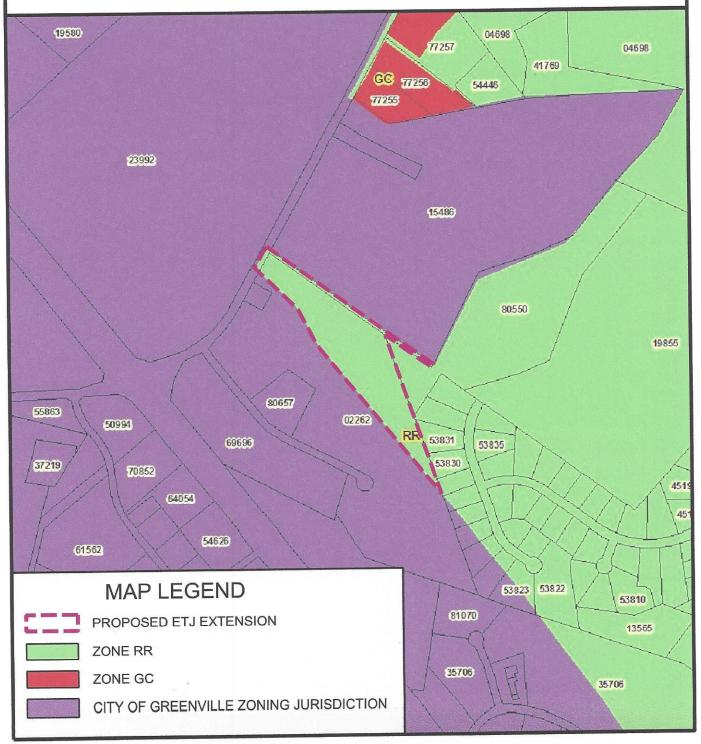
PROPOSED MUNICIPAL EXTRATERRITORIAL JURISDICTION EXTENSION

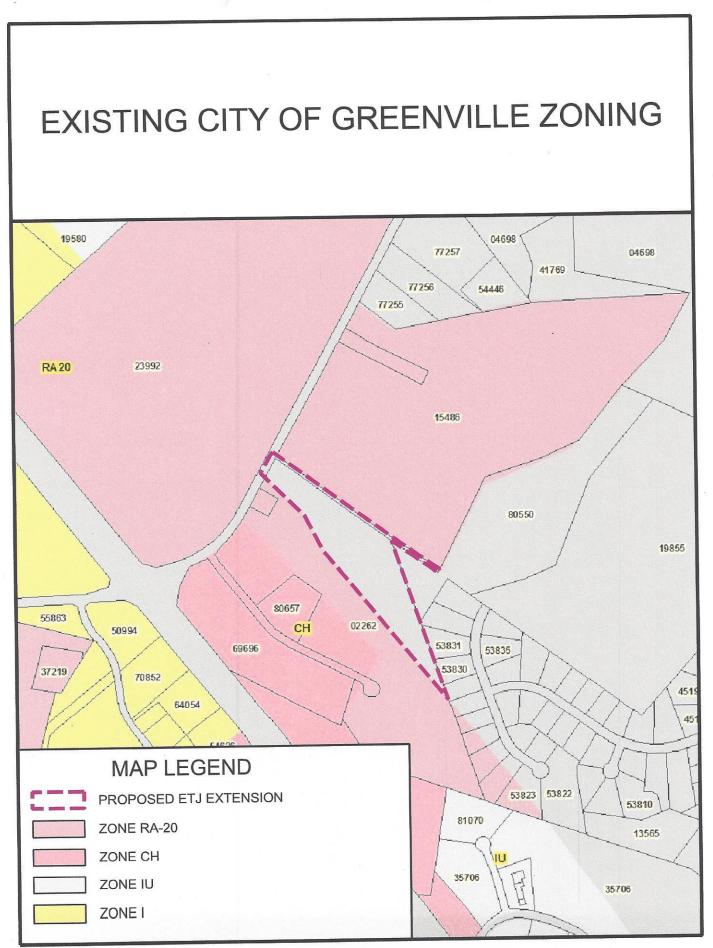


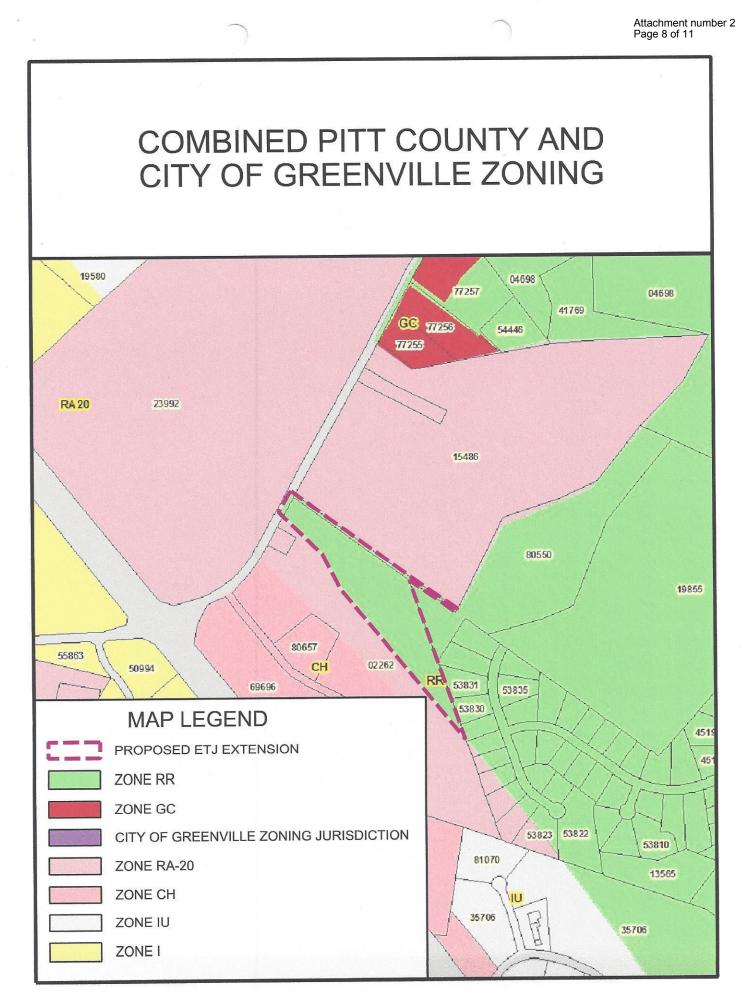
PROPOSED MUNICIPAL EXTRATERRITORIAL JURISDICTION EXTENSION AERIAL PHOTO (2010)

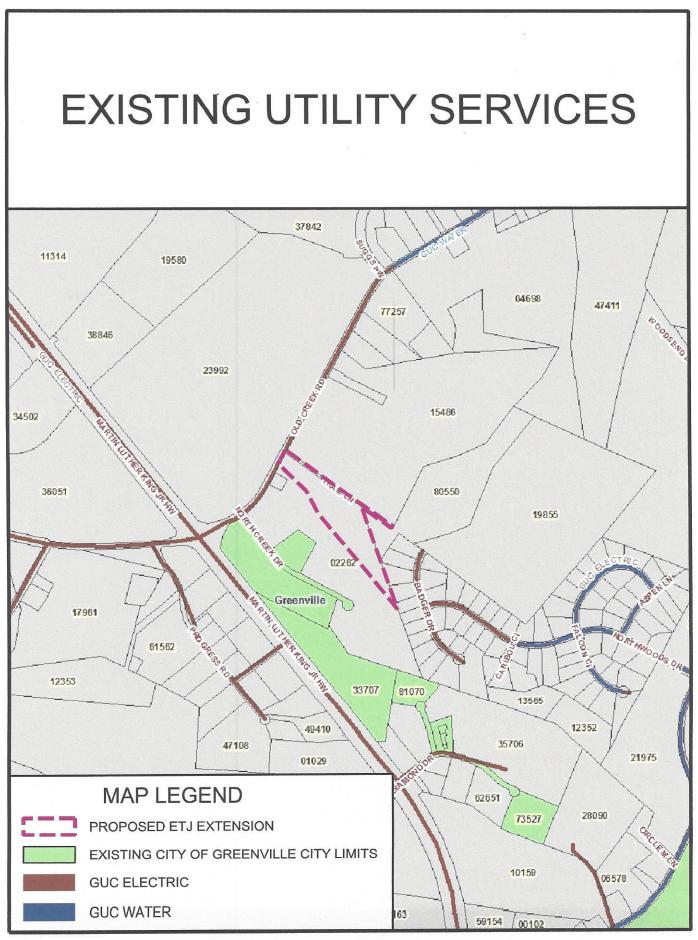


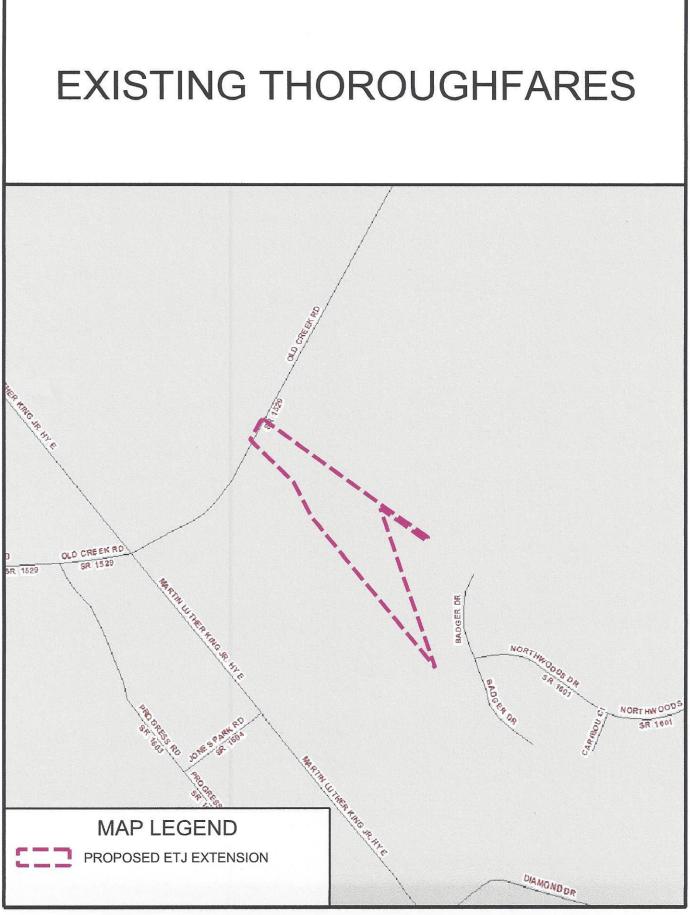


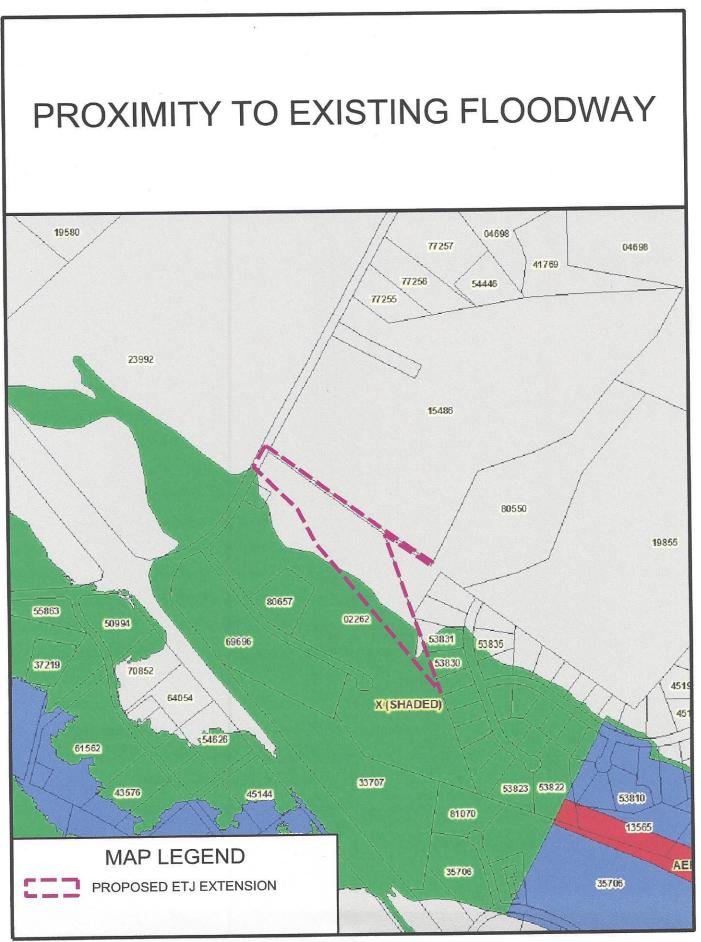












RESOLUTION NO. 020-13 A RESOLUTION OF THE CITY COUNCIL OF THE CITY OF GREENVILLE REQUESTING THE PITT COUNTY BOARD OF COMMISSIONERS TO AGREE TO AN EXTENSION OF THE CITY OF GREENVILLE'S EXTRATERRITORIAL JURISDICTION

WHEREAS, N.C.G.S. 160A-360 allows a municipality to exercise powers conferred by Article 19 of Chapter 160A of the North Carolina General Statutes within a defined extraterritorial jurisdiction;

WHEREAS, N.C.G.S. 160A-360(e) requires a city and county to agree upon an extension of a city's extraterritorial jurisdiction where a county enforces a zoning ordinance and subdivision regulations and within which the county is enforcing the State Building Code regulations;

WHEREAS, Pitt County enforces a zoning ordinance and subdivision regulations and enforces the State Building Code regulations within areas in the county which are outside the corporate limits and extraterritorial jurisdiction of cities;

WHEREAS, a property owner has requested that the City of Greenville extend its extraterritorial jurisdiction to include his property which is adjacent to the City of Greenville's extraterritorial jurisdiction; and

WHEREAS, City Council desires to approve the request of the property owner by extending its exterritorial jurisdiction and therefore seeks the agreement of the Pitt County Board of Commissioners for the extension;

NOW, THEREFORE, BE IT RESOLVED by the City Council of the City of Greenville that it does hereby request the Pitt County Board of Commissioners to agree, by a formally adopted resolution as required by N.C.G.S. 160A-360, to an extension of the City of Greenville's extraterritorial powers under Article 19 of Chapter 160A of the North Carolina General Statutes within the area identified in the report entitled "Collice C. Moore/North Creek Commercial Park – Proposed ETJ Expansion" prepared by Malpass and Associates.

This the 11th day of April, 2013.

Allen M. Thomas, Mayor

Carol L. Barwick, City Clerk

ATTEST:

PITT COUNTY BOARD OF COUNTY COMMISSIONERS RESOLUTION SUPPORTING THE CITY OF GREENVILLE'S REQUEST TO EXTEND EXTRATERRITORIAL JURISDICTION

WHEREAS, N.C.G.S. 160A-360 allows a municipality to exercise powers conferred by Article 19 of Chapter 160A of the North Carolina General Statutes within a defined extraterritorial jurisdiction;

WHEREAS, N.C.G.S. 160A-360(e) requires a city and county to agree upon an extension of a city's extraterritorial jurisdiction where a county enforces a zoning ordinance and subdivision regulations and within which the county is enforcing the State Building Code regulations;

WHEREAS, Pitt County enforces a zoning ordinance and subdivision regulations and enforces the State Building Code regulations within areas in the county which are outside the corporate limits and extraterritorial jurisdiction of municipalities;

WHEREAS, the City Council of the City of Greenville has requested, by resolution on April 11, 2013, to extend its extraterritorial jurisdiction to include tax parcel 02262 owned by Collice C. and Ann N. Moore, and tax parcel 46068 owned by POHL, LLC located adjacent to the City of Greenville's extraterritorial jurisdiction;

WHEREAS, the Pitt County Board of Commissioners, following a public hearing on June 17, 2013, reviewed the merits of the request per the County's applicable policies and unanimously approved the City's request for the extraterritorial jurisdiction extension; and

WHEREAS, this proposed extraterritorial jurisdiction extension will take effect at a later date as determined by the City of Greenville once all applicable statutory requirements are met.

NOW, THEREFORE, BE IT RESOLVED that the Pitt County Board of Commissioners affirms by resolution, as required by N.C.G.S. 160A-360, the approval of the requested extension of the City of Greenville's extraterritorial powers under Article 19 of Chapter 160A of the North Carolina General Statutes to include tax parcel 02262 owned by Collice C. and Ann N. Moore, and tax parcel 46068 owned by POHL, LLC.

This the 8th day of July, 2013.

Daré

ATTEST:

Kimberly W. Hines

Kimberly Hihes, Clerk to the Board

E



City of Greenville, North Carolina

Meeting Date: 9/17/2013 Time: 6:30 PM

Title of Item: Stormwater Detention Ordinance

Explanation:

Abstract: The attached stormwater detention ordinance would revise the stormwater management and control requirements within Chapter 9 of Title 9 of the City Code to provide additional stormwater detention for new development and redevelopment projects.

Explanation: During the "State of the Stormwater Utility Fund" workshop held on May 9, 2013, the Public Works Department summarized the results of the City's first Watershed Master Plan for the Meetinghouse Branch. The results of this Plan indicated the City will need to expend a considerable amount of resources on Flood Control capital projects to bring our drainage system back up to acceptable design standards. Due to this potential demand on resources, the Public Works Department requested the project consultant, WK Dickson, analyze impacts to the Meetinghouse Branch watershed if 10-year detention requirements had been in place for both commercial and residential developments within the watershed. Although these benefits cannot be realized in a built-out watershed such as Meetinghouse Branch, a considerable savings in Flood Control capital projects could be realized in undeveloped areas of the City as well as the ETJ via adoption of the 10-year detention requirements.

Based on this information, the Public Works Department recommended modifying the City's current development regulations for both commercial and residential development projects to provide stormwater detention up to the 10year storm event. As a result, City Council requested staff initiate a stakeholder group to assist in developing the specific details of the modified design requirements. The Public Works Department established a stormwater stakeholders group comprised of local representatives of the residential building, commercial building, engineering and landscape architecture communities as well as representatives of a homeowners association who have dealt with flooding in their neighborhood. The stormwater stakeholders group met two times with City staff over the past several weeks and came to a unanimous consensus that the proposed revisions to the City Code would provide a benefit

	to the community and the detention requirements were therefore determined to be acceptable.
	The attached ordinance would require new development and redevelopment projects that must meet the stormwater management requirements for nutrient reduction and peak flow attenuation to provide attenuation of the 5-year and 10- year, 24-hour storm. Attenuation of the 5-yr and 10-yr, 24-hour storm events from such projects would reduce impacts on downstream City storm drainage infrastructure and rduce localized flooding in some areas of the City.
<u>Fiscal Note:</u>	There is no fiscal impact on the City's budget associated with this agenda item.
Recommendation:	Planning & Zoning Commission approve the attached stormwater detention ordinance.

Viewing Attachments Requires Adobe Acrobat. Click here to download.

Attachments / click to download

D Stormwater Detention Ordinance

ORDINANCE NO. 13 -ORDINANCE AMENDING CHAPTER 9 OF TITLE 9 OF THE CITY CODE RELATING TO THE ATTENUATION REQUIREMENTS SET FORTH IN THE STORMWATER MANAGEMENT AND CONTROL ORDINANCE

The City Council of the City of Greenville, North Carolina does hereby ordain:

Section 1. That Section 9-9-5 of the Code of Ordinances, City of Greenville, is hereby amended by rewriting said section to read as follows:

SEC. 9-9-5 OBJECTIVES.

The objectives of this chapter are to:

- (A)Regulate the discharge of substances, which may contaminate or cause pollution of stormwater, stormwater conveyances or waters of the state;
- (B) Reduce impacts on the City's MS4 and receiving waters from increased runoff from new development and redevelopment;
- (C) Regulate connections to the stormwater conveyance system;
- (D) Provide for the proper handling of spills; and
- (E) Provide for the enforcement of same.

Section 2. That Section 9-9-10 of the Code of Ordinances, City of Greenville, is hereby amended by rewriting said section to read as follows:

SEC. 9-9-10 ATTENUATION REQUIREMENTS.

(A) At a minimum, new development and redevelopment as described in section 9-9-3 shall not result in a net increase in peak flow leaving the site from pre-development conditions for the one-year, five-year and ten-year, 24-hour storm events.

(B) Peak flow leaving the site from pre-development conditions for the one-year, five-year and ten-year, 24-hour storm events shall be calculated and the plan shall be prepared and approved using the standards of the City Engineer, as set forth in the city's *Manual of Standard Designs and Details* and stormwater management program.

(C) The drainage plan as required by this section shall include but not be limited to a site plan showing existing proposed buildings, storm drainage facilities, ground cover, site construction plans with grading plan, and drainage system; drainage facility design data including area map, engineering calculations, area of impervious cover and total land area.

(D)In the event that literal interpretation of this section creates an undue hardship, the applicant may appeal to the Board of Adjustment for a variance in whole or in part from this section.

(E) No part of this section shall be applied to structures existing prior to the effective date of this section nor shall existing impervious ground cover be used in the calculation of runoff.

Section 3. That Section 9-9-11 of the Code of Ordinances, City of Greenville, is hereby amended by rewriting said section to read as follows:

SEC. 9-9-11 EXCEPTIONS TO ATTENUTATION REQUIREMENT.

Attenuation control is not required for developments that meet one or more of the following requirements:

(A) The increase in peak flow between pre- and post-development conditions does not exceed 10% (note that this exemption makes it easier to conduct redevelopment activities); or

(B) The development occurs in a part of a drainage basin where stormwater attenuation can aggravate local flooding problems as determined by the city.

Section 4. All ordinances or parts of ordinances in conflict herewith are hereby repealed to the extent of such conflict.

Section 5. Any part or provision of this ordinance found by a court of competent jurisdiction to be in violation of the Constitution or laws of the United States or North Carolina is hereby deemed severable and shall not affect the validity of the remaining provisions of the ordinance.

Section 6. This ordinance shall become effective April 10, 2014.

This the 10th day of October, 2013.

Allen M. Thomas, Mayor

ATTEST:

Carol L. Barwick, City Clerk