

Agenda

Greenville City Council

April 12, 2018 6:00 PM

City Council Chambers

200 West Fifth Street

Assistive listening devices are available upon request for meetings held in the Council Chambers. If an interpreter is needed for deaf or hearing impaired citizens, please call 252-329-4422 (voice) or 252-329-4060 (TDD) no later than two business days prior to the meeting.

I. Call Meeting To Order

- II. Invocation Mayor Connelly
- III. Pledge of Allegiance
- IV. Roll Call

V. Approval of Agenda

• Public Comment Period

The Public Comment Period is a period reserved for comments by the public, Items that were or are scheduled to be the subject of public hearings conducted at the same meeting or another meeting during the same week shall not be discussed. A total of 30 minutes is allocated with each individual being allowed no more than 3 minutes. Individuals who registered with the City Clerk to speak will speak in the order registered until the allocated 30 minutes expires. If time remains after all persons who registered have spoken, individuals who did no register will have an opportunity to speak until the allocated 30 minutes expires.

VI. Special Recognitions

- National Public Safety Telecommunicators Week April 8-14, 2018
- Recognition of Greenville Police Department for response to the AMC Theater Shooting on February 23, 2018

VII. Appointments

1. Appointments to Boards and Commissions

VIII. New Business

Public Hearings

- 2. Ordinance to annex Arbor Hills South, Phase 6, involving 4.9072 acres located at the current terminus of Rockland Drive
- 3. Ordinance requested by Arlington Crossing, LLC to rezone 5.498 acres located along the northern right-of-way of West Arlington Boulevard and adjacent to the Norfolk Southern Railroad from MO (Medical-Office) to MCG (Medical-General Commercial)
- 4. Ordinance requested by Happy Trail Farms, LLC to rezone a total of 55.957 acres located between West Arlington Boulevard and Spring Forest Apartments and Condominiums and along the Norfolk Southern Railroad from MO (Medical-Office) and RA20 (Residential-Agricultural) to MCH (Medical-Heavy Commercial) for Tract 1 12.243 acres, MCG (Medical-General Commercial) for Tract 2 22.041 acres, and MR (Medical-Residential [High Density Multi-family]) for Tract 3 21.673 acres
- 5. Ordinance requested by Alice C. Glennon to rezone 0.94+/- acres located along Hooker Road between May and Ione Streets from CDF (Downtown Commercial Fringe) to CH (Heavy Commercial)

Other Items of Business

- 6. Recommendation by the Historic Preservation Commission to update the Facade Improvement Grant Guidelines
- 7. Discussion of Process to bid out City's banking services
- 8. Discussion of removing small cell towers application fee
- 9. Discussion of additional funds for workforce development initiatives at Pitt Community College

IX. City Manager's Report

- X. Comments from Mayor and City Council
- XI. Adjournment



City of Greenville, North Carolina

Meeting Date: 4/12/2018 Time: 6:00 PM

<u>Title of Item:</u> Appointments to Boards and Commissions

Explanation: Abstract: The City Council fills vacancies and makes reappointments to the City's boards and commissions. Appointments are scheduled to be made to ten of the boards and commissions.

Explanation: City Council appointments need to be made to the Board of Adjustment, Community Appearance Commission, Environmental Advisory Commission, Historic Preservation Commission, Human Relations Council, Pitt-Greenville Airport Authority, Pitt-Greenville Convention & Visitors Authority, Planning & Zoning Commission, Police Community Relations Committee, and the Youth Council.

The City's Board and Commission Policy on the Pitt-Greenville Convention & Visitors Authority states that the City Council shall make the nomination to the County on five of the members, and appointment of County members shall be made by the Pitt County Commissioners based on the nominations of City Council. The County seat for Christopher Jenkins is up for nomination.

The City Council updated the Board and Commission Policy on August 15, 2016. A provision for extended vacancies was included:

Nominations for Extended Vacancies

In the event there is a vacancy on a City board or commission which has been on the City Council agenda for appointment by City Council for more than three (3) calendar months in which a regular City Council meeting has been held, then any Council Member may make a nomination to fill the vacancy without regard to any other provision relating to who has the authority to make the nomination. If there is more than one nomination, the appointment shall be conducted in accordance with the procedure for nominations and elections in <u>Robert's Rules of Order</u>.

Under this provision, the following seats are open to nominations from the City Council:

	 Ryan Naziri - Community Appearance Commission Justin Edwards, Historic Preservation Commission Kathy Moore - Human Relations Council, Shaw University Seat Maurice Whitehurst - Human Relations Council, Pitt Community College Seat Christopher Jenkins - Pitt-Greenville Convention & Visitors Authority, County - Resident not involved in tourist or convention-related business Leonard Naipaul, Police Community Relations Committee 8 vacant seats - Youth Council, Pitt County High Schools
Fiscal Note:	No direct fiscal impact.
<u>Recommendation:</u>	Make appointments to the Board of Adjustment, Community Appearance Commission, Environmental Advisory Commission, Historic Preservation Commission, Human Relations Council, Pitt-Greenville Airport Authority, Pitt- Greenville Convention & Visitors Authority, Planning & Zoning Commission, Police Community Relations Committee, and the Youth Council.

Viewing Attachments Requires Adobe Acrobat. <u>Click here</u> to download.

Attachments / click to download

Muni Report Appointments to Boards and Commissions 998631

Appointments to Boards and Commissions

April 2018

Board of Adjustment Council Liaison: Council Member Brian Meyerhoeffer, Jr. Current Reappointment Expiration

Name	District #	Term	Status	Date
Thomas Taft, Jr.	1	Second term	Resigned	June 2018
(Council Member Wil	lliam Litchfie	eld, Jr.)		

Community Appearance Commission

Council Liaison: Council Member Rick Smiley

Name	District #	Current Term	Reappointment Status	Expiration Date
Angelica Diaz	2	Filling unexpired term	Resigned	April 2020
Ryan Naziri	4	Filling unexpired term	Resigned	July 2018

Environmental Advisory Commission

Council Liaison: Council Member Brian Meyerhoeffer

Name	District #	Current Term	Reappointment Status	Expiration Date
Diego Llerena (Building contractor)	2 /land develop	Filling unexpired term per/someone familiar with con	Eligible struction technique	April 2018 es)
Durk Tyson (Professional Engine	4 er)	Filling unexpired term	Eligible	April 2018

Historic Preservation Commission

Council Liaison: Council Member William Litchfield, Jr.

Name	District #	Current Term	Reappointment Status	Expiration Date
Justin Edwards	4	Filling unexpired term	Eligible	Jan 2018

Human Relations Council

Council Liaison: Mayor Pro-Tem Rose Glover

Name	District #	Current Term	Reappointment Status	Expiration Date
Jessica Stokes	5	First term	Resigned	Sept. 2019
Kathy Moore	3	First term	Did not seek	October 2016
(Shaw University)			additional term	
Maurice Whitehurst	2	Second term	Did not meet	Oct. 2015
(Pitt Community Coll	lege)		attendance	
			Requirement	

Pitt-Greenville Convention & Visitors Authority

Council Liaison: Council Member Brian Meyerhoeffer, Jr.

Name	District #	Current Term	Reappointment Status	Expiration Date
Christopher Jenkins	County		Resigned	July 2017
(Resident not involved	d in tourist or co	onvention related business)		

Planning & Zoning Commission

Council Liaison: Council Member Will Bell

Name	District #	Current Term	Reappointment Status	Expiration Date
William Bell	3	First term	Resigned	May 2020
(Council Member Wil	l Bell)			

Police Community Relations Committee

Council Liaison: Council Member Rick Smiley

Name	District #	Current Term	Reappointment Status	Expiration Date
Leonard Naipaul	2	First term	Resigned	Oct. 2019
(Mayor Pro-Tem Ro	se Glover)			

Recreation & Parks Commission

Council Liaison: Council Member Kandie Smith

Name	District #	Current Term	Reappointment Status	Expiration Date
Elizabeth B. Seda	3	First term	Resigned	May 31, 2019
(Council Member Wil	lliam Litchfie	eld, Jr.)		

Youth Council

Council Liaison: Mayor Pro-Tem Rose Glover

Name	Current	Reappointment	Expiration
	Term	Status	Date
6 spots open; <mark>6 spots open to the City</mark>	Council		

*Seats that are open to nomination from the City Council are highlighted.

Applicants for Board of Adjustment

Byron Aynes 1903 Brook Road Greenville, NC 27858

District #: 4

Billy Parker 305 Woodspring Lane Greenville, NC 27834

District #: 1

Deryck Steven Wilson 1744 Beaumont Drive Greenville, NC 27858

District #: 4

Stephanie Winfield 1103 Red Banks Road Greenville, NC

District #: 4

Application Date: 9/17/2016

Home Phone: (252) 414-1710 Business Phone: Email: byron.rha@gmail.com

Application Date: 5/20/2017

Home Phone:(252) 714-4111Business Phone:(252) 756-2388Email:parkersbarbecue@gmail.com

Application Date: 11/27/2017

 Home Phone:
 (252) 714-5950

 Business Phone:
 (252) 321-5200

 Email:
 deryck.wilson@me.com

Application Date: 7/14/2017

Home Phone: Business Phone: Email: ladona12@gmail.com

Applicants for Community Appearance Commission

Christopher Powell 108 B Chandler Drive Greenville, NC 27834

Application Date: 6/24/2016

Home Phone: Business Phone: (252) 714-0286

District #: 1

Applicants for Environmental Advisory Commission

Orrin Allen Beasley 3601 Live Oak Lane Greenville, NC 27858

District #: 5

Sherryl Gregory 1303 E. 10th Street Apt N Greenville, NC 27858

District #:

Daniel Hemme 3921 Nantucket Road #B Greenville, NC 27834

District #: 1

Eric Hogue 2911 Tripp Lane Greenville, NC 27834

District #: 1

Application Date: 12/8/2015

 Home Phone:
 (252) 216-6099

 Business Phone:
 (252) 216-6099

 Email:
 oab0119@gmail.com

Application Date: 2/3/2014

Home Phone: (252) 559-9049 Business Phone: Email:

Application Date: 2/12/2017

 Home Phone:
 (919) 698-0792

 Business Phone:
 (252) 327-6729

 Email: hemmedp@gmail.com

Application Date:

Home Phone: Business Phone: (252) 375-1445 Email: ericdhogue@gmail.com

Applicants for Historic Preservation Commission

Shelva Jones Davis 127 Antler Road Greenville, NC 27834

District #: 5

Eric Hogue 2911 Tripp Lane Greenville, NC 27834

District #: 1

Andrew T. Morehead, Jr. 409 S. Harding Street Greenville, NC 27858

District #: 3

Charles Ogletree 2072 G Quail Ridge Road Greenville, NC 27858

District #: 4

Len Tozer 202 Bristol Court Greenville, NC 27834

District #: 5

Application Date: 1/31/2017

Home Phone: (252) 321-0494 Business Phone: Email: shelva.davis@gmail.com

Application Date:

Home Phone: Business Phone: (252) 375-1445 Email: ericdhogue@gmail.com

Application Date: 1/3/2018

 Home Phone:
 (252) 414-9303
 (252) 328-9702

 Business Phone:
 (252) 328-9702
 (252) 328-9702

 Email:
 moreheada@ecu.edu
 (252) 328-9702

Application Date: 8/24/2017

Home Phone:(252) 689-4771Business Phone:(252) 796-7379Email:cwounc1962@gmail.com

Application Date: 1/13/2018

 Home Phone:
 (252) 756-5845

 Business Phone:
 (252) 355-7966

 Email:
 jtjgvle@gmail.com

Applicants for Human Relations Council

Eric Hogue

2911 Tripp Lane Greenville, NC 27834

District #: 1

Martin Montelongo 607 Spring Forest Rd. Apt. G Greenville, NC 27834

District #: 1

Travis Williams 3408 Evans Street Apt. E Greenville, NC 27834

District #: 5

Stephanie Winfield 1103 Red Banks Road Greenville, NC

District #: 4

Application Date:

Home Phone: Business Phone: (252) 375-1445 Email: ericdhogue@gmail.com

Application Date: 3/23/2018

 Home Phone:
 (252) 717-7299

 Business Phone:
 (252) 756-6007

 Email:
 montelongo0630@gmail.com

Application Date:

Home Phone: (252) 412-4584 Business Phone: Email: taft1986@yahoo.com

Application Date: 7/14/2017

Home Phone: Business Phone: Email: ladona12@gmail.com

Applicants for Pitt-Greenville Convention & Visitors Authority (County)

Applicant Interest Listing

Convention & Visitors Authority

ebbie Avery	Day Phone:	(252) 531-4590	Gender:	F
3010 Sapphire Lane	Evening Phone:	(252) 756-9832	Race:	White
Winterville NC 28590	Fax:		District:	4
	E-mail:	davery60@hotmail.com	Priority:	
Applied for this board on:	2/9/2017	Application received/updated:	02/09/201	17
	Applicant's Attributes:	County Planning Jurisdiction		
		District 4		
		VolAg Southwest		
Experience (Educ./Vol./Pr	•	Appointed Positions, etc.)	Detecto	
Experience (Educ./Vol./Pr	of. Assoc./Military/Other Organization		Date(s)	
Experience (Educ./Vol./Pr	•	Appointed Positions, etc.)	Date(s)	
	Organization	Appointed Positions, etc.) Description	Date(s)	
Education	Organization East Carolina	Appointed Positions, etc.) Description	Date(s) 1978-19	

Experience	ECU School of Medicine	Standardızed Patient	2007-present
Experience	Pitt County Schools	Middle School Science Teacher	30 years
Experience	Winterville Chamber of Commer	Executive Director	
Volunteer/Prof. Associations	Winterville Kiwanis Club		
Volunteer/Prof. Associations	Winterville Watermelon Festival		

Gloria Brewington-Person 1005 Cortland Road Greenville NC 27834	Day Phone: Evening Phone: Fax: E-mail:	(252) 495-2674	Gender: F Race: African District: 1 Priority:
Applied for this board on:	8/29/2017 Applicant's Attributes:	Application received/updated: Greenville City Limits	08/29/2017

South of the River

VolAg Southeast

	Organization	Description	Date(s)
	Greenville Youth Explosion	Committee Member	
	Pitt County Democratic Party	Member	
	Pitt County Schools	Retired	
	N.C. Dept. of Corrections		
	East Carolina University	B.A Teacher Certification, Special E	1.
	JH Rose	Diploma	
henele Coleman-Sellers	Day Phone:	(252) 258-0644	Gender: F
3467 Old River Road	Evening Phone:		Race: African
Greenville NC 27834	Fax:	(919) 237-1957	District: 2
	E-mail:	chenele1128@gmail.com	Priority:
Applied for this board on:	5/19/2016	Application received/updated:	07/06/2017
	Applicant's Attributes:	County Planning Jurisdiction	
		VolAg Northwest	
		North of the River	
		District 2	

	Organization	Description	Date(s)
Education	ECPI University	AAS	
Education	Eastern High School		
Experience	Community Non-profits & Farme	Medical Asst, Customer Service, & Pu	
Experience	Department of Veteran Affairs	MSA	
Volunteer/Prof. Associations	Alliance Medical Ministry		

Convention & Visitors Authority

Monday, January 22, 2018

Page 2 of 12

Volunteer/Prof. Associations	Veteran Affairs		
<u>Boards Assigned To</u> Home and Community Care Blo Person over	ck Grant Committee 60 years of age	1	0/3/2016 to 10/3/2019
Robert Corbett 3879 Bell Road P.O. Box 61 Fountain NC 27829	Day Phone: Evening Phone: Fax: E-mail:	(252) 749-4421 rcorbett27829@gmail.com	Gender: M Race: White District: 4 Priority:
Applied for this board on:	1/29/2016 Applicant's Attributes:	Application received/update Fountain ETJ South of the River	ed: 01/29/2016
Experience (Educ./Vol./Pro			
Education	Organization Farmville High School	Description	Date(s)
Experience	Tobacco Processing		40+ yrs

Experience	Tobacco Processing	40+ yis
Experience	Standard Commerical Tobacco	22+ yrs
Experience	Imperial Tobacco	18+ yrs
Experience	NC National Guard	
Volunteer/Prof. Associations	Fountain Wellness Ctr Board	
Volunteer/Prof. Associations	Rural Fire Board	
Volunteer/Prof. Associations	Meals on Wheels	
Volunteer/Prof. Associations	Past Fireman	
Boards Assigned To		
Fire District Commission		2/15/2016 to 12/31/2015
Fountain FD)	

Convention & Visitors Authority Monday, January 22, 2018

Page 3 of 12

Brad Guth	Day Phone:	(704) 240-1095	Gender:	М
113 Loran Circle	Evening Phone:	(252) 689-4323	Race:	White
Greenville NC 27858	Fax:		District:	6
	E-mail:	bradjguth@bellsouth.net	Priority:	
Applied for this board on:	4/22/2016	Application received/updated:	04/22/201	6
	Applicant's Attributes:	Greenville ETJ		
		VolAg Southeast		
		South of the River		
Experience (Educ./Vol./Pro	f. Assoc./Military/Other	Appointed Positions, etc.)		

	Organization	Description	Date(s)
Education	University of Tenn Knoxville TN	MS	
Education	Furman U. Greenville SC	BA	
Education	Travelers Rest High School, SC		
Experience	Gaffney Main Street Program, G	Executive Director	
Experience	Pride of Kinston, Kinston NC	Executive Director	
Experience	City of Lincolnton, NC	Business & Community Development	
Experience	Craven County Schools	Teacher	
Volunteer/Prof. Associations	Lincoln County Apple Festival		
Volunteer/Prof. Associations	Habitat For Humanity		
Volunteer/Prof. Associations	Rotary		
Volunteer/Prof. Associations	Gaston-Lincoln Comm Action/H		
Volunteer/Prof. Associations	Lincolnton-Lincoln Co. Chamber		
Volunteer/Prof. Associations	Lincolnton-Lincoln Co. Historic		
Volunteer/Prof. Associations	United Way of Lincoln County		
Boards Assigned To			

Convention & Visitors Authority Monday, January 22, 2018

Page 4 of 12

Pitt County Planning Board		9	/12/2016 to	9/30/2019
District 6				
Ralph Hall Jr	Day Phone:		Gender:	М
111 Hardee Street	Evening Phone:	(252) 756-0262	Race:	White
Greenville NC 27858	Fax:		District:	б
	E-mail:	bajhall@aol.com	Priority:	0
Applied for this board on:	2/26/2003	Application received/update	ed: 02/26/200)3
	Applicant's Attributes:	District 6		
		Greenville ETJ		
		VolAg Southeast		

	Organization	Description	Date(s)
Education	University of South Carolina	Civil Engineering	1955-1957
Education	Edenton High		
Experience	Phillippines Construction	Project Manager	1962-1966
Experience	Foreign Service Staff Officer	Civil Engineer	1966-1969
Experience	Odell Associates	Hospital Construction Engineer	1969-1973
Experience	PCMH	Vice-President of Facilities	1973-2001
Volunteer/Prof. Associations	N.C. Bio-Medical Association		
Volunteer/Prof. Associations	N.C. Association of Health Care		
Volunteer/Prof. Associations	American Society of Health Care		
Volunteer/Prof. Associations	American Cancer Society		
	State Board of Directors		

Convention & Visitors Authority Monday, January 22, 2018

Page 5 of 12

Industrial Revenue & Pollution C	ontrol Authority	3	8/15/2004 to	3/15/2007
Emis Lee	Day Phone:	(252) 341-5696	Gender:	М
834 Aspen Lane	Evening Phone:	(252) 689-2381	Race:	African
Greenville NC 27834	Fax:	(252) 321-4626	District:	2
	E-mail:	elee@email.pittcc.edu	Priority:	
Applied for this board on:	2/10/2015	Application received/updat	ed: 02/06/20	15
	Applicant's Attributes:	District 2		
		County Planning Jurisdiction		
		North of the River		
		VolAg Northeast		
Experience (Educ./Vol./Pro	f. Assoc./Military/Other	Appointed Positions, etc.)		
	Organization	Description	Date(s)	
Education	Elizabeth City State Universit	ty B.A.		
Education	Roanoke High			

Education	Roanoke High				
Experience	PCC Putreach w/ Ernis Lee	Radio Broadcaster			
Experience	Pitt Community College	Director of College Outreach			
Experience	United States Army	2nd Lieutenant			
Volunteer/Prof. Associations	Mentor				
Volunteer/Prof. Associations	West Greenville Community Dev	Board Member			
Volunteer/Prof. Associations	Eastern Carolina Counseling Cen	Former Board Member			
Boards Assigned To					
Development Commission			6/6/2016	to	12/31/2018
P.C. Nursing Home/Adult Care	Community Advisory		3/7/2016	to	3/17/2019

Convention & Visitors Authority Monday, January 22, 2018

Page 6 of 12

Ashley Moore	Day Phone:	(252) 321-6700	Gender: M
4695 Old Tar Road	Evening Phone:	(252) 341-8223	Race: White
Winterville NC 28590	Fax:		District: 5
	E-mail:	atmoore75@gmail.com	Priority:
Applied for this board on:	3/23/2017	Application received/updated:	03/23/2017
	Applicant's Attributes:	Winterville City Limits	
		South of the River	
		VolAg Southeast	
		District 5	
Experience (Educ./Vol./Pro	of. Assoc./Military/Other	Appointed Positions, etc.)	
	Organization	Description	Date(s)
Education	East Carolina University		
Education	DH Conley	High School	
Experience	Stormwater Advisory Board		
Volunteer/Prof. Associations	Winterville Historical Society		
Boards Assigned To			
Pitt County Board of Adjustment	:	1/2	8/2018 to 1/1/2021
Alternate			
Alternate			
Donald Rhodes	Day Phone:	(252) 753-4609	Gender: M
4785 US 258	Evening Phone:	(252) 916-5566	Race: White
Farmville NC 27828	Fax:		District: 4
	E-mail:	drhodes@centurylink.net	Priority:
Applied for this board on:	1/29/2016	Application received/updated:	01/29/2016
	Applicant's Attributes:		
Experience (Educ./Vol./Pro	of. Assoc./Military/Other	Appointed Positions, etc.)	
	Organization	Description	Date(s)

Monday, January 22, 2018

Page 7 of 12

	Organization	Description	Date(s)
Experience (Educ./Vol./Pro	f. Assoc./Military/Other	Appointed Positions, etc.)	
		VolAg Southeast	
		South of the River	
	Applicant's Attributes:	Winterville City Limits	
Applied for this board on:	1/17/2018	Application received/u	pdated: 01/17/2018
	E-mail:	eric.vibbert@marriott.com	Priority:
interville NC 28590	e	(252) 329-0352	District: 6
760 Barefoot Lane	Evening Phone:		Race: White
c Vibbert	Day Phone:	(252) 329-2900	Gender: M
Alternate			
Pitt County Board of Adjustment			1/8/2018 to 1/1/2021
Fountain FD			2.15.2010 10 12/51/2015
Fire District Commission			2/15/2016 to 12/31/2015
At large			
Animal Services Advisory Board			2/6/2017 to 2/6/2020
Boards Assigned To			
Volunteer/Prof. Associations	SECU Board		
Volunteer/Prof. Associations	Fountain Fire Rural Board		
Experience	Edgecombe County Public Sc	hoo	
Experience	Pitt County Schools		
Experience	Self employeed - Mosquito At	th Co-owner & operator	
Education	West Edgecombe High Schoo		
	East Carolina University	BS, MAED	

Convention & Visitors Authority Monday, January 22, 2018

Page 8 of 12

		Courtyard Marriott	General Manager	
		USMC	Military	
		Mince High School	Diploma	
Mi	chael Weimar	Day Phone:	(252) 378-5461	Gender: M
2	362 Vicky Lane	Evening Phone:	(252) 689-2206	Race: White
G	reenville NC 27858	Fax:		District: 3
		E-mail:	mpweimar@gmail.com	Priority:
	Applied for this board on:	8/10/2017	Application received/updated:	08/10/2017
		Applicant's Attributes:	VolAg Southeast	
			South of the River	
			County Planning Jurisdiction	
			county r mining surfaction	
	Experience (Educ./Vol./Pro	of. Assoc./Military/Other	Appointed Positions, etc.)	
		Organization	Description	Date(s)
		Organization	Description	Date(3)
	Education		ckp B.S. Business Admin. /Marketing	Date(3)
	Education Education			Date(3)
		State University of NY at Bro		Date(s)
	Education	State University of NY at Broo Spencerport High	ckp B.S. Business Admin. /Marketing	Date(s)
	Education Experience	State University of NY at Broo Spencerport High Sherwin-Williams Company	ckp B.S. Business Admin. /Marketing	Date(s)
	Education Experience Volunteer/Prof. Associations	State University of NY at Bro Spencerport High Sherwin-Williams Company Pitt County Republican Party	ckp B.S. Business Admin. /Marketing	Date(s)
Gu	Education Experience Volunteer/Prof. Associations	State University of NY at Bro Spencerport High Sherwin-Williams Company Pitt County Republican Party	ckp B.S. Business Admin. /Marketing	Gender: M
	Education Experience Volunteer/Prof. Associations Volunteer/Prof. Associations	State University of NY at Bro Spencerport High Sherwin-Williams Company Pitt County Republican Party Covenant Church	Ckp B.S. Business Admin. /Marketing Sales Rep	
3	Education Experience Volunteer/Prof. Associations Volunteer/Prof. Associations	State University of NY at Bro Spencerport High Sherwin-Williams Company Pitt County Republican Party Covenant Church Day Phone:	(252) 749-3425	Gender: M
3 P	Education Experience Volunteer/Prof. Associations Volunteer/Prof. Associations ilford Whitfield 478 Hwy 258	State University of NY at Bro Spencerport High Sherwin-Williams Company Pitt County Republican Party Covenant Church Day Phone: Evening Phone:	(252) 749-3425	Gender: M Race: African
3 P	Education Experience Volunteer/Prof. Associations Volunteer/Prof. Associations ilford Whitfield 478 Hwy 258 .O. Box 496	State University of NY at Bro Spencerport High Sherwin-Williams Company Pitt County Republican Party Covenant Church Day Phone: Evening Phone: Fax:	(252) 749-3425	Gender: M Race: African District: 4
3 P	Education Experience Volunteer/Prof. Associations Volunteer/Prof. Associations ilford Whitfield 478 Hwy 258 .O. Box 496	State University of NY at Bro Spencerport High Sherwin-Williams Company Pitt County Republican Party Covenant Church Day Phone: Evening Phone: Fax: E-mail:	(252) 749-3425	Gender: M Race: African District: 4 Priority:
3 P	Education Experience Volunteer/Prof. Associations Volunteer/Prof. Associations ilford Whitfield 478 Hwy 258 .O. Box 496 ountain NC 27829	State University of NY at Bro Spencerport High Sherwin-Williams Company Pitt County Republican Party Covenant Church Day Phone: Evening Phone: Fax: E-mail:	 Ckp B.S. Business Admin. /Marketing Sales Rep (252) 749-3425 (252) 749-6201 	Gender: M Race: African District: 4 Priority:
3 P	Education Experience Volunteer/Prof. Associations Volunteer/Prof. Associations ilford Whitfield 478 Hwy 258 .O. Box 496 ountain NC 27829	State University of NY at Bro Spencerport High Sherwin-Williams Company Pitt County Republican Party Covenant Church Day Phone: Evening Phone: Fax: E-mail: 1/29/2016	 Ckp B.S. Business Admin. /Marketing Sales Rep (252) 749-3425 (252) 749-6201 Application received/updated: 	Gender: M Race: African District: 4 Priority:

Convention & Visitors Authority Monday, January 22, 2018

Page 9 of 12

VolAg Southwest

	Organization	Description	Date(s)
Education	2 years of College	Commercial Artist	
Education	High School - yes		
Experience	Retired CIA		20+ years
Volunteer/Prof. Associations	Town of Fountain		
Boards Assigned To			
Fire District Commission		2	/15/2016 to 12/31/2015
Fountain FD			
ndrea Williams	Day Phone:	(252) 258-5005	Gender: F
00 Flagstone Ct.	Evening Phone:		Race: African
it O5	Fax:		District: 1
eenville NC 27834	E-mail:	aundreawilliams@yahoo.co	Priority:
Applied for this board on:	12/12/2016	Application received/update	ed: 12/12/2016
	Applicant's Attributes:	Greenville City Limits	
		VolAg Southwest	
		South of the River	
		District 1	
	f. Assoc./Military/Other .	Appointed Positions, etc.)	
Experience (Educ./Vol./Pro			
Experience (Educ./Vol./Pro	Organization	Description	Date(s)
	-	Description B.S. Business Admin, M.S. Huma	
Experience (Educ./Vol./Pro Education	Organization		

Boards Assigned To

Convention & Visitors Authority Monday, January 22, 2018

Page 10 of 12

	Animal Services Advisory Board		10/16/2017 to 2/7/2018		018
	At large				
Eri	c Williams	Day Phone:	(252) 258-5002	Gender: M	
	27 Rachel Lane	Evening Phone:		Race: Africa	n
G	rimesland NC 27858	Fax:		District: 3	
		E-mail:	logetw423@gmail.com	Priority:	
	Applied for this board on:	12/11/2014	Application received/updated:	02/01/2016	
		Applicant's Attributes:	County Planning Jurisdiction		
			South of the River		
			VolAg Southeast		
	Experience (Educ./Vol./Pro	of. Assoc./Military/Other	Appointed Positions, etc.)		
		Organization	Description	Date(s)	
	Education	East Carolina University			
	Education	J.H. Rose High			
	Experience	East Carolina University	Helpdesk Tech. Spec.		
	Experience	NC National Guard Army			
	Boards Assigned To P.C. Nursing Home/Adult Care (Community Advisory	3/7	7/2016 to 3/17/	2019
π	Yoon	Day Phone:	(252) 367-9836	Gender: M	
	1 OOH 02 Bishop Dr.	Evening Phone:	(804) 447-4655	Race: Asian	
W	vinterville NC 28590	Fax:		District:	
		E-mail:	neilyoon1@gmail.com	Priority:	
	Applied for this board on:	12/13/2016	Application received/updated:	12/13/2016	
		Applicant's Attributes:	Greenville ETJ		
			South of the River		
	ention & Visitors Authority				Dege 11 - Ci
tone	lay, January 22, 2018				Page 11 of 1

VolAg Southeast

Experience (Educ./Vol./Prof. Assoc./Military/Other Appointed Positions, etc.)			
	Organization	Description	Date(s)
	Republic of Korean Army		
Education	Korea University	Bachelors degree	
Education	Kyung-Moon High School	Seoul, Korea	
Experience	Finix-One Corperation	President	Dec.13-present
Experience	Adam's Auto Wash	Vice-President	Aug.08-Aug. 2013
Experience	Deok-u Co., LTD	Overseas Marketing Manager	Jan.05-July 08
Experience	Carrefour S.A. France	Marketing Manager	July 99- Dec. 03
Volunteer/Prof. Associations	Seoul Olympic Volunteer		1988
Volunteer/Prof. Associations	Korean Association of Greenville	President	

Convention & Visitors Authority Monday, January 22, 2018

Page 12 of 12

Applicants for Planning and Zoning Commission

Jim Hooker 3605 Bayley Lane Greenville, NC 27858

District #: 5

Billy Parker 305 Woodspring Lane Greenville, NC 27834

District #: 1

Tyler James Russell 3856 Forsyth Park Ct. Winterville, NC 28590

District #: 2

Deryck Steven Wilson 1744 Beaumont Drive Greenville, NC 27858

District #: 4

Application Date: 4/7/2016

Home Phone:(703) 994-5001Business Phone:Email: jameshooker@cox.net

Application Date: 5/20/2017

Home Phone:(252) 714-4111Business Phone:(252) 756-2388Email:parkersbarbecue@gmail.com

Application Date:

 Home Phone:
 (910) 840-0337

 Business Phone:
 (252) 215-4000

 Email:
 tjr@wardandsmith.com

Application Date: 11/27/2017

Home Phone:	(252) 71-
Business Phone:	(252) 32
Email:	deryck.w

(252) 714-5950 (252) 321-5200 deryck.wilson@me.com

Applicants for Police Community Relations Committee

Whitley Taylor Pollard 609 Elm Street Greenville, NC 27858 **Application Date:** 7/14/2016

Home Phone: (252) 717-6764 Business Phone: Email: pollardwhitely@gmail.com

District #: 3

Applicants for Recreation and Parks Commission

Byron Aynes 1903 Brook Road Greenville, NC 27858

District #: 4

Daniel Hemme 3921 Nantucket Road #B Greenville, NC 27834

District #: 1

Anna L. Logemann 1105 Turtle Creek Road Unit G Greenville, NC 27858

District #: 4

Christopher Powell 108 B Chandler Drive Greenville, NC 27834

District #: 1

Application Date: 9/17/2016

Home Phone: (252) 414-1710 Business Phone: Email: byron.rha@gmail.com

Application Date: 2/12/2017

 Home Phone:
 (919) 698-0792

 Business Phone:
 (252) 327-6729

 Email: hemmedp@gmail.com

Application Date: 4/26/2017

Home Phone: (336) 624-6514 Business Phone: Email: annlogemann85@gmail.com

Application Date: 6/24/2016

Home Phone: (252) 714-0286 Business Phone: Email: christopherpowell@yahoo.com

Applicants for Youth Council

None.



City of Greenville, North Carolina

Meeting Date: 4/12/2018 Time: 6:00 PM

<u>**Title of Item:</u>** Ordinance to annex Arbor Hills South, Phase 6, involving 4.9072 acres located at the current terminus of Rockland Drive</u>

Explanation: Abstract: The City received a voluntary annexation petition to annex Arbor Hills South, Phase 6, involving 4.9072 acres located at the current terminus of Rockland Drive. The subject area is currently undeveloped and is anticipated to yield 23 single-family residences.

ANNEXATION PROFILE

A. SCHEDULE

- 1. Advertising date: <u>April 2, 2018</u>
- 2. City Council public hearing date: <u>April 12, 2018</u>
- 3. Effective date: June 30, 2018

B. CHARACTERISTICS

- 1. Relation to Primary City Limits: <u>Contiguous</u>
- 2. Relation to Recognized Industrial Area: <u>Outside</u>
- 3. Acreage: <u>4.9072</u>
- 4. Voting District: <u>4</u>
- 5. Township: Grimesland
- 6. Zoning: <u>RA20 (Residential-Agricultural)</u>
- 8. Land Use: Existing: <u>Vacant</u>

Anticipated: 23 single-family lots

9. Population:

	Formula	Number of People
Total Current		0
Estimated at full development	23 x 2.18*	50
Current Minority		0
Estimated Minority at full development	50 x 43.4%	22
Current White		0
Estimated White at full development	50-22	28

- 10. Rural Fire Tax District: <u>Eastern Pines</u>
- 11. Greenville Fire District: <u>Station #6 (Distance of 4.5 miles)</u>
- 12. Present Tax Value: <u>\$122,680</u> Estimated Future Tax Value: <u>\$4,446,680</u>

Fiscal Note: The total estimated tax value at full development is \$4,446,680.

<u>Recommendation</u>: Approve the attached ordinance to annex Arbor Hills South, Phase 6

Viewing Attachments Requires Adobe Acrobat. <u>Click here</u> to download.

Attachments / click to download

- Survey
- Crdinance Arbor HIIIs South Ph 6 1076947

Attachment number 1 Page 1 of 2

ORDINANCE NO. 18-AN ORDINANCE TO EXTEND THE CORPORATE LIMITS OF THE CITY OF GREENVILLE, NORTH CAROLINA

WHEREAS, the City Council of the City of Greenville has been petitioned under G.S. 160A-31, as amended, to annex the area described herein; and

WHEREAS, the City Council has directed the City Clerk to investigate the sufficiency of said petition; and

WHEREAS, the City Clerk has certified the sufficiency of said petition and a public hearing on the question of this annexation was held at City Hall at 6:00 p.m. on the 12th day of April, 2018, after due notice by publication in <u>The Daily Reflector</u> on the 2nd day of April, 2018; and

WHEREAS, the City Council does hereby find as a fact that said petition meets the requirements of G.S. 160A-31, as amended.

NOW, THEREFORE, THE CITY COUNCIL OF THE CITY OF GREENVILLE, NORTH CAROLINA, DOES ORDAIN:

<u>Section 1</u>. That by virtue of the authority vested in the City Council of the City of Greenville, North Carolina, under G. S. 160A-31, as amended, the following described contiguous territory is annexed:

- TO WIT: Being all of that certain property as shown on the annexation map entitled "Arbor Hills South, Phase 6" involving 4.9072 acres as prepared by Stroud Engineering, P.A.
- LOCATION: Lying and being situated in Grimesland Township, Pitt County, North Carolina, located at the current terminus of Rockland Drive.

GENERAL DESCRIPTION:

Lying and being in Grimesland Township, Pitt County, North Carolina, lying south of Plateau Drive and at the east end of Rockland Drive and beginning at a point on the northern right-of-way of Rockland Drive, the southeast corner of Lot 105, Arbor Hills South, Phase 4 as recorded in Map Book 79, Page 131 of the Pitt County Registry, the True Point of Beginning.

Thence from the True Point of Beginning, leaving the northern right-of-way of Rockland Drive and following the eastern line of Lot 105, N 03-29-39 W – 125.00' to the northeast corner of Lot 105, thence leaving Lot 105 and following the southern boundary of Arbor Hills Subdivision Section II (Map Book 35, Page 5) and Arbor Hills Subdivision Section I (Map Book 29, Page 28) N 86-30-21 E – 456.74' to a point on the western right-of-way of NCSR 1727 Eastern Pines Road, thence along the western right-of-way of Eastern Pines Road S 44-20-18 E – 101.70', thence S 44-03-02 E – 127.52', thence S 42-04-18'' E – 30.11', thence leaving the western right-of-way of Eastern Pines Road and following the northern line of Arbor Hills South, Phase 5 as recorded in Map Book 81, Page 137 the following calls: S 47-55-37 W – 40.00', thence S 42-04-18 E – 160.01', thence S 47-55-42 W – 126.28', thence with a curve to the left having a radius of 189.99' and being subtended by a chord of N 38-45-01 W – 22.01', thence N 42-04-18 W – 17.50', thence S 47-55-42 W – 164.99', thence N 42-04-18 W – 265.26', thence S 86-30-13 W – 284.71' to a point in the eastern line of Lot 130, Arbor Hills South,

Phase 4 (Map Book 79, Page 131), thence along the eastern boundary of Arbor Hills South Phase 4 N 03-29-39 W – 165.00' to a point on the northern right-of-way of Rockland Drive, thence along the northern right-ofway of Rockland Drive N 86-30-21 E – 8.00' to the southeast corner of Lot 105, Arbor Hills South Phase 4, the True point of Beginning, containing 4.9072 Acres and being Parcel Number 09104 and Parcel Number 79800 as filed with the Pitt County Tax Assessor's Office.

<u>Section 2.</u> Territory annexed to the City of Greenville by this ordinance shall, pursuant to the terms of G.S. 160A-23, be annexed into Greenville municipal election district four. The City Clerk, City Engineer, representatives of the Board of Elections, and any other person having responsibility or charge of official maps or documents shall amend those maps or documents to reflect the annexation of this territory into municipal election district four.

Section 3. The territory annexed and its citizens and property shall be subject to all debts, laws, ordinances, and regulations in force in the City of Greenville and shall be entitled to a share privileges and benefits as other territory now within the City of Greenville. Said territory shall be subject to municipal taxes according to G.S. 160A-58.10.

<u>Section 4</u>. The Mayor of the City of Greenville, North Carolina, shall cause a copy of the map of the territory annexed by this ordinance and a certified copy of this ordinance to be recorded in the office of the Register of Deeds of Pitt County and in the Office of the Secretary of State in Raleigh, North Carolina. Such a map shall also be delivered to the Pitt County Board of Elections as required by G.S. 163-288.1.

Section 5. This annexation shall take effect from and after the 30^{th} day of June, 2018.

ADOPTED this 12th day of April, 2018.

P.J. Connelly, Mayor

ATTEST:

Carol L. Barwick, City Clerk

NORTH CAROLINA PITT COUNTY

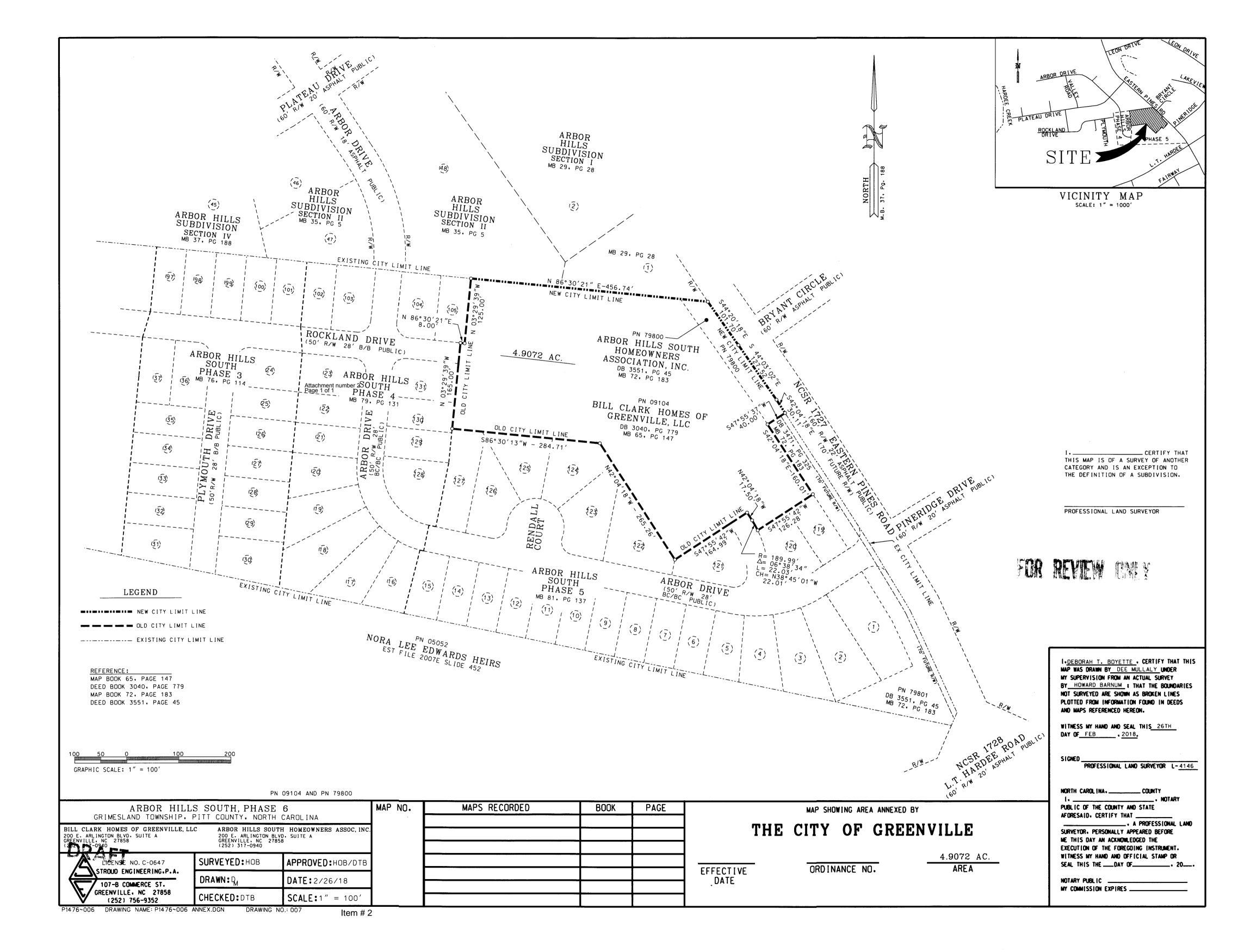
I, Polly Jones, a Notary Public for said County and State, certify that Carol L. Barwick personally came before me this day and acknowledged that she is the City Clerk of the City of Greenville, a municipality, and that by authority duly given and as the act of the municipality, the foregoing instrument was signed in its name by its Mayor, sealed with the corporate seal, and attested by herself as its City Clerk.

WITNESS my hand and official seal this <u>th</u> day of <u>,</u> 2018.

Notary Public

My Commission Expires: _____

1076947





City of Greenville, North Carolina

Meeting Date: 4/12/2018 Time: 6:00 PM

Title of Item:

Ordinance requested by Arlington Crossing, LLC to rezone 5.498 acres located along the northern right-of-way of West Arlington Boulevard and adjacent to the Norfolk Southern Railroad from MO (Medical-Office) to MCG (Medical-General Commercial)

Explanation: Abstract: The City has received a request from Arlington Crossing, LLC to rezone 5.498 acres located along the northern right-of-way of West Arlington Boulevard and adjacent to the Norfolk Southern Railroad from MO (Medical-Office) to MCG (Medical-General Commercial).

** This item was continued from the March 8, 2018 City Council meeting.

Required Notices:

Planning and Zoning meeting notice (property owner and adjoining property owner letter) mailed on February 6, 2018.
On-site sign(s) posted on February 6, 2018.
City Council public hearing notice (property owner and adjoining property owner letter) mailed on March 27, 2018.
Public hearing legal advertisement published on April 2 and April 9, 2018.

Comprehensive Plan:

The Future Land Use and Character Map recommends office/institutional for the area bounded by Dickinson Avenue, West Arlington Boulevard, the Norfolk Southern Railroad, and W. H. Smith Boulevard, while recommending Residential, Low-Medium Density for the Westwood Subdivision.

Office/Institutional

These areas serve as a transition between more intense commercial areas and surrounding neighborhoods. The form of future development should take a more walkable pattern with shorter blocks, buildings near streets, shared parking, and

connections to surrounding development.

Intent:

- Provide connectivity to nearby uses (paths, streets)
- Locate new buildings near street on at least one side and accommodate parking to the side or rear of buildings; cluster buildings to consolidate and share surface parking
- Improve/provide public realm features such as signs, sidewalks, landscaping
- Reduce access-points into development for pedestrian and vehicular safety

Primary uses: Office Institutional/Civic

Thoroughfare/Traffic Report Summary (PWD - Engineering Division):

The rezoning request would allow some of the uses, under the current zoning, that require a special use permit to be permitted by-right. Staff does not anticipate new construction; therefore, a traffic report was not generated.

History/Background:

In 1972, the property was incorporated into the City's extra-territorial jurisdiction (ETJ) as part of a large-scale ETJ extension and was zoned RA20. In 1999, the property was rezoned to MO.

Present Land Use:

Arlington Crossing Center

Water/Sewer:

Water and sanitary sewer are available.

Historic Sites:

There are no known effects on historic sites.

Environmental Conditions/Constraints:

There are no known environmental conditions/constraints.

Surrounding Land Uses and Zoning:

North: OR - Arlington Medical Park Offices South: OR - Vacant East: OR - Physicians East Office West: OR and RA20 - Farmland

Density Estimates:

Staff would not anticipate new construction, but the requested rezoning would allow some of the uses, under the current zoning, that require a special use permit to be allowed by-right.

Additional Staff Comments:

In 2003, the MO (Medical-Office) district table of uses was amended to include a variety of limited commercial activities. The amendment, initiated by private developers with the support of the medical community, was proposed in response to the need for additional service/retail uses in the medical area.

One of the most significant changes was to allow only fast food restaurants in multi-unit structures (not less than 3 units) which was designed to allow "over the counter sales" while discouraging traditional high volume fast food restaurants commonly associated with highway corridors.

Under the current zoning, the only retail type uses allowed by-right are: pharmacy, florist and book and card shop, news stand, which all could be considered medically-related uses that complement the medical area. The proposed zoning would allow fast food and conventional restaurants and miscellaneous retail by-right.

Fiscal Note: No cost to the City.

Recommendation:

In staff's opinion, the request is <u>not in compliance</u> with <u>Horizons 2026</u>: <u>Greenville's Community Plan</u> and the Future Land Use and Character Map.

<u>"Not in compliance</u> with the comprehensive plan" should be construed as meaning the requested zoning (i) is specifically noncompliant with plan objectives and recommendations including the range of allowable uses in the proposed zone, etc... and/or is of a scale, dimension, configuration or location that is not objectively in keeping with plan intent and (ii) does not promote or preserve the desired urban form. The requested zoning is considered undesirable and not in the public interest, and <u>staff recommends</u> denial of the requested rezoning.

The Planning and Zoning Commission voted 4:1 to deny the request at its February 20, 2018 meeting.

If the City Council determines to approve the zoning map amendment, a motion to adopt the attached zoning map amendment ordinance will accomplish this. The ordinance includes the statutorily required statement describing whether the action taken is consistent with the comprehensive plan and explaining why Council considers the action taken to be reasonable and in the public interest. This action will amend the Future Land Use and Character Map for the subject property. If City Council determines to deny the zoning map amendment, in order to comply with this statutory requirement, it is recommended that the motion be as follows:

Motion to deny the request to rezone and to make a finding and determination that the rezoning request is inconsistent with the adopted comprehensive plan including, but not limited to, Policy 1.1.1 guide development with the Future Land Use and Character Map and Policy 1.1.6 guide development using the Tiered Growth Approach, and further that the denial of the rezoning request is reasonable and in the public interest due to the rezoning request does not promote, in addition to the furtherance of other goals and objectives, the safety and general welfare of the community because the requested zoning is not consistent with the recommended Future Land Use and Character designation.

Note: In addition to the other criteria, the Planning and Zoning Commission and City Council shall consider the entire range of permitted and special uses for the existing and proposed zoning districts as listed under Title 9, Chapter 4, Article D of the Greenville City Code.

Viewing Attachments Requires Adobe Acrobat. Click here to download.

Attachments / click to download

- Attachments
- Discrete Content of Co
- Minutes Arlington Crossing, LLC 1074120

ORDINANCE NO. 18-AN ORDINANCE OF THE CITY COUNCIL OF THE CITY OF GREENVILLE REZONING TERRITORY LOCATED WITHIN THE PLANNING AND ZONING JURISDICTION OF THE CITY OF GREENVILLE, NORTH CAROLINA AND AMENDING HORIZONS 2026: GREENVILLE'S COMMUNITY PLAN

WHEREAS, the City Council of the City of Greenville, North Carolina, in accordance with Article 19, Chapter 160A, of the General Statutes of North Carolina, caused a public notice to be given and published once a week for two successive weeks in <u>The Daily Reflector</u> setting forth that the City Council would, on the 12th day of April, 2018, at 6:00 p.m., in the Council Chambers of City Hall in the City of Greenville, NC, conduct a public hearing on the adoption of an ordinance rezoning and amending the Future Land Use Character and Map designation for the following described territory;

WHEREAS, the City Council has been informed of and has considered all of the permitted and special uses of the districts under consideration;

WHEREAS, in accordance with the provisions of North Carolina General Statute 160A-383, the City Council does hereby find and determine that the adoption of the ordinance zoning the following described property is reasonable and in the public interest due by encouraging the most appropriate use of land and is consistent with existing land use and future development patterns;

WHEREAS, as a further explanation as to why the action taken is reasonable and in the public interest in compliance with the provisions of North Carolina General Statute 160A-383, the City Council of the City of Greenville does hereby find and determine that the adoption of this ordinance will, in addition to the furtherance of other goals and objectives, promote the safety and general welfare of the community because the requested zoning encourages the most appropriate use of land that allows for the development needs of the community and is located in a Primary Service Area;

WHEREAS, the <u>Horizons 2026</u>: <u>Greenville's Community Plan</u> was adopted on September 8, 2016, by the City Council by the adoption of Ordinance No. 15-055 and includes text and a Future Land Use and Character Map;

WHEREAS, the <u>Horizons 2026</u>: <u>Greenville's Community Plan</u> serves as the City of Greenville's comprehensive plan for zoning purposes and will from time to time be amended by the City Council;

WHEREAS, in accordance with the provisions of North Carolina General Statute 160A-383, this ordinance is deemed an amendment to the comprehensive plan;

THE CITY COUNCIL OF THE CITY OF GREENVILLE, NORTH CAROLINA, DOES HEREBY ORDAIN:

<u>Section 1.</u> That the following described territory is rezoned from MO (Medical-Office) to MCG (Medical-General Commercial).

TO WIT: Arlington Crossing, LLC

LOCATION: Located along the northern right-of-way of West Arlington Boulevard and adjacent to the Norfolk Southern Railroad

DESCRIPTION: Beginning at a point where the eastern right-of-way of Arlington Boulevard intersects the southern right-of-way of Norfolk and Southern Railroad. From the above described beginning, so located, running thence as follows:

With the southern right-of-way of Norfolk and Southern Railroad, N 83°08'38" E 404.68', thence leaving the southern right-of-way of Norfolk and Southern Railroad, S 43°25'45" E 616.37' to a point on the northern right-of-way of Physicians East Drive, thence with the northern right-of-way of Physicians East Drive, S 46°34'13" W 325.00' to a point on the eastern right-of-way of Arlington Boulevard, thence with the eastern right-of-way of Arlington Boulevard, N 43°25'45" W 857.50' to the point of beginning containing 5.498 acres.

<u>Section 2.</u> The Future Land Use and Character Map is hereby amended by re-designating the "Office/Institutional" category to the "Commercial" category for the area described in Section 1.

<u>Section 3.</u> That the Director of Community Development is directed to amend the zoning map of the City of Greenville in accordance with this ordinance.

<u>Section 4.</u> That the Director of Community Development is directed to amend the Future Land Use and Character Map of the City of Greenville in accordance with this ordinance.

<u>Section 5</u>. That all ordinances and clauses of ordinances in conflict with this ordinance are hereby repealed.

<u>Section 6.</u> That this ordinance shall become effective upon its adoption.

ADOPTED this 12th day of April, 2018.

P. J. Connelly, Mayor

ATTEST:

Carol L. Barwick, City Clerk

1073269

Excerpt from the ADOPTED Planning & Zoning Commission Minutes (02/20/2018)

ORDINANCE REQUESTED BY ARLINGTON CROSSING, LLC TO REZONE 5.498 ACRES LOCATED ALONG THE NORTHERN RIGHT-OF-WAY OF WEST ARLINGTON BOULEVARD AND ADJACENT TO THE NORFOLK SOUTHERN RAILROAD FROM MO (MEDICAL-OFFICE) TO MCG (MEDICAL-GENERAL COMMERCIAL) - DENIED

Mr. Weitnauer delineated the property. It is centrally located in the city and is an existing development known as Arlington Crossing. The parcel is located on West Arlington Boulevard adjacent to Physicians East in the Medical District. A survey of the 5.498 acre parcel was shown. The uses of the existing property are commercial. There are vacant parcels across Arlington Boulevard from the subject parcel. There is also vacant property on the north side of the Physicians East complex on W.H. Smith Boulevard. A map was shown where the Horizons 2026 plan identifies one Neighborhood Activity Center and two Community Activity Centers in relation to the subject site. An increase in traffic is not anticipated with this request because of the existing development and many of the tenant uses are the same allowed uses in the current medical office zoning and proposed medical general commercial zoning. The property was zoned Medical Office in 1993. At that time, the Zoning Ordinance's table of uses was amended to allow more retail and commercial uses. A significant change in the amendment added the allowance of fast food restaurants without drive-through windows in multiple unit buildings with at least 3 tenants. The amendment also added the allowance of limited retail such as florists and pharmacies. The requested zoning would allow fast food restaurants with drive-throughs, conventional restaurants and an expanded list of retail, by right, rather than with a special use permit. The Future Land Use and Character Plan Map recommends office/institutional for the area bounded by West Arlington Boulevard, W.H. Smith Boulevard, the railroad tracks and Dickinson Avenue while recommending low-medium density for the Westwood Subdivision. One reason for the office/institutional designation was to prevent the single family neighborhood from being surrounded on three sides with commercial uses. The existing Medical Office zoning is in compliance with the Future Land Use Map. Approval of this request could lead to rezoning requests of the remaining vacant properties in the area. In staff's opinion, the request is not in compliance with Horizons 2026: Greenville's Community Plan and the Future Land Use and Character Map.

Chairman King opened the public hearing.

Mr. Mike Baldwin, Baldwin Design Consultants, representative for the applicant, spoke in favor of the request. He provided a handout for Commissioners. He listed the current business at this property and stated they are all commercial uses. When the Comprehensive Plan was updated in 2016 it should have changed this area to medical commercial but it didn't. The goal of this rezoning is to reduce the number of special use permits for uses not permitted by-right. He stated that if this is rezoned it would lead to similar rezonings. He submitted today a request to rezone the area across the street from this request to medical commercial and medical residential. The Land Use Map has mixed use at West Arlington Boulevard and Stantonsburg Road and there should be mixed used here as well.

Ms. Reid asked Mr. Baldwin if he made a request to change the designation when the Comprehensive Plan was under review or attend any of the meetings.

Mr. Baldwin stated no.

Mr. Wilson asked why a special use permit would be needed.

Mr. Baldwin stated it is needed anytime a tenant changes.

Ms. Leech stated that if it was zoned commercial and all the units had fast food, the traffic would be very different than it is now. She stated that the request may not be in the best interest.

No one spoke in opposition.

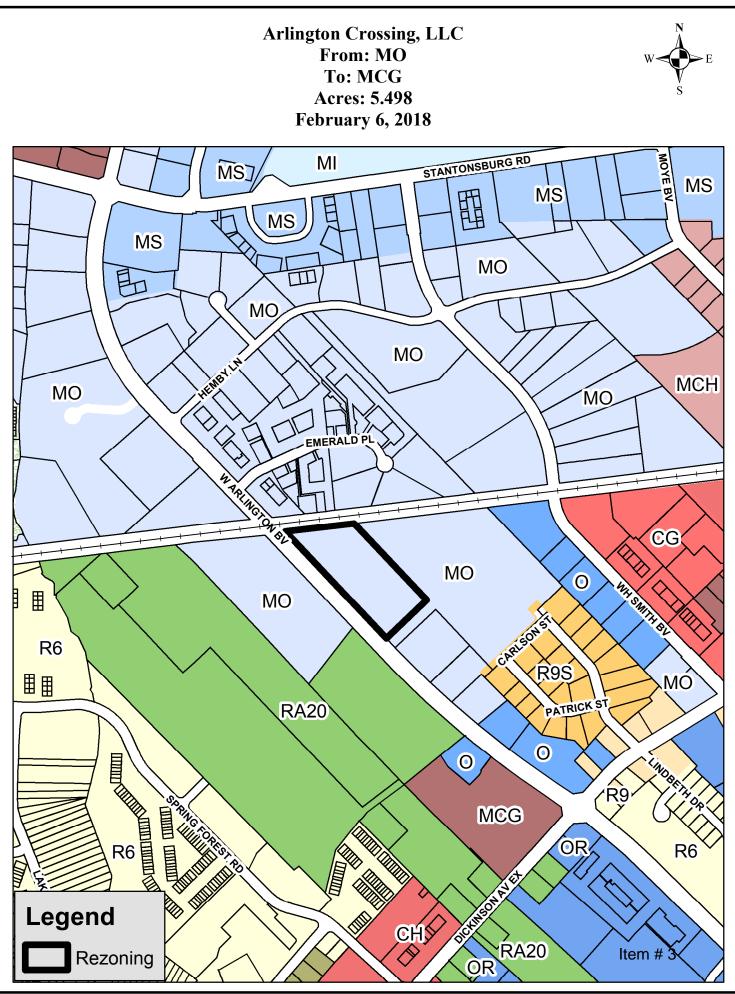
Chairman King closed the public hearing and opened for board discussion.

Mr. Robinson made a motion to recommend approval of the proposed amendment to advise that, although the proposed amendment is not consistent with the Comprehensive Plan, in this instance it is an appropriate zoning classification, and to adopt the staff report which addresses plan consistency. No second was made. Motion failed for lack of a second.

Mr. Weitnauer stated that an approved special use permit follows the land or space. Therefore if a restaurant moves out and a new restaurant moves into the same space, another special use permit is not needed.

Mr. Maxwell made a motion, seconded by Ms. Leech, to recommend denial of the proposed amendment to advise that it is inconsistent with the Comprehensive Plan and to adopt the staff report which addresses plan consistency and other matters. In favor: Maxwell, Leech, Reid, Wilson. Oppose: Robinson. Motion carried for denial.

Attachment number 3 Page 1 of 9



Attachment number 3 Page 2 of 9

Arlington Crossing, LLC From: MO To: MCG Acres: 5.498 February 6, 2018 STANTONSBURG RD DP APt Legend Rezoning kem



SHERIF PHILIPS and wife, ATEIAT PHILIPS 753 PINEPOINT ROAD GREENVILLE, NC 27834

ALFRED E. GARRIS, WAYNE DIXON, ETAL 3160 EAST FIRETOWER ROAD GREENVILLE, NC 27858

CHANCE PROPERTIES, LLC 1862 OLD FORT ROAD GREENVILLE, NC 27834

SOUTHERN SURGICAL PROPERTIES, LLC 2455 EMERALD PLACE GREENVILLE, NC 27834

ARLINGTON MEDICAL PARK LOT 4 PROPERTY OWNERS ASSOCIATION, INC. 2455 EMERALD PLACE GREENVILLE, NC 27834

G N B INVESTMENTS, LLC 2465 EMERALD PLACE GREENVILLE, NC 27834 WINTER VILLAGE MEDICAL PROPERTIES, LLC 1850 WEST ARLINGTON BOULEVARD GREENVILLE, NC 27834 WJ&R BH&H PROPERTIES, LLC PO BOX 11050

GOLDSBORO NC, 27532 ROBERT W. EVANS and, DONALD E. EVANS 2690 DICKINSON AVENUE EXT.

GREENVILLE, NC 27834 EMW PROPERTIES 1560 PORTERTOWN ROAD GREENVILLE, NC 27858

TFW COMMERCIAL PROPERTIES, LLC PO BOX 573 GREENVILLE, NC 27835

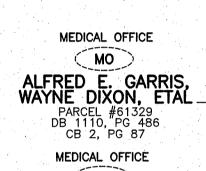
MEDICAL OFFICE MO ARLINGTON MEDICAL PARK LOT 4 PROPERTY OWNERS ASSOCIATION, INC.

PG 59

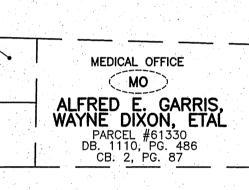


(MO) CHANCE PROPERTIES, LLC PARCEL #82641 DB 3220, PG 33 MB 77, PG 107

MEDICAL OFFICE



(MO) SHERIF PHILIPS and wife, ATEIAT PHILIPS PARCEL #60009 DB 982, PG 570 CB 2, PG 87



Attachment number 3 Page 3 of 9

R/W

COMMON AREA

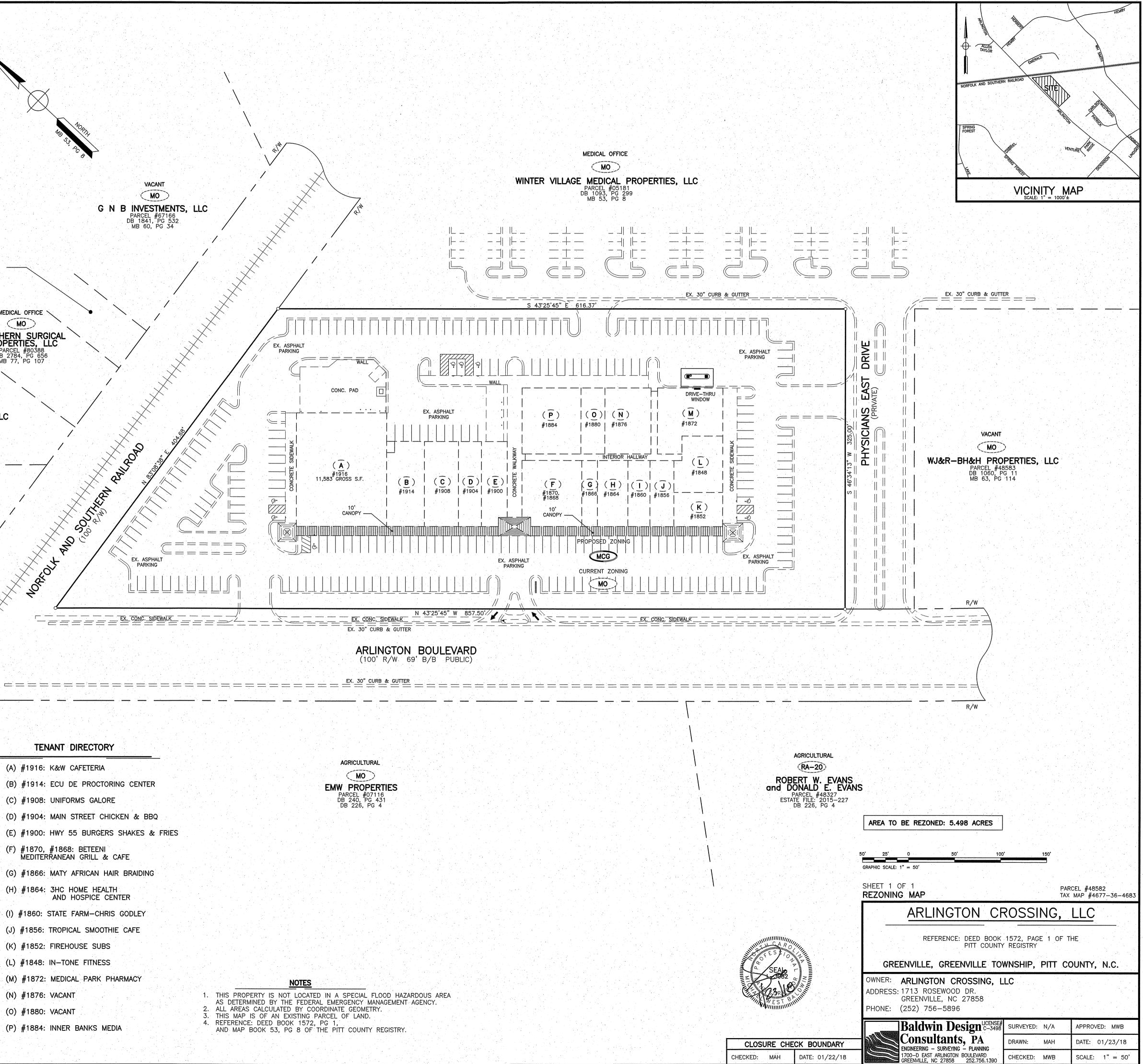
R/W (MO) TFW COMMERCIAL PROPERTIES, LLC PARCEL #07219 DB 2506, PG 801 DB 822, PG 813

LEGEND NPS = NO POINT SETEIP = EXISTING IRON PIPE R/W = RIGHT - OF - WAY= EXISTING ZONING \bigcirc = PROPOSED ZONING

TENANT DIRECTORY (A) #1916: K&W CAFETERIA (B) #1914: ECU DE PROCTORING CENTER (C) #1908: UNIFORMS GALORE (F) #1870, #1868: BETEENI MEDITERRANEAN GRILL & CAFE (G) #1866: MATY AFRICAN HAIR BRAIDING (H) #1864: 3HC HOME HEALTH (I) #1860: STATE FARM-CHRIS GODLEY (J) #1856: TROPICAL SMOOTHIE CAFE (K) #1852: FIREHOUSE SUBS (L) #1848: IN-TONE FITNESS (M) #1872: MEDICAL PARK PHARMACY (N) #1876: VACANT (0) #1880: VACANT (P) #1884: INNER BANKS MEDIA

MORENT

Item # 3



	EXISTING ZONING			
MO (MEDICAL-OFFICE) - PERMITTED USES				
(1) General				
a.	Accessory use or building			
	Internal service facilities			
C.	On-premise signs per Article N			
	Retail sales; incidental			
(2) Residential				
١.	Group care facility			
n.	Retirement center or home			
0.	Nursing, convalescent or maternity home; major care facility			
(3) Home Occupations - None				
(4) Governmental				
b.	City of Greenville municipal government building or use (see also section 9-4-			
	103)			
с.	County or state government building or use not otherwise listed; excluding			
	outside storage and major or minor repair			
d.	Federal government building or use			
(5) Agricultural/Mining				
a.				
	Farming; agricultural, horticulture, forestry (see also section 9-4-103)			
(6) Recreational/Entertainment				
f.	Public park or recreational facility			
g.	Private noncommercial recreation; indoor only, not otherwise listed			
(7) Office/Financial/Medical				
a.	Office; professional and business, not otherwise listed			
d.	Bank, savings and loans or other savings or investment institutions			
e.	Medical, dental, ophthalmology or similar clinic, not otherwise listed			
(8) Services				
n.	Auditorium			
r.	Art gallery			
	Art studio including art and supply sales			
	TV and/or radio broadcast facilities, including receiving and transmission			
	equipment and towers or cellular telephone and wireless communication			
	towers not exceeding 80 feet in height			
ee.	Hospital			
ii.	Wellness center, indoor and outdoor facilities			
(9) Repair - None				
(10) Retail Trade				
d.	Pharmacy			
S.	Book or card store, news stand			
	Florist			
(11) Wholesale/Rental/Vehicle-N	Aobile Home Trade - None			
(12) Construction				

C.	Construction office; temporary, including modular office (see also section 9-4-
	103)
(13) Transportation - None	
(14) Manufacturing/Warehousing	
(15) Other Activities (not otherw	
	MO (MEDICAL-OFFICE) - SPECIAL USES
(1) General - None	
(2) Residential	
i.	Residential quarters for resident manager, supervisor or caretaker; excluding mobile home
(3) Home Occupations - None	
(4) Governmental	
a.	Public utility building or use
(5) Agricultural/Mining - None	
(6) Recreational/Entertainment	
m(1).	Dining and entertainment establishment (see also section 9-4-103)
S.	Athletic club; indoor only
(7) Office/Financial/Medical - No	ne
(8) Services	
a.	Child day care facilities
b.	Adult day care facilities
e.	Barber or beauty salon
f.	Manicure, pedicure or facial salon
j.	College and other institutions of higher learning
l.	Convention center; private
S.	Hotel, motel bed and breakfast inn; limited stay lodging (see also residential
	quarters for resident manager, supervisor or caretaker and section 9-4-103)
s(1).	Hotel, motel bed and breakfast inn; extended stay lodging (see also
5(2).	residential quarters for resident manager, supervisor or caretaker and section
	9-4-103)
ff(1).	Mental health, emotional or physical rehabilitation day program facility
hh.	Exercise and weight loss studio; indoor only
	Health services not otherwise listed
	Dry cleaners; household users; drop-off/pick-up station only
(9) Repair- None	
(10) Retail Trade	
С.	
	Wine shop; including on-premise consumption (see also section 9-4-103)
f.	Office and school supply, equipment sales
	Restaurant; conventional
	Restaurant; fast food (limited to multi-unit structures which contain not less
	than three separate uses)
j.	Restaurant and/or dining and entertainment establishment; regulated
	outdoor activities

k	Medical supply sales and rental of medically-related products including
к.	uniforms and related accessories
+	Hobby or craft shop
(11) Wholesale/Rental/Vehicle-N	
(12) Construction - None	
· ,	
(13) Transportation - None	
(14) Manufacturing/Warehousin	
(15) Other Activities (not otherw	
•	EDICAL-GENERAL COMMERCIAL) - PERMITTED USES
(1) General	
	Accessory use or building
	Internal service facilities
	On-premise signs per Article N
	Retail sales; incidental
(2) Residential - None	
(3) Home Occupations - None	
(4) Governmental	
b.	City of Greenville municipal government building or use (see also section 9-4-103)
c.	County or state government building or use not otherwise listed; excluding
	outside storage and major or minor repair
d	Federal government building or use
(5) Agricultural/Mining	
	Farming; agricultural, horticulture, forestry (see also section 9-4-103)
(6) Recreational/Entertainment	
	Public park or recreational facility
	Athletic club; indoor only
(7) Office/Financial/Medical	
	Office; professional and business, not otherwise listed
	Bank, savings and loans or other savings or investment institutions
(8) Services	
	Barber or beauty salon
	Manicure, pedicure or facial salon
	Photography studio including photo and supply sales
	TV and/or radio broadcast facilities, including receiving and transmission
y(3).	equipment and towers or cellular telephone and wireless communication
	towers not exceeding 80 feet in height
	Printing or publishing service including graphic art, maps, newspapers,
2.	
	magazines and books
aa.	Catering service including food preparation (see also restaurant; conventional
I. I.	and fast food)
	Exercise and weight loss studio; indoor only
	Wellness center, indoor and outdoor facilities
	Launderette; household users
Ш.	Dry cleaners; household users

(9) Repair	
	Jewelry, watch, eyewear or other personal item repair
(10) Retail Trade	Jeweny, watch, eyewear of other personal item repair
	Miscellaneous retail sales; non-durable goods, not otherwise listed
	Pharmacy
	Office and school supply, equipment sales
	Restaurant; conventional
	Restaurant; fast food
к.	Medical supply sales and rental of medically-related products including uniforms and related accessories
	Electronic; stereo, radio, computer, TV, etc sales and accessory repair
S.	Book or card store, news stand
t.	Hobby or craft shop
v.	Video or music store; records, tape, CD and the like sales
w.	Florist
(11) Wholesale/Rental/Vehicle-N	Aobile Home Trade - None
(12) Construction	
с.	Construction office; temporary, including modular office (see also section 9-4-
	103)
(13) Transportation - None	
(14) Manufacturing/Warehousin	g
C.	Bakery; production, storage, and shipment facilities
(15) Other Activities (not otherw	ise listed - all categories) - None
MCG (N	/IEDICAL-GENERAL COMMERCIAL) - SPECIAL USES
(1) General - None	
(2) Residential	
i.	Residential quarters for resident manager, supervisor or caretaker; excluding
	mobile home
(3) Home Occupations - None	
(4) Governmental	
a.	Public utility building or use
(5) Agricultural/Mining - None	
(6) Recreational/Entertainment	
m(1).	Dining and entertainment establishment (see also section 9-4-103)
t.	Athletic club; indoor and outdoor facilities
(7) Office/Financial/Medical - No	ne
(8) Services	
a.	Child day care facilities
b.	Adult day care facilities
ff(1).	
	Mental health, emotional or physical rehabilitation day program facility
ii.	Health services not otherwise listed
(9) Repair - None	
(10) Retail Trade	
(10) Netan Hade C.	
	Wine shop; including on-premise consumption (see also section 9-4-103)

-	Restaurant and/or dining and entertainment establishment; regulated outdoor activities
(11) Wholesale/Rental/Vehicle-M	1obile Home Trade - None
(12) Construction - None	
(13) Transportation - None	
(14) Manufacturing/Warehousing	g - None
(15) Other Activities (not otherw	ise listed - all categories) - None

04/30/07

BUFFERYARD SETBACK AND VEGETATION SCREENING CHART

For Illustrative Purposes Only

PROPOSED LAND USE CLASS (#)	ADJACENT PERMITTED LAND USE CLASS (#)					ADJACENT VACANT ZONE OR NONCONFORMING USE		PUBLIC/PRIVATE STREETS OR R.R.
	Single-Family Residential (1)	Multi-Family Residential (2)	Office/Institutional, light Commercial, Service (3)	Heavy Commercial, Light Industry (4)	Heavy Industrial (5)	Residential (1) - (2)	Non-Residential (3) - (5)	
Multi-Family Development (2)	C	В	Β.	В	В	С	В	A
Office/Institutional, Light Commercial, Service (3)	D	D	В	В	В	D	В	A
Heavy Commercial, Light Industry (4)	E	E	В	В	в	E	В	А
Heavy Industrial (5)	F	F	В	В	В	F	В	A

Bufferyard A (street yard)				
Lot Size	Width	For every 100 linear feet		
Less than 25,000 sq.ft.	4'	2 large street trees		
25,000 to 175,000 sq.ft.	6'	2 large street trees		
Over 175,000 sq.ft.	10'	2 large street trees		
Street tree	s may count tow	ard the minimum acreage.		

Bufferyard B (no	screen required)
Lot Size	Width
Less than 25,000 sq.ft.	4'
25,000 to 175,000 sq.ft.	6'
Over 175,000 sq.ft.	10'

ufferyard C (screen required)	
For every 100 linear feet	
3 large evergreen trees 4 small evergreens 16 evergreen shrubs	
	For every 100 linear feet 3 large evergreen trees 4 small evergreens

Where a fence or evergreen hedge (additional materials) is provided, the bufferyard width may be reduced to eight (8) feet.

	Bufferyard E (screen required)
Width	For every 100 linear feet
30'	6 large evergreen trees 8 small evergreens 26 evergreen shrubs
	th may be reduced by fifty (50%) percent if a en hedge (additional material) or earth berm is provided.

	Bufferyard D (screen required)
Width	For every 100 linear feet
20'	4 large evergreen trees 6 small evergreens 16 evergreen shrubs

Bufferyard width may be reduced by fifty (50%) percent if a fence, evergreen hedge (additional material) or earth berm is provided.

	Bufferyard F (screen required)
Width	For every 100 linear feet
50'	8 large evergreen trees 10 small evergreens 36 evergreen shrubs
	d width may be reduced by fifty (50%) percent if a rgreen hedge (additional material) or earth berm is provided.

Parking Area: Thirty (30) inch high screen required for all parking areas located within fifty (50) feet of a street right-of-way.



City of Greenville, North Carolina

Meeting Date: 4/12/2018 Time: 6:00 PM

Title of Item:

Ordinance requested by Happy Trail Farms, LLC to rezone a total of 55.957 acres located between West Arlington Boulevard and Spring Forest Apartments and Condominiums and along the Norfolk Southern Railroad from MO (Medical-Office) and RA20 (Residential-Agricultural) to MCH (Medical-Heavy Commercial) for Tract 1 -12.243 acres, MCG (Medical-General Commercial) for Tract 2 - 22.041 acres, and MR (Medical-Residential [High Density Multi-family]) for Tract 3 - 21.673 acres

Explanation: Abstract: The City has received a request from Happy Trail Farms, LLC to rezone a total of 55.957 acres located between West Arlington Boulevard and Spring Forest Apartments and Condominiums and along the Norfolk Southern Railroad from MO (Medical-Office) and RA20 (Residential-Agricultural) to MCH (Medical-Heavy Commercial) for Tract 1 - 12.243 acres, MCG (Medical-General Commercial) for Tract 2 - 22.041 acres, and MR (Medical-Residential [High Density Multi-family]) for Tract 3 - 21.673 acres.

Required Notices:

Planning and Zoning meeting notice (property owner and adjoining property owner letter) mailed on March 6, 2018. On-site sign(s) posted on March 6, 2018. City Council public hearing notice (property owner and adjoining property owner letter) mailed on March 27, 2018. Public hearing legal advertisement published on April 2 and April 9, 2018.

Comprehensive Plan:

The Future Land Use and Character Map recommends mixed use (MU) along West Arlington Boulevard between Dickinson Avenue and the Norfolk Southern Railroad transitioning to commercial (C) to the south and residential, high density (HDR) to the west.

Further, potential conservation/open space is recommended along Green Mill Run which is located in the northeastern section of the property.

The Future Land Use and Character Map identifies certain areas as Potential Conservation/Open Space (PCOS). Much of this area is designated based upon data on flood-prone land and environmental constraints that may not correspond precisely with conditions on the ground. Seeing an area designated this way is the beginning of a conversation. When considering rezoning requests or other development proposals, some areas classified as Potential Conservation/Open Space may be determined not to contain anticipated limitations on development, or that existing concerns can reasonably be mitigated. In such cases, the future preferred land use should be based on adjacent Land Use and Character designations, contextual considerations, and the general policies of the comprehensive plan.

Mixed Use

Small-scale activity centers that contain places to live, work, and shop integrated in a walkable pattern. Mixed use buildings are located close together and near the street. Buildings tend to be smaller than mixed use center, high intensity (MUHI), supporting primarily locally-oriented uses and serving as a transition in intensity to nearby neighborhoods.

Intent:

- Vertical mixed use buildings (residential or office above commercial) as well as various single-use buildings that are integrated in a walkable street pattern
- Accommodate parking on-street, behind or to one side of buildings, or in parking structures; limit curb cuts that break main pedestrian ways; wrap parking structures with other uses or decorative elements; light parking well for safety
- Provide pedestrian and vehicular connection to surrounding development

Primary uses: Office Commercial Multi-family residential

Secondary uses: Institutional/Civic

Commercial

Primarily community and regional-scale commercial development situated near and along major roadway corridors. Existing development is characterized by buildings set back from streets behind surface parking. That existing pattern should evolve to become more walkable with shorter blocks, buildings near streets, shared parking and connections to surrounding development.

Intent:

• Provide connectivity to nearby uses (paths, streets)

- Locate new buildings near street on at least one side and accommodate parking to the side or rear of buildings
- Improve/provide public realm features such as signs, sidewalks, landscaping
- Reduce access-points into development for pedestrian and vehicular safety
- Reduce and consolidate surface parking

Primary uses: Commercial (small and large format) Office

Secondary uses: Institutional/civic

Residential, High Density

Residential areas composed primarily of multi-family housing in various forms. Defined by existing development patterns where building size and style tend to be consistent within a development, with large blocks, and limited connectivity between different building types and uses. Future development should take a more traditional neighborhood pattern where different residential types are connected in a walkable pattern. High density residential is typically appropriate near activity centers and corridors.

Intent:

- Provide better vehicular and pedestrian connectivity between developments
- Improve architectural variety and site design for new developments
- Improve streetscape features such as consistent sidewalks, lighting and street trees

Primary uses: Multi-family residential Two-family residential Attached residential (townhomes)

Secondary uses: Office Single-family residential detached (small lot) Institutional/Civic (churches and schools)

There is a designated community activity center at the intersection of Dickinson Avenue and South Memorial Drive. These centers are intended to provide 50,000 - 250,000 square feet of commercial space serving an area of approximately three miles.

There is a designated neighborhood activity center at the intersection of Dickinson Avenue and Spring Forest Road. These centers are intended to provide 20,000-50,000 square feet of commercial space serving an area within one mile.

Thoroughfare/Traffic Report Summary (PWD- Engineering Division):

Based on the possible uses permitted by the requested rezoning, the proposed rezoning classifications could generate 17,653 trips to and from the site on West Arlington Boulevard, which is a net increase of 14,162 additional trips per day.

During the review process, measures to mitigate the traffic will be determined. A traffic impact will be required.

History/Background:

In 1972, the subject properties were incorporated into the City's ETJ (extraterritorial jurisdiction) and zoned RA20 (Residential-Agricultural). In 1999, a portion of Tracts 1 and 2 (8.38 acres) was rezoned to MO (Medical-Office).

Present Land Use:

Farmland

Water/Sewer:

Water and sanitary sewer are available to the properties.

Historic Sites:

There are no known effects on historic sites.

Environmental Conditions/Constraints:

The northeastern section of Tract 3 is impacted by the floodway and floodplain associated with Green Mill Run.

Surrounding Land Uses and Zoning:

North: RA20 - One (1) single-family residence; MO - one (1) vacant lot and Eastern Radiology
South: O - Arlington West Office Park; MCG - Vacant; RA20 - One (1) single-family residence and farmland; and R6 - Spring Village Townhomes
East: MO - Arlington Crossing, Physicians East, Children's Health Services and one (1) vacant lot
West: R6 - Spring Forest Condominiums and Spring Lake Apartments

Density Estimates:

<u>Tract 1</u> Gross Acreage: 12.243 Current Zoning: MO (Medical-Office) and RA20 (Residential-Agricultural) Proposed Zoning: MCH (Medical-Heavy Commercial)

Under the current zoning (MO) and (RA20), the site could accommodate 46,800-

52,100 square feet of medical office space and 20-25 single-family lots.

Under the proposed zoning (MCH), the site could accommodate 95,000 +/- square foot mixed retail/restaurant/service development including: one (1) conventional restaurant (5,600 sq. ft.), personal service (2,000 sq. ft.), one (1) fast food restaurant (2,000 sq. ft.), and mini-storage (10,000 sq.ft.). The remaining area would be used for miscellaneous retail.

Tract 2

Gross Acreage: 22.041

Current Zoning: MO (Medical-Office) and RA20 (Residential-Agricultural) Proposed Zoning: MCG (Medical-General Commercial)

Under the current zoning (MO) and (RA20), the site could accommodate 17,000 square feet of medical office space and 60-80 single-family lots.

Under the proposed zoning (MCG), the site could accommodate 176,000 +/square foot mixed retail/restaurant/service development including: one (1) conventional restaurant (5,600 sq. ft.), personal service (5,000 sq. ft.), fast food restaurants (10,000 sq. ft.) – no drive-thru, one (1) childcare center (14,000 sq. ft.) and office space (50,000). The remaining area would be used for miscellaneous retail.

Tract 3

Gross Acreage: 21.673 Current Zoning: RA20 (Residential-Agricultural) Proposed Zoning: MR (Medical-Residential [High Density Multi-family])

Under the current zoning (RA20), the site could accommodate 70-90 single-family lots.

Under the proposed zoning (MR), the site could accommodate 260-300 multi-family units (1, 2 and 3 bedrooms).

Fiscal Note: No cost to the City.

Recommendation: In staff's opinion, the request is <u>in compliance</u> with <u>Horizons 2026: Greenville's</u> <u>Community Plan</u> and the Future Land Use and Character Map.

"In compliance with the comprehensive plan" should be construed as meaning the requested zoning is (i) either specifically recommended in the text of the Horizons Plan (or addendum to the plan) or is predominantly or completely surrounded by the same or compatible and desirable zoning and (ii) promotes the desired urban form. The requested district is considered desirable and in the public interest, and staff recommends approval of the requested rezoning.

The Planning and Zoning Commission voted unanimously to approve the request

at its March 20, 2018 meeting.

If the City Council determines to approve the zoning map amendment, a motion to adopt the attached zoning map amendment ordinance will accomplish this. The ordinance includes the statutorily required statement describing whether the action taken is consistent with the comprehensive plan and explaining why Council considers the action taken to be reasonable and in the public interest.

If City Council determines to deny the zoning map amendment, in order to comply with this statutory requirement, it is recommended that the motion be as follows:

Motion to deny the request to rezone and to make a finding and determination that the rezoning request is inconsistent with the adopted comprehensive plan including, but not limited to, Policy 1.1.1 guide development with the Future Land Use and Character Map and Policy 1.1.6 guide development using the Tiered Growth Approach, and further that the denial of the rezoning request is reasonable and in the public interest due to the rezoning request does not promote, in addition to the furtherance of other goals and objectives, the safety and general welfare of the community because the requested zoning is not consistent with the recommended Future Land Use and Character designation.

Note: In addition to the other criteria, the Planning and Zoning Commission and City Council shall consider the entire range of permitted and special uses for the existing and proposed zoning districts as listed under Title 9, Chapter 4, Article D of the Greenville City Code.

Viewing Attachments Requires Adobe Acrobat. Click here to download.

Attachments / click to download

- Attachments
- Minutes Happy Trail Farms 18- 1077013
- Ordinance Happy Trail Farms 18-09 1077097

ORDINANCE NO. 18-AN ORDINANCE OF THE CITY COUNCIL OF THE CITY OF GREENVILLE REZONING TERRITORY LOCATED WITHIN THE PLANNING AND ZONING JURISDICTION OF THE CITY OF GREENVILLE, NORTH CAROLINA

WHEREAS, the City Council of the City of Greenville, North Carolina, in accordance with Article 19, Chapter 160A, of the General Statutes of North Carolina, caused a public notice to be given and published once a week for two successive weeks in <u>The Daily Reflector</u> setting forth that the City Council would, on the 12th day of April, 2018, at 6:00 p.m., in the Council Chambers of City Hall in the City of Greenville, NC, conduct a public hearing on the adoption of an ordinance rezoning the following described territory;

WHEREAS, the City Council has been informed of and has considered all of the permitted and special uses of the districts under consideration;

WHEREAS, in accordance with the provisions of North Carolina General Statute 160A-383, the City Council does hereby find and determine that the adoption of the ordinance zoning the following described property is consistent with the adopted comprehensive plan and other officially adopted plans that are applicable and that the adoption of the ordinance zoning the following described property is reasonable and in the public interest due to its consistency with the comprehensive plan and other officially adopted plans that are applicable and, as a result, its furtherance of the goals and objectives of the comprehensive plan and other officially adopted plans that are applicable;

WHEREAS, as a further description as to why the action taken is consistent with the comprehensive plan and other officially adopted plans that are applicable in compliance with the provisions of North Carolina General Statute 160A-383, the City Council of the City of Greenville does hereby find and determine that the adoption of this ordinance is consistent with provisions of the comprehensive plan including, but not limited to, Policy 1.1.1 guide development with the Future Land Use and Character Map and Policy 1.1.6 guide development using the Tiered Growth Approach; and

WHEREAS, as a further explanation as to why the action taken is reasonable and in the public interest in compliance with the provisions of North Carolina General Statute 160A-383, the City Council of the City of Greenville does hereby find and determine that the adoption of this ordinance will, in addition to the furtherance of other goals and objectives, promote the safety and general welfare of the community because the requested zoning is consistent with the recommended Future Land Use and Character designation and is located in a Primary Service Area;

THE CITY COUNCIL OF THE CITY OF GREENVILLE, NORTH CAROLINA, DOES HEREBY ORDAIN:

<u>Section 1.</u> That the following described territory is rezoned from RA20 (Residential-Agricultural) and MO (Medical-Office) to MCH (Medical - Heavy Commercial).

- TO WIT: EMW Properties, Robert W. Evans et al and James A. Evans et al properties (Tract 1)
- LOCATION: Located at the southwestern corner of the intersection of West Arlington Boulevard and the Norfolk Southern Railroad.

DESCRIPTION: Beginning at a point where the western right-of-way of NCSR 1323 (W. Arlington Boulevard) intersects the southern right-of-way of Norfolk and Southern Railroad. From the above described beginning, so located, running thence as follows:

With the western right-of-way of NCSR 1323 (W. Arlington Boulevard), S 42°55'38" E 754.73', S 42°52'43" E 210.34', S 43°24'13" E 66.62', S 43°58'04" E 114.77', S 45°06'49" E 123.29', S 46°32'20" E 89.23', S 46°43'30" E 94.58', S 48°14'17" E 120.80' and S 49°43'32" E 80.74', thence leaving the western right-of-way of NCSR 1323 (W. Arlington Boulevard), S 51°34'54" W 179.87', thence S 51°48'02" W 160.43', thence N 42°56'53" W 1,849.03' to a point on the southern right-of-way of Norfolk and Southern Railroad, thence with the southern right-of-way of Norfolk and Southern Railroad, thence with the southern right-of-way of Norfolk and being a portion of the property described in Deed Book 226, Page 4 of the Pitt County Register of Deeds.

<u>Section 2.</u> That the following described territory is rezoned from RA20 (Residential-Agricultural) and MO (Medical-Office) to MCG (Medical - General Commercial).

- TO WIT: EMW Properties, Robert W. Evans et al and James A. Evans et al properties (Tract 2)
- LOCATION: Located along the southern right-of-way of the Norfolk Southern Railroad and 320+/- feet west of West Arlington Boulevard.

DESCRIPTION: Beginning at a point on the southern right-of-way of Norfolk and Southern Railroad said point being located S 83°40'28" W 373.79' from a point where the western right-of-way of NCSR 1323 (W. Arlington Boulevard) intersects the southern right-of-way of Norfolk and Southern Railroad. From the above described beginning, so located, running thence as follows:

S 42°56'53" E 1,849.03', thence S 51°34'26" W 105.31', thence S 53°31'57" W 186.89', thence S 51°55'16" W 92.15', thence S 40°27'49" W 72.82', thence S 40°17'59" W 17.65', thence N 43°40'05" W 1,885.90', thence N 46°45'23" E 55.08', thence N 43°04'14" W 263.61' to a point on the southern right-of-way of Norfolk and Southern Railroad, thence with the southern right-of-way of Norfolk and Southern Railroad, thence with the southern right-of-way of beginning containing 22.041 acres and being a portion of the property described in Deed Book 226, Page 4 and Deed Book 1146, Page 555 both of the Pitt County Register of Deeds.

<u>Section 3.</u> That the following described territory is rezoned from RA20 (Residential-Agricultural) to MR (Medical - Residential).

TO WIT: James A. Evans et al property (Tract 3)

LOCATION: Located at the current terminus of Gabriel Drive.

DESCRIPTION: Beginning at an existing iron pipe at the northeastern terminus of Gabriel Drive, said iron pipe being the southeastern corner of the JKM Investment Group No. 3, LLC Property as described in Deed Book 1684, Page 345 of the Pitt County Register of Deeds. From the above described beginning, so located, running thence as follows:

Leaving the northeastern terminus of Gabriel Drive and with the eastern line of referenced JKM Investment Group No. 3, LLC Property, N 43°40'05" W 964.86', thence N 06°20'43" W 52.74', thence N 30°29'24" W 92.06', thence N 51°22'46" W 51.31', thence N 23°21'18" W 14.08', thence N 08°47'32" W 47.51', thence N 23°03'58" W 42.68', thence N 33°14'07" W 69.94', thence N 24°33'41" W 41.36', thence N 02°07'13" E 20.11', thence N 61°14'49" W 7.50', thence N 49°09'50" E 187.17', thence S 42°40'03" E 290.03', thence N 47°00'38" E 141.63', thence S 43°40'05" E 1,885.90', thence S 40°16'58" W 201.35', thence S 14°25'16" W 256.64', thence N 43°35'25" W 217.00', thence S 51°30'30" W 37.36', thence N 43°40'05" W 704.57', thence N 43°39'58" W 50.30' to the point of beginning containing 21.673 acres and being a portion of the property recorded in Map Book 4, Page 63 of the Pitt County Register of Deeds.

<u>Section 4.</u> That the Director of Community Development is directed to amend the zoning map of the City of Greenville in accordance with this ordinance.

Section 5. That all ordinances and clauses of ordinances in conflict with this ordinance are hereby repealed.

<u>Section 6.</u> That this ordinance shall become effective upon its adoption.

ADOPTED this 12th day of April, 2018.

P. J. Connelly, Mayor

ATTEST:

Carol L. Barwick, City Clerk

1077097

Excerpt from the DRAFT Planning & Zoning Commission Minutes (03/20/2018)

ORDINANCE REQUESTED BYHAPPY TRAIL FARMS, LLC TO REZONE A TOTAL OF 55.957 ACRES LOCATED BETWEEN WEST ARLINGTON BOULEVARD AND SPRING FOREST APARTMENTS AND CONDOMINIUMS AND ALONG THE NORFOLK SOUTHERN RAILROAD FROM MO (MEDICAL-OFFICE) AND RA20 (RESIDENTIAL-AGRICULTURAL) TO MCH (MEDICAL-HEAVY COMMERCIAL) FOR TRACT 1 - 12.243 ACRES, MCG (MEDICAL-GENERAL COMMERCIAL) FOR TRACT 2 - 22.041 ACRES AND MR (MEDICAL-RESIDENTIAL [HIGH DENSITY MULTI-FAMILY]) FOR TRACT 3 - 21.673 ACRES - APPROVED

Ms. Gooby delineated the property. It is located in the Medical District between West Arlington Boulevard and Spring Forest Road. The property is vacant with multi-family to the west and offices to the north and east. The northwest section of Tract 3 is impacted by the floodway and floodplain associated with Green Mill Run. This request is for commercial and multi-family. It is anticipated to generate an increase of 14,000 trips per day. There will be a connection from Gabriel Drive to Arlington Boulevard. This connection will align with the entrance of Physicians East. For Tracts 1 and 2, staff anticipate 270,000 square feet of a combination of retail, fast food and conventional restaurants, personal services, office, day care and/or mini-storage uses. For Tract 3, staff anticipated 260-300 multi-family units. The Future Land Use and Character Plan Map recommends mixed use for the area bounded by West Arlington Boulevard, Dickinson Avenue, Spring Forest Road and the Norfolk Southern Railroad. This character is described as an area to live, work and shop with primary uses bring commercial, office and multi-family. In staff's opinion, the request is in compliance with <u>Horizons 2026: Greenville's Community Plan</u> and the Future Land Use and Character Plan Map.

Chairman King opened the public hearing.

Mr. Mike Baldwin, Baldwin Design Consultants, representative for the applicant, spoke in favor of the request. This request is an example of transitional zoning. There will be commercial along Arlington Boulevard and multi-family abutting the existing multi-family on Spring Forest Road. There will be a connection from Gabriel Drive to Arlington Boulevard. I have met with Rik DiCesare, City Traffic Engineer, to discuss the possibility of a stop light at the connection between Gabriel Drive and Arlington Boulevard. There will also be traffic mitigation such as, decal lanes.

Ms. Reid asked if there was enough space for a stop light with the existing stop light at Dickinson Avenue.

Rik DiCesare, City Traffic Engineer, stated that the traffic reports are a best guess of traffic generation that are conservative in nature. This particular site will require a lot of traffic mitigation and a traffic impact study will be required. The City and NCDOT will determine the study area for the traffic impact study. The decision for an additional stop light will be determined when a site plan is submitted.

Ms. Leech spoke about the need for comprehensive traffic studies that take into account new developments.

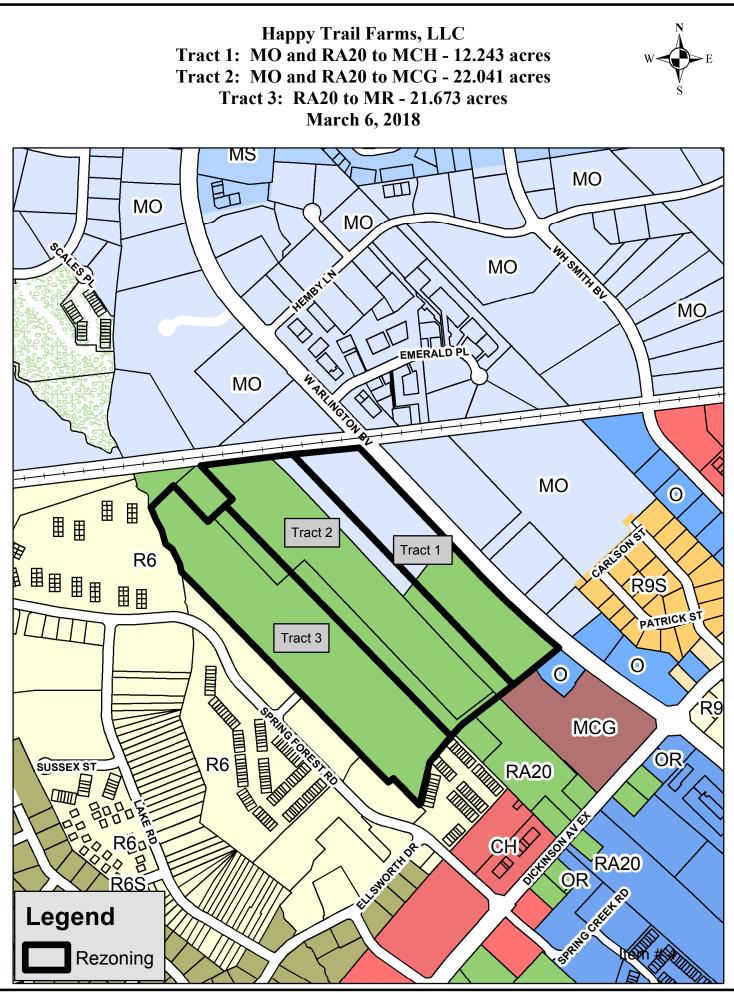
Mr. DiCesare stated that the models are updated with new traffic counts as plans are approved.

No one spoke in opposition.

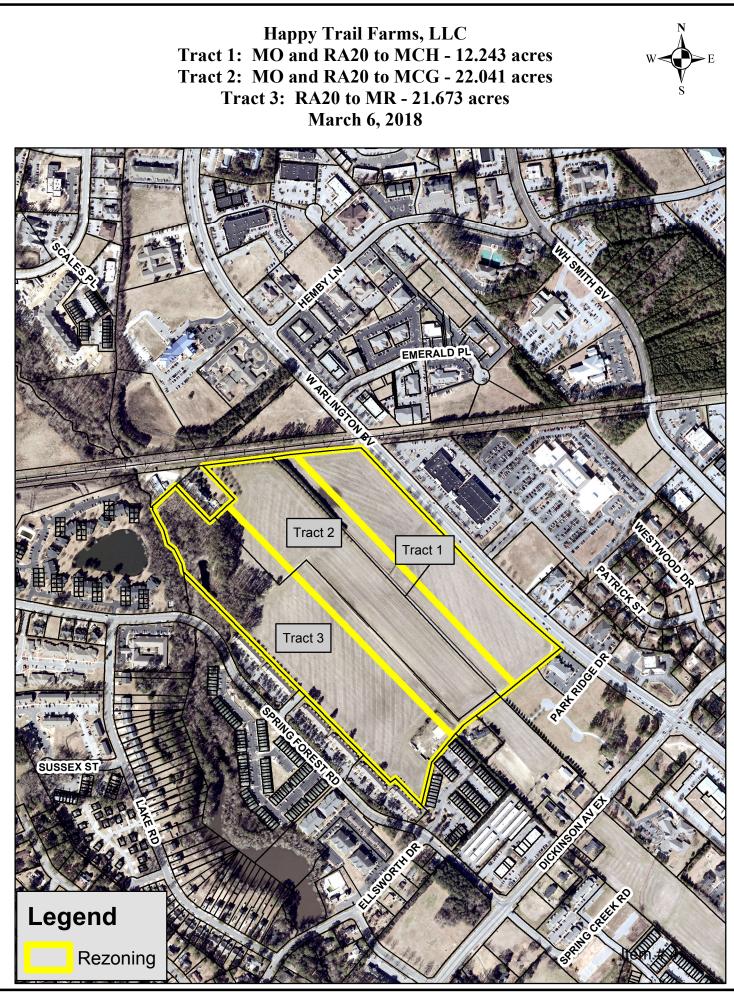
Chairman King closed the public hearing and opened for board discussion.

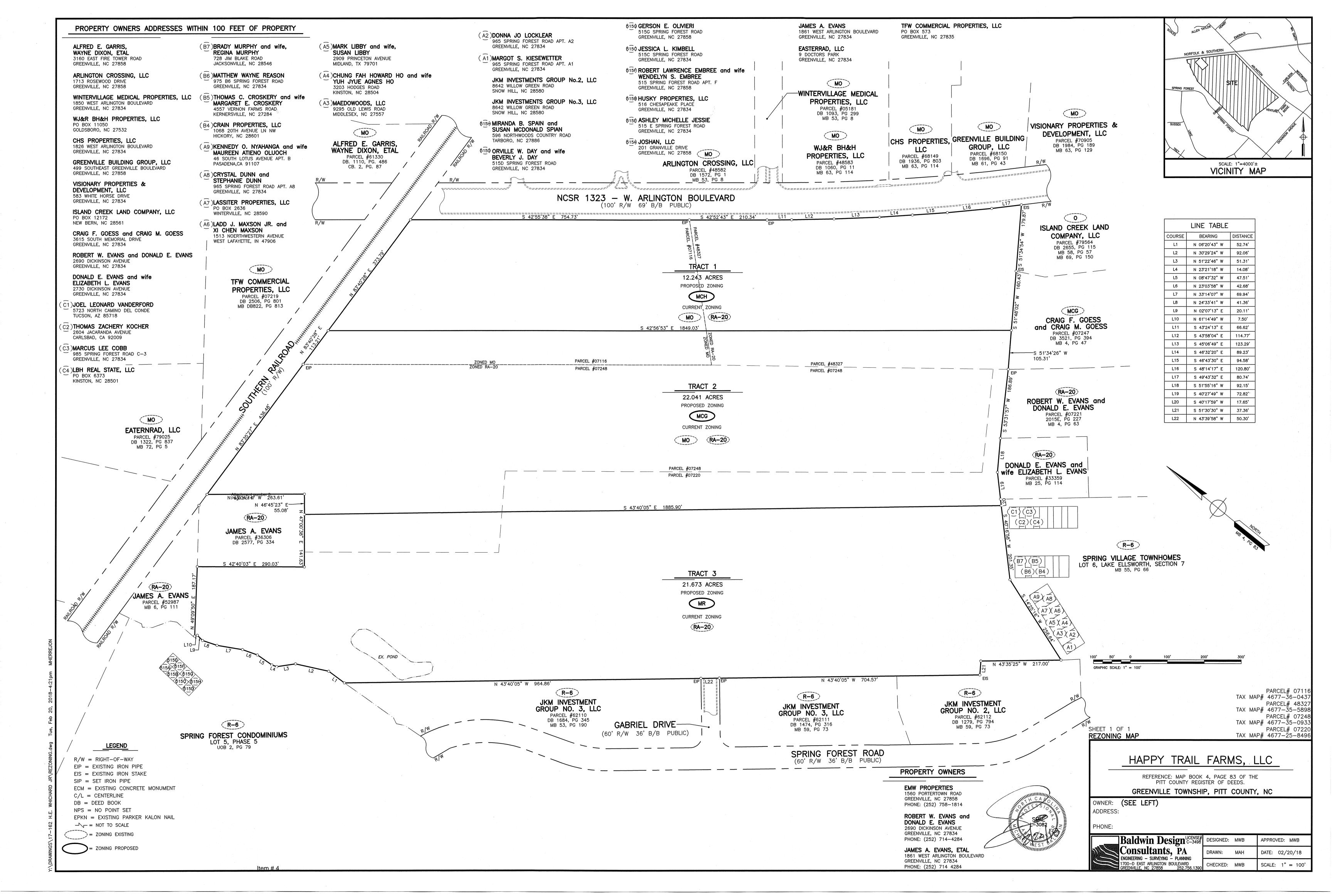
Motion made by Mr. Robinson, seconded by Mr. Overton, to recommend approval of the proposed amendment to advise that it is consistent with the Comprehensive Plan and to adopt the staff report which addresses plan consistency and other matters. Motion passed unanimously.

Attachment number 3 Page 1 of 17



Attachment number 3 Page 2 of 17





REZONING THOROUGHFARE/TRAFFIC VOLUME REPORT number 3

Applicant: Happy Trail Farms, LLC Case No: 18-09 **Property Information** Tract 1: MO (Medical-Office) and RA20 (Residential-Agricultural) **Current Zoning:** Tract 2: MO (Medical-Office) and RA20 (Residential-Agricultural) Tract 3: RA20 (Residential-Agricultural) **Proposed Zoning:** Tract 1: MCH (Medical-Heavy Commercial) N Tract 2: MCG (Medical-General Commerical) Tract 3: MR (Medical-Residential [High Density Multi-Family]) **Current Acreage:** Tract 1: 12.243 acres Tract 2: 22.041 acres Tract 3: 21.673 acres Arlington Blvd, between RR tracks & Dickinson Ave Location: **Location Map** Points of Access: Arlington Blvd, neighborhood streets to the west

Transportation Background Information

1.) Arlington Blvd- City maintained

in a star a sta	tained		
	Existing Street Section	Ultimate Thoroughfare Street Section	
Description/cross section	5-lane, curb & gutter	4 lanes divided with rai	sed median
Right of way width (ft)	100	100	
Speed Limit (mph)	45	no change	
Current ADT:	29,650 (*)	UltimateDesign ADT:	39,700 vehicles/day (**)
Design ADT:	28,900 vehicles/day (**)	_	
Controlled Access	No		
Thoroughfare Plan Status:	Major Thoroughfare		
Other Information: There a	re sidewalks along Arlington Blvd	that service this property.	

Notes:

 (*) 2016 NCDOT count adjusted for a 2% annual growth rate
 (**) Traffic volume based an operating Level of Service D for existing geometric conditions ADT – Average Daily Traffic volume

Transportation Improvement Program Status: No planned improvements.

Trips generated by proposed use/change

Current Zoning: 4,362 -vehicle trips/day (*)

Proposed Zoning: 22,066 -vehicle trips/day (*)

Estimated Net Change: increase of 17704 vehicle trips/day (assumes full-build out) (* - These volumes are estimated and based on an average of the possible uses permitted by the current and proposed zoning.)

Impact on Existing Roads

The overall estimated trips presented above are distributed based on current traffic patterns. The estimated ADTs on Arlington Blvd are as follows:

1.) Arlington Blvd, North of Site (40%): "No build" ADT of 29,650

Estimated ADT with Proposed Zoning (full build) - 38,476 Estimated ADT with Current Zoning (full build) - 31,395 Not ADT shange = 7.081 (238)

Net ADT change = 7,081 (23% increase)

Attachment number 3 Applicant: Happy Trail Farms, LLC

2.) Arlington Blvd, south of Site (40%): "No build" ADT of 29,650

Estimated ADT with Proposed Zoning (full build) - 38,476 Estimated ADT with Current Zoning (full build) - 31,395 Net ADT change = 7,081 (23% increase)

Assume 20% of traffic will utilize the neighborhood streets to the west.

Staff Findings/Recommendations

Based on possible uses permitted by the requested rezoning, the proposed rezoning classification could generate 17653 trips to and from the site on Arlington Blvd, which is a net increase of 14162 additional trips per day.

During the review process, measures to mitigate the traffic will be determined. A traffic impact analysis will be required.

	EXISTING ZONING	
RA20 (RESIDENTIAL-AGRICULTURAL) - PERMITTED USES		
(1) General		
	Accessory use or building	
	On-premise signs per Article N	
(2) Residential		
	Single-family dwelling	
	Master Plan Community per Article J	
	Residential cluster development per Article M	
	Family care homes (see also 9-4-103)	
	Room renting	
	-	
(3) Home Occupations -	- None	
(4) Governmental	City of Croonville municipal government building or use (see also section 0.4.102)	
D.	City of Greenville municipal government building or use (see also section 9-4-103)	
(5) Agricultural/Mining		
	Farming; agricultural, horticulture, forestry (see also section 9-4-103)	
	Wayside market for farm products produced on-site	
е.	Kennel (see also section 9-4-103)	
f.	Stable; horse only (see also section 9-4-103)	
g.	Stable; per definition (see also section 9-4-103)	
h	Animal boarding not otherwise listed; outside facility, as an accessory or principal use	
	Beekeeping; minor use (see also section 9-4-103)	
(6) Recreational/Entert		
	Public park or recreational facility	
	Private noncommercial park or recreational facility	
(7) Office/Financial/Me		
(8) Services		
	Church or place of worship (see also section 9-4-103)	
(9) Repair - None (10) Retail Trade - None		
	- Vehicle-Mobile Home Trade - None	
(12) Construction		
C.	Construction office; temporary, inclding modular office (see also section 9-4-103)	
(13) Transportation - No		
(14) Manufacturing/Wa	arehousing - None	
(15) Other Activities (no	ot otherwise listed - all categories) - None	
	RA20 (RESIDENTIAL-AGRICULTURAL) - SPECIAL USES	
(1) General - None		
(2) Residential		
	Two-family attached dwelling (duplex)	
	Mobile home (see also section 9-4-103)	
-	Retirement center or home	
	Nursing, convalescent or matenity home; major care facility	
	Item # 4	

o(1)	Nursing, convalescent or matenity home; minor care facility	
(3) Home Occupations	internet of matching none, million care facility	
	Home occupation; not otherwise listed	
	Home occupation; barber and beauty shop	
	Home occupation; manicure, pedicure or facial salon	
(4) Governmental		
	Public utility building or use	
(5) Agricultural/Mining		
	Greenhouse or plant nursery; including acessory sales	
	Beekeeping; major use	
	Solar energy facility	
(6) Recreational/Enterta		
a.	Golf course; 18-hole regulation length (see also section 9-4-103)	
a(1).	Golf course; 9-hole regulation length (see also section 9-4-103)	
c(1).	Tennis club; indoor and outdoor facilities	
(7) Office/Financial/Me	dical - None	
(8) Services		
a.	Child day care facilities	
b.	Adult day care facilities	
d.	Cemetery	
g.	School; junior and senior high (see also section 9-4-103)	
h.	School; elementary (see also section 9-4-103)	
i.	School; nursery and kindergarten (see also section 9-4-103)	
(9) Repair - None		
(10) Retail Trade - None		
(11) Wholesale/Rental/	Vehicle-Mobile Home Trade - None	
(12) Construction - Non	e	
(13) Transportation - No	one	
(14) Manufacturing/Wa	rehousing - None	
(15) Other Activities (no	ot otherwise listed - all categories) - None	
	MO (MEDICAL-OFFICE) - PERMITTED USES	
(1) General		
а.	Accessory use or building	
b.	Internal service facilities	
	On-premise signs per Article N	
f.	Retail sales; incidental	
(2) Residential		
	Group care facility	
	Retirement center or home	
	Nursing, convalescent or maternity home; major care facility	
(3) Home Occupations -	None	
(4) Governmental		
b.	City of Greenville municipal government building or use (see also section 9-4-103)	
C.	County or state government building or use not otherwise listed; excluding outside	
	storage and major or minor repair	

	Public park or recreational facility
g.	Private noncommercial recreation; indoor only, not otherwise listed
(7) Office/Financial/Me	
	Office; professional and business, not otherwise listed
	Bank, savings and loans or other savings or investment institutions
e.	Medical, dental, ophthalmology or similar clinic, not otherwise listed
(8) Services	
n.	Auditorium
r.	Art gallery
	Art studio including art and supply sales
y(3).	TV and/or radio broadcast facilities, including receiving and transmission equipment
	and towers or cellular telephone and wireless communication towers not exceeding
	80 feet in height
	Hospital
ii.	Wellness center, indoor and outdoor facilities
(9) Repair - None	
(10) Retail Trade	
d.	Pharmacy
	Book or card store, news stand
	Florist
	Vehicle-Mobile Home Trade - None
(12) Construction	
C.	Construction office; temporary, including modular office (see also section 9-4-103)
(13) Transportation - No	one
(14) Manufacturing/Wa	
	ot otherwise listed - all categories) - None
	totherwise listed - all categories) - None
	MO (MEDICAL-OFFICE) - SPECIAL USES
(15) Other Activities (no	
(15) Other Activities (no(1) General - None(2) Residential	
(15) Other Activities (no(1) General - None(2) Residential	MO (MEDICAL-OFFICE) - SPECIAL USES
(15) Other Activities (no(1) General - None(2) Residential	MO (MEDICAL-OFFICE) - SPECIAL USES Residential quarters for resident manager, supervisor or caretaker; excluding mobile home
 (15) Other Activities (no. (1) General - None (2) Residential i. (3) Home Occupations - (4) Governmental 	MO (MEDICAL-OFFICE) - SPECIAL USES Residential quarters for resident manager, supervisor or caretaker; excluding mobile home None
 (15) Other Activities (no. (1) General - None (2) Residential i. (3) Home Occupations - (4) Governmental a. 	MO (MEDICAL-OFFICE) - SPECIAL USES Residential quarters for resident manager, supervisor or caretaker; excluding mobile home None Public utility building or use
 (15) Other Activities (no. (1) General - None (2) Residential i. (3) Home Occupations - (4) Governmental a. (5) Agricultural/Mining 	MO (MEDICAL-OFFICE) - SPECIAL USES Residential quarters for resident manager, supervisor or caretaker; excluding mobile home None Public utility building or use - None
 (15) Other Activities (no. (1) General - None (2) Residential i. (3) Home Occupations - (4) Governmental a. (5) Agricultural/Mining (6) Recreational/Entertal 	MO (MEDICAL-OFFICE) - SPECIAL USES Residential quarters for resident manager, supervisor or caretaker; excluding mobile home - None Public utility building or use - None
 (15) Other Activities (no. (1) General - None (2) Residential i. (3) Home Occupations - (4) Governmental a. (5) Agricultural/Mining (6) Recreational/Enterta m(1). 	MO (MEDICAL-OFFICE) - SPECIAL USES Residential quarters for resident manager, supervisor or caretaker; excluding mobile home None Public utility building or use - None Dining and entertainment establishment (see also section 9-4-103)
 (15) Other Activities (no. (1) General - None (2) Residential i. (3) Home Occupations - (4) Governmental a. (5) Agricultural/Mining (6) Recreational/Enterta m(1). s. 	MO (MEDICAL-OFFICE) - SPECIAL USES Residential quarters for resident manager, supervisor or caretaker; excluding mobile home None Public utility building or use - None ainment Dining and entertainment establishment (see also section 9-4-103) Athletic club; indoor only
 (15) Other Activities (no. (1) General - None (2) Residential i. (3) Home Occupations - (4) Governmental a. (5) Agricultural/Mining (6) Recreational/Enterta m(1). 	MO (MEDICAL-OFFICE) - SPECIAL USES Residential quarters for resident manager, supervisor or caretaker; excluding mobile home None Public utility building or use - None ainment Dining and entertainment establishment (see also section 9-4-103) Athletic club; indoor only

	Adult day care facilities
	Barber or beauty salon
t.	Manicure, pedicure or facial salon
j.	College and other institutions of higher learning
	Convention center; private
	Hotel, motel bed and breakfast inn; limited stay lodging (see also residential quarters
s(1).	Hotel, motel bed and breakfast inn; extended stay lodging (see also residential
	quarters for resident manager, supervisor or caretaker and section 9-4-103)
ff(1).	Mental health, emotional or physical rehabilitation day program facility
hh.	Exercise and weight loss studio; indoor only
jj.	Health services not otherwise listed
ll(1).	Dry cleaners; household users; drop-off/pick-up station only
(9) Repair- None	
(10) Retail Trade	
C.	Wine shop; including on-premise consumption (see also section 9-4-103)
f.	Office and school supply, equipment sales
h.	Restaurant; conventional
i.	Restaurant; fast food (limited to multi-unit structures which contain not less than
	three separate uses)
j.	Restaurant and/or dining and entertainment establishment; regulated outdoor
	activities
k.	Medical supply sales and rental of medically-related products including uniforms and
	related accessories
t.	Hobby or craft shop
(11) Wholesale/Rental/	Vehicle-Mobile Home Trade - None
(12) Construction - Non	e
(13) Transportation - No	one
(14) Manufacturing/Wa	irehousing - None
(15) Other Activities (no	ot otherwise listed - all categories) - None
	REQUESTED ZONING
	MCH (MEDICAL-HEAVY COMMERCIAL) - PERMITTED USES
(1) General	
a.	Accessory use or building
b.	Internal service facilities
C.	On-premise signs per Article N
f.	Retail sales; incidental
(2) Residential - None	
(3) Home Occupations -	None
(4) Governmental	
b.	City of Greenville municipal government building or use (see also section 9-4-103)
C.	County or state government building or use not otherwise listed; excluding outside
	storage and major or minor repair
d.	Federal government building or use
(5) Agricultural/Mining	

	Farming; agricultural, horticulture, forestry (see also section 9-4-103)
	Greenhouse or plant nursery; including accessory sales
(6) Recreational/Enter	ainment
f	Public park or recreational facility
S	Athletic club; indoor only
(7) Office/Financial/Me	edical
а	Office; professional and business, not otherwise listed
d	Bank, savings and loans or other savings or investment institutions
е	Medical, dental, ophthalmology or similar clinic, not otherwise listed
f	Veterinary clinic or animal hospital (see also animal boarding; outside facility, kennel
	and stable)
(8) Services	
	Barber or beauty salon
	Manicure, pedicure or facial salon
	Auditorium
	Church or place of worship (see also section 9-4-103)
	Art gallery
	Hotel, motel bed and breakfast inn; limited stay lodging (see also residential quarters
5	
	for resident manager, supervisor or caretaker and section 9-4-103)
	Art studio including art and supply sales
	Art studio including art and supply sales
	Photography studio including photo and supply sales
y(3)	. TV and/or radio broadcast facilities, including receiving and transmission equipment
	and towers or cellular telephone and wireless communication towers not exceeding
	80 feet in height
аа	Catering service including food preparation (see also restaurant; conventional and fast
	food)
	Exercise and weight loss studio; indoor only
	Wellness center, indoor and outdoor facilities
	Launderette; household users
I	Dry cleaners; household users
(9) Repair	
g	. Jewelry, watch, eyewear or other personal item repair
(10) Retail Trade	
a	Miscellaneous retail sales; non-durable goods, not otherwise listed
b	Gasoline or automotive fuel sales; accessory or principal use, retail
d	Pharmacy
	Convenience store (see also gasoline sales)
	Office and school supply, equipment sales
	Restaurant; conventional
	Restaurant; fast food
	Medical supply sales and rental of medically-related products including uniforms and
K	related accessories
n	Furniture and home furnishing sales not otherwise listed
	Book or card store, news stand
	Hobby or craft shop
V	Video or music store; records, tape, CD and the like sales Item # 4

	Florist
	Vehicle-Mobile Home Trade - None
(12) Construction	
a.	Licensed contractor; general electrical, plumbing, mechanical, etc excluding outside storage
C	Construction office; temporary, including modular office (see also section 9-4-103)
	construction onice, temporary, including modular onice (see also section 3-4-103)
f.	Hardware store
(13) Transportation	
h.	Parking lot or structure; principal use
(14) Manufacturing/Wa	rehousing
С.	Bakery; production, storage, and shipment facilities
i.	Moving and storage of nonhazardous materials; excluding outside storage
	Mini-storage warehouse, household; excluding outside storage
	ot otherwise listed - all categories) - None
	MCH (MEDICAL-HEAVY COMMERCIAL) - SPECIAL USES
(1) General	
· · ·	Incidental assembly of products sold at retail or wholesale as an accessory to principal
6.	uses
(2) Residential	
i.	Residential quarters for resident manager, supervisor or caretaker; excluding mobile
	home
(3) Home Occupations -	None
(4) Governmental	
	Public utility building or use
(5) Agricultural/Mining	
(6) Recreational/Enterta	
	Dining and entertainment establishment (see also section 9-4-103)
	Athletic club; indoor and outdoor facilities
(7) Office/Financial/Me	
	Office; customer service, not otherwise listed, including accessory service delivery
C.	vehicle parking and indoor storage
(8) Services	
	Child day care facilities
	Adult day care facilities
	College and other institutions of higher learning
	Hotel, motel bed and breakfast inn; extended stay lodging (see also residential
5(1).	
	quarters for resident manager, supervisor or caretaker and section 9-4-103)
ff(1).	Mental health, emotional or physical rehabilitation day program facility
	Vocational rehabilitation center
	Health services not otherwise listed
(9) Repair	
	Minor repair; as an accessory or principal use
(10) Retail Trade	
	Wine shop; including on-premise consumption (see also section 9-4-103)
L	while shop, including on premise consumption (see also section 5-4-103)

	Auto part sales (see also major and minor repair)				
	ff. Tobacco shop (Class 1) (see also section 9-4-103)				
	Vehicle-Mobile Home Trade - None				
(12) Construction - Non					
(13) Transportation - No	one				
(14) Manufacturing/Wa	rehousing				
m.	Warehouse; accessory to approved commercial or industrial uses within the district;				
	excluding outside storage				
t.	Manufacture of nonhazardous medical supplies or medical products, including				
	distribution				
(15) Other Activities (no	ot otherwise listed - all categories) - None				
N	ICG (MEDICAL-GENERAL COMMERCIAL) - PERMITTED USES				
(1) General					
a.	Accessory use or building				
b.	Internal service facilities				
C.	On-premise signs per Article N				
f.	Retail sales; incidental				
(2) Residential - None					
(3) Home Occupations -	None				
(4) Governmental					
	City of Greenville municipal government building or use (see also section 9-4-103)				
C.	County or state government building or use not otherwise listed; excluding outside				
	storage and major or minor repair				
	Federal government building or use				
(5) Agricultural/Mining					
	Farming; agricultural, horticulture, forestry (see also section 9-4-103)				
(6) Recreational/Enterta					
	Public park or recreational facility				
	Athletic club; indoor only				
(7) Office/Financial/Me	dical				
а.	Office; professional and business, not otherwise listed				
d.	Bank, savings and loans or other savings or investment institutions				
(8) Services					
e.	Barber or beauty salon				
f.	Manicure, pedicure or facial salon				
۷.	Photography studio including photo and supply sales				
y(3).	TV and/or radio broadcast facilities, including receiving and transmission equipment				
	and towers or cellular telephone and wireless communication towers not exceeding				
	80 feet in height				
Ζ.	Printing or publishing service including graphic art, maps, newspapers, magazines and				
	books				
аа.	Catering service including food preparation (see also restaurant; conventional and fast food)				
hh.	Exercise and weight loss studio; indoor only				
	Wellness center, indoor and outdoor facilities				

	Launderette; household users					
	Dry cleaners; household users					
(9) Repair						
g.	Jewelry, watch, eyewear or other personal item repair					
(10) Retail Trade						
a.	Miscellaneous retail sales; non-durable goods, not otherwise listed					
d.	Pharmacy					
f.	Office and school supply, equipment sales					
h.	Restaurant; conventional					
i.	Restaurant; fast food					
k.	Medical supply sales and rental of medically-related products including uniforms and					
	related accessories					
Ι.	Electronic; stereo, radio, computer, TV, etc sales and accessory repair					
	Book or card store, news stand					
	Hobby or craft shop					
	Video or music store; records, tape, CD and the like sales					
	Florist					
	/Vehicle-Mobile Home Trade - None					
(12) Construction						
	Construction office; temporary, including modular office (see also section 9-4-103)					
с.						
(13) Transportation - N	one					
(14) Manufacturing/Wa	arehousing					
C.	Bakery; production, storage, and shipment facilities					
(15) Other Activities (no	ot otherwise listed - all categories) - None					
	MCG (MEDICAL-GENERAL COMMERCIAL) - SPECIAL USES					
(1) General - None						
(2) Residential						
	Residential quarters for resident manager, supervisor or caretaker; excluding mobile					
	home					
(3) Home Occupations						
(4) Governmental						
	Public utility building or use					
(5) Agricultural/Mining						
(6) Recreational/Entert						
	Dining and entertainment establishment (see also section 9-4-103)					
	Athletic club; indoor and outdoor facilities					
(7) Office/Financial/Me						
(8) Services						
	Child day care facilities					
	Child day care facilities Adult day care facilities					
	•					
	Mental health, emotional or physical rehabilitation day program facility					
	Health services not otherwise listed					
UNI Ronair - Nono						
(9) Repair - None						
(10) Retail Trade	Wine shop; including on-premise consumption (see also section 9-4-103)					

j.	Restaurant and/or dining and entertainment establishment; regulated outdoor
	activities
	Vehicle-Mobile Home Trade - None
(12) Construction - Non	
(13) Transportation - No	
(14) Manufacturing/Wa	
(15) Other Activities (no	ot otherwise listed - all categories) - None
	MR (MEDICAL-RESIDENTIAL) - PERMITTED USES
(1) General	
	Accessory use or building
	On-premise signs per Article N
(2) Residential	
	Single-family dwelling
b.	Two-family attached dwelling (duplex)
	Multi-family development per Article I
	Residential cluster development per Article M
k.	Family care homes (see also 9-4-103)
q.	Room renting
(3) Home Occupations -	None
(4) Governmental	
b.	
	City of Greenville municipal government building or use (see also section 9-4-103)
(5) Agricultural/Mining	
a.	Farming; agricultural, horticulture, forestry (see also section 9-4-103)
Ι.	Beekeeping; minor use (see also section 9-4-103)
(6) Recreational/Enterta	ainment
f.	Public park or recreational facility
	Private noncommercial park or recreational facility
(7) Office/Financial/Me	
(8) Services	
	Church or place of worship (see also section 9-4-103)
(9) Repair - None	
(10) Retail Trade - None	
	Vehicle-Mobile Home Trade - None
(12) Construction	
	Construction office; temporary, including modular office (see also section 9-4-103)
(13) Transportation - No	ne
(14) Manufacturing/Wa	
	ot otherwise listed - all categories) - None
	MR (MEDICAL-RESIDENTIAL) - SPECIAL USES
(1) General - None	
. ,	
(2) Residential	Land use intensity multi-family (LLU) development rating 50 per Article K
	Land use intensity multi-family (LUI) development rating 50 per Article K
	Group care facility
n.	Retirement center or home

0.	Nursing, convalescent or maternity home; major care facility			
o(1).	Nursing, convalescent or maternity home; minor care facility			
(3) Home Occupations				
a. Home occupation; not otherwise listed				
(4) Governmental				
a.	Public utility building or use			
(5) Agricultural/Mining -	- None			
(6) Recreational/Enterta	ainment			
c(1).	Tennis club; indoor and outdoor facilities			
(7) Office/Financial/Med	dical - None			
(8) Services				
a.	Child day care facilities			
b.	Adult day care facilities			
g.	School; junior and senior high (see also section 9-4-103)			
h. School; elementary (see also section 9-4-103)				
i.	School; nursery and kindergarten (see also section 9-4-103)			
(9) Repair - None				
(10) Retail Trade - None				
(11) Wholesale/Rental/Vehicle-Mobile Home Trade - None				
(12) Construction - None				
(13) Transportation - None				
(14) Manufacturing/Warehousing - None				
15) Other Activities (not otherwise listed - all categories) - None				

04/30/07

BUFFERYARD SETBACK AND VEGETATION SCREENING CHART

For Illustrative Purposes Only

PROPOSED LAND USE CLASS (#)	ADJACENT PERMITTED LAND USE CLASS (#)			ADJACENT VACANT ZONE OR NONCONFORMING USE		PUBLIC/PRIVATE STREETS OR R.R.		
	Single-Family Residential (1)	Multi-Family Residential (2)	Office/Institutional, light Commercial, Service (3)	Heavy Commercial, Light Industry (4)	Heavy Industrial (5)	Residential (1) - (2)	Non-Residential (3) - (5)	
Multi-Family Development (2)	C	В	Β.	В	В	С	В	A
Office/Institutional, Light Commercial, Service (3)	D	D	В	В	В	D	В	A
Heavy Commercial, Light Industry (4)	E	E	В	В	в	E	В	А
Heavy Industrial (5)	F	F	В	В	В	F	В	A

Bufferyard A (street yard)				
Lot Size	Width	For every 100 linear feet		
Less than 25,000 sq.ft.	4' 🔨	2 large street trees		
25,000 to 175,000 sq.ft.	6'	2 large street trees		
Over 175,000 sq.ft.	10'	2 large street trees		
Street trees may count toward the minimum acreage.				

screen required)
Width
4'
6'
10'

Bufferyard C (screen required)				
For every 100 linear feet				
3 large evergreen trees 4 small evergreens 16 evergreen shrubs				
	For every 100 linear feet 3 large evergreen trees 4 small evergreens			

Where a fence or evergreen hedge (additional materials) is provided, the bufferyard width may be reduced to eight (8) feet.

E	Bufferyard E (screen required)
Width	For every 100 linear feet
30'	6 large evergreen trees 8 small evergreens 26 evergreen shrubs
	n may be reduced by fifty (50%) percent if a n hedge (additional material) or earth berm is provided.

E	Bufferyard D (screen required)	
Width	For every 100 linear feet	
20'	4 large evergreen trees 6 small evergreens 16 evergreen shrubs	

Bufferyard width may be reduced by fifty (50%) percent if a fence, evergreen hedge (additional material) or earth berm is provided.

Bufferyard F (screen required)				
Width	For every 100 linear feet			
50'	8 large evergreen trees 10 small evergreens 36 evergreen shrubs			
	d width may be reduced by fifty (50%) percent if a rgreen hedge (additional material) or earth berm is provided.			

Parking Area: Thirty (30) inch high screen required for all parking areas located within fifty (50) feet of a street right-of-way.

RESIDENTIAL DENSITY CHART					
Density Level	Future Land Use and Character Type	Applicable Zoning District(s)	Units per Acre***		
	Uptown Edge (UE)	CDF	17 units per acre		
	Mixed Use, High Intensity	OR	17 units per acre		
High	(MUHI)	R6	17 units per acre		
	Residential, High Density	R6	17 units per acre		
	(HDR)	R6MH	17 units per acre		
	Medical-Transition (MT)	MR	17 units per acre		
		OR	17 units per acre		
	Mixed Use (MU)	R6	17 units per acre		
		R6A	9 units per acre		
High to Medium	Uptown Neighborhood (UN)	R6S	7 units per acre		
	The distance in the back have do	R6	17 units per acre		
	Traditional Neighborhood, Medium-High Density (TNMH)	R6A	9 units per acre		
		R6S	7 units per acre		
	Teeditional Mainheadarad Law	R9	6 units per acre		
	Traditional Neighborhood, Low- Medium Density (TNLM)	R9S	5 units per acre		
		R15S	3 units per acre		
Medium to Low		R9S	5 units per acre		
	Residential, Low-Medium	R15S	3 units per acre		
	Density (LMHR)	RA20	4 units per acre		
		MRS	4 units per acre		

*** Maximim allowable density in the respective zoning district.



City of Greenville, North Carolina

Meeting Date: 4/12/2018 Time: 6:00 PM

Title of Item:

Ordinance requested by Alice C. Glennon to rezone 0.94+/- acres located along Hooker Road between May and Ione Streets from CDF (Downtown Commercial Fringe) to CH (Heavy Commercial)

Explanation: Abstract: The City has received a request from Alice C. Glennon to rezone 0.94+/- acres located along Hooker Road between May and Ione Streets from CDF (Downtown Commercial Fringe) to CH (Heavy Commercial).

Required Notices:

Planning and Zoning meeting notice (property owner and adjoining property owner letter) mailed on March 6, 2018.On-site sign(s) posted on March 6, 2018.City Council public hearing notice (property owner and adjoining property owner letter) mailed on March 27, 2018.Public hearing legal advertisement published on April 2 and April 9, 2018.

Comprehensive Plan:

The Future Land Use and Character Map recommends mixed use, high intensity (MUHI) at the southwestern corner of the intersection of Dickinson Avenue and Hooker Road transitioning to mixed use (MU) between May Street and the Tucker Circle Subdivision. Further, the map recommends traditional neighborhood, medium - high density (TNMH) for the interior area bounded by May Street.

Mixed Use, High Intensity

Large-scale activity centers that contain places to live, work, and shop integrated in a walkable pattern. Multi-story mixed use buildings are located close together and near the street. Large floorplate buildings may support uses that serve the broader community and region.

Intent:

- Vertical mixed use buildings (residential or office above commercial) as well as multi-story single-use buildings that are integrated in a walkable street pattern
- Accommodate parking on-street, behind or to one side of buildings, or in parking structures; limit curb cuts that break main pedestrian ways; wrap parking structures with other uses or decorative elements; light parking well for safety
- Provide pedestrian and vehicular connection to surrounding development

Primary uses: Office Commercial Multi-family residential

Secondary uses: Institutional/Civic

Mixed Use

Small-scale activity centers that contain places to live, work, and shop integrated in a walkable pattern. Mixed use buildings are located close together and near the street. Buildings tend to be smaller than mixed use center, high intensity (MUHI), supporting primarily locally-oriented uses and serving as a transition in intensity to nearby neighborhoods.

Intent:

- Vertical mixed use buildings (residential or office above commercial) as well as various single-use buildings that are integrated in a walkable street pattern
- Accommodate parking on-street, behind or to one side of buildings, or in parking structures; limit curb cuts that break main pedestrian ways; wrap parking structures with other uses or decorative elements; light parking well for safety
- Provide pedestrian and vehicular connection to surrounding development

Primary uses: Office Commercial Multi-family residential

Secondary uses: Institutional/Civic

Traditional Neighborhood, Medium-High Density

Primarily residential area featuring a mix of higher density housing types ranging from multi-family, townhomes, and small-lot single-family detached. They are typically located within a walkable distance to a neighborhood activity center. Traditional neighborhoods should have a walkable street network of small blocks, a defined center and edges, and connections to surrounding development.

Intent:

- Provide streetscape features such as sidewalks, street trees, and lighting
- Allow neighborhood-scale commercial or mixed use centers at key intersections within neighborhoods

Primary uses: Multi-family residential Single-family residential attached (townhomes) and detached (small-lot)

Secondary uses: Institutional (neighborhood scale)

There is a designated community activity center at the intersection of Dickinson Avenue and South Memorial Drive. These centers are intended to provide 50,000 - 250,000 square feet of commercial space serving an area of approximately three miles.

Thoroughfare/Traffic Report Summary (PWD- Engineering Division):

Since staff does not anticipate any new construction at the site and both zoning districts have similar uses, a traffic volume report was not generated.

History/Background:

In 1969, the property was zoned to its current zoning.

Present Land Use:

One (1) warehouse

Water/Sewer:

Water and sanitary sewer are available.

Historic Sites:

There are no known effects on historic sites.

Environmental Conditions/Constraints:

There are no known environmental conditions/constraints.

Surrounding Land Uses and Zoning:

North: CDF - One (1) warehouse South: CDF - Aesthetic Signs East: CDF - Two (2) vacant lots West: CDF - One (1) vacant lot (under common ownership of applicant)

Density Estimates:

Currently, there is a vacant warehouse (32,500+/- square feet) located on the property. Staff does not anticipate new construction.

Under the current zoning (CDF), possible uses are warehouse space for commercial products (formerly for carpet/textiles).

Under the proposed zoning (CH), staff would anticipate warehouse and storage of residential items.

Fiscal Note: No cost to the City.

Recommendation: In staff's opinion, the request is <u>in compliance</u> with <u>Horizons 2026: Greenville's</u> <u>Community Plan</u> and the Future Land Use and Character Map.

<u>"In compliance</u> with the comprehensive plan" should be construed as meaning the requested zoning is (i) either specifically recommended in the text of the Horizons Plan (or addendum to the plan) or is predominantly or completely surrounded by the same or compatible and desirable zoning and (ii) promotes the desired urban form. The requested district is considered desirable and in the public interest, and staff recommends approval of the requested rezoning.

The Planning and Zoning Commission voted unanimously to approve the request at its March 20, 2018 meeting.

If the City Council determines to approve the zoning map amendment, a motion to adopt the attached zoning map amendment ordinance will accomplish this. The ordinance includes the statutorily required statement describing whether the action taken is consistent with the comprehensive plan and explaining why Council considers the action taken to be reasonable and in the public interest.

If City Council determines to deny the zoning map amendment, in order to comply with this statutory requirement, it is recommended that the motion be as follows:

Motion to deny the request to rezone and to make a finding and determination that the rezoning request is inconsistent with the adopted comprehensive plan including, but not limited to, Policy 1.1.1 guide development with the Future Land Use and Character Map and Policy 1.1.6 guide development using the Tiered Growth Approach, and further that the denial of the rezoning request is reasonable and in the public interest due to the rezoning request does not promote, in addition to the furtherance of other goals and objectives, the safety and general welfare of the community because the requested zoning is not consistent with the recommended Future Land Use and Character designation.

Note: In addition to the other criteria, the Planning and Zoning Commission and City Council shall consider the entire range of permitted and special uses for the

existing and proposed zoning districts as listed under Title 9, Chapter 4, Article D of the Greenville City Code.

Viewing Attachments Requires Adobe Acrobat. Click here to download.

Attachments / click to download

- Attachments
- □ Ordinance Alice C Glennon 1077094
- Minutes Alice C Glennon 1077007

ORDINANCE NO. 18-AN ORDINANCE OF THE CITY COUNCIL OF THE CITY OF GREENVILLE REZONING TERRITORY LOCATED WITHIN THE PLANNING AND ZONING JURISDICTION OF THE CITY OF GREENVILLE, NORTH CAROLINA

WHEREAS, the City Council of the City of Greenville, North Carolina, in accordance with Article 19, Chapter 160A, of the General Statutes of North Carolina, caused a public notice to be given and published once a week for two successive weeks in <u>The Daily Reflector</u> setting forth that the City Council would, on the 12th day of April, 2018, at 6:00 p.m., in the Council Chambers of City Hall in the City of Greenville, NC, conduct a public hearing on the adoption of an ordinance rezoning the following described territory;

WHEREAS, the City Council has been informed of and has considered all of the permitted and special uses of the districts under consideration;

WHEREAS, in accordance with the provisions of North Carolina General Statute 160A-383, the City Council does hereby find and determine that the adoption of the ordinance zoning the following described property is consistent with the adopted comprehensive plan and other officially adopted plans that are applicable and that the adoption of the ordinance zoning the following described property is reasonable and in the public interest due to its consistency with the comprehensive plan and other officially adopted plans that are applicable and, as a result, its furtherance of the goals and objectives of the comprehensive plan and other officially adopted plans that are applicable;

WHEREAS, as a further description as to why the action taken is consistent with the comprehensive plan and other officially adopted plans that are applicable in compliance with the provisions of North Carolina General Statute 160A-383, the City Council of the City of Greenville does hereby find and determine that the adoption of this ordinance is consistent with provisions of the comprehensive plan including, but not limited to, Policy 1.1.1 guide development with the Future Land Use and Character Map and Policy 1.1.6 guide development using the Tiered Growth Approach; and

WHEREAS, as a further explanation as to why the action taken is reasonable and in the public interest in compliance with the provisions of North Carolina General Statute 160A-383, the City Council of the City of Greenville does hereby find and determine that the adoption of this ordinance will, in addition to the furtherance of other goals and objectives, promote the safety and general welfare of the community because the requested zoning is consistent with the recommended Future Land Use and Character designation and is located in a Primary Service Area;

THE CITY COUNCIL OF THE CITY OF GREENVILLE, NORTH CAROLINA, DOES HEREBY ORDAIN:

<u>Section 1.</u> That the following described territory is rezoned from CDF (Downtown Commercial Fringe) to CH (Heavy Commercial).

TO WIT: Alice C. Glennon

LOCATION: Located along Hooker Road between May and Ione Streets.

DESCRIPTION: LYING AND BEING IN THE CITY OF GREENVILLE, PITT COUNTY, NORTH CAROLINA AND BEING LOCATED ON THE WEST SIDE OF HOOKER ROAD AND ON THE NORTH SIDE OF IONE STREET AND BEING MORE PARTICULARLY DESCRIBED AS FOLLOWS:

BEGINING AT A POINT IN THE NORTHERN RIGHT-OF-WAY OF IONE STREET, SAID POINT LYING S $87^{\circ}39'43''$ E 1,587.73 FEET FROM N.C.G.S.M. "SCOTT" HAVING NAD 83 GRID COORDINATES N (Y) = 676,496.55 FT. (GRID) E (X) = 2,476,438.36 FT. (GRID), THENCE N 10°36'20'' W 208.71 FEET TO A POINT; THENCE N 75°43'23'' E 188.71 FEET TO A POINT; THENCE S 14°41'59'' E 209.31 FEET TO A POINT; THENCE S 76°00'35'' W 203.63 FEET TO THE POINT AND PLACE OF BEGINNING CONTAINING 0.94+/- ACRES MORE OR LESS.

<u>Section 2.</u> That the Director of Community Development is directed to amend the zoning map of the City of Greenville in accordance with this ordinance.

Section 3. That all ordinances and clauses of ordinances in conflict with this ordinance are hereby repealed.

Section 4. That this ordinance shall become effective upon its adoption.

ADOPTED this 12th day of April, 2018.

P. J. Connelly, Mayor

ATTEST:

Carol L. Barwick, City Clerk

1077094

Excerpt from the DRAFT Planning & Zoning Commission Minutes (03/20/2018)

ORDINANCE REQUESTED BY ALICE C. GLENNON TO REZONE 0.94+/- ACRES LOCATED ALONG HOOKER ROAD BETWEEN MAY AND IONE STREETS FROM CDF (DOWNTOWN COMMERCIAL FRINGE) TO CH (HEAVY COMMERCIAL - APPROVED

Ms. Gooby delineated the property. Currently, there is a warehouse located on the property. The general area is mainly commercial and industrial uses with residential to the south. Since the request involves commercial districts, an increase in traffic is not anticipated. The proposed zoning district doesn't allow residential but does allow some uses in excess of the current zoning. The Future Land Use and Character Plan Map recommends mixed use, high intensity at the intersection of Dickinson Avenue and Hooker Road, transitioning to mixed use along Hooker Road between May Street and the Tucker Circle Subdivision. In staff's opinion, the request is in compliance with <u>Horizons 2026</u>: <u>Greenville's Community Plan</u> and the Future Land Use and Character Plan Map.

Chairman King opened the public hearing.

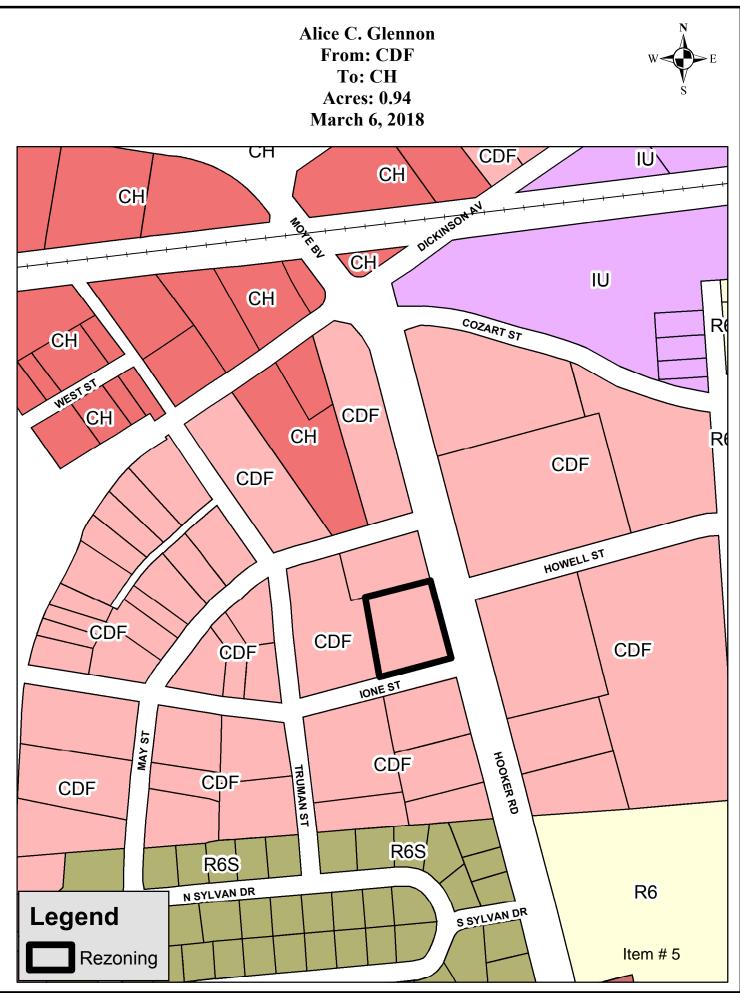
Mr. Will Hilliard, The East Group, representative for the applicant, spoke in favor of the request.

No one spoke in opposition.

Chairman King closed the public hearing and opened for board discussion.

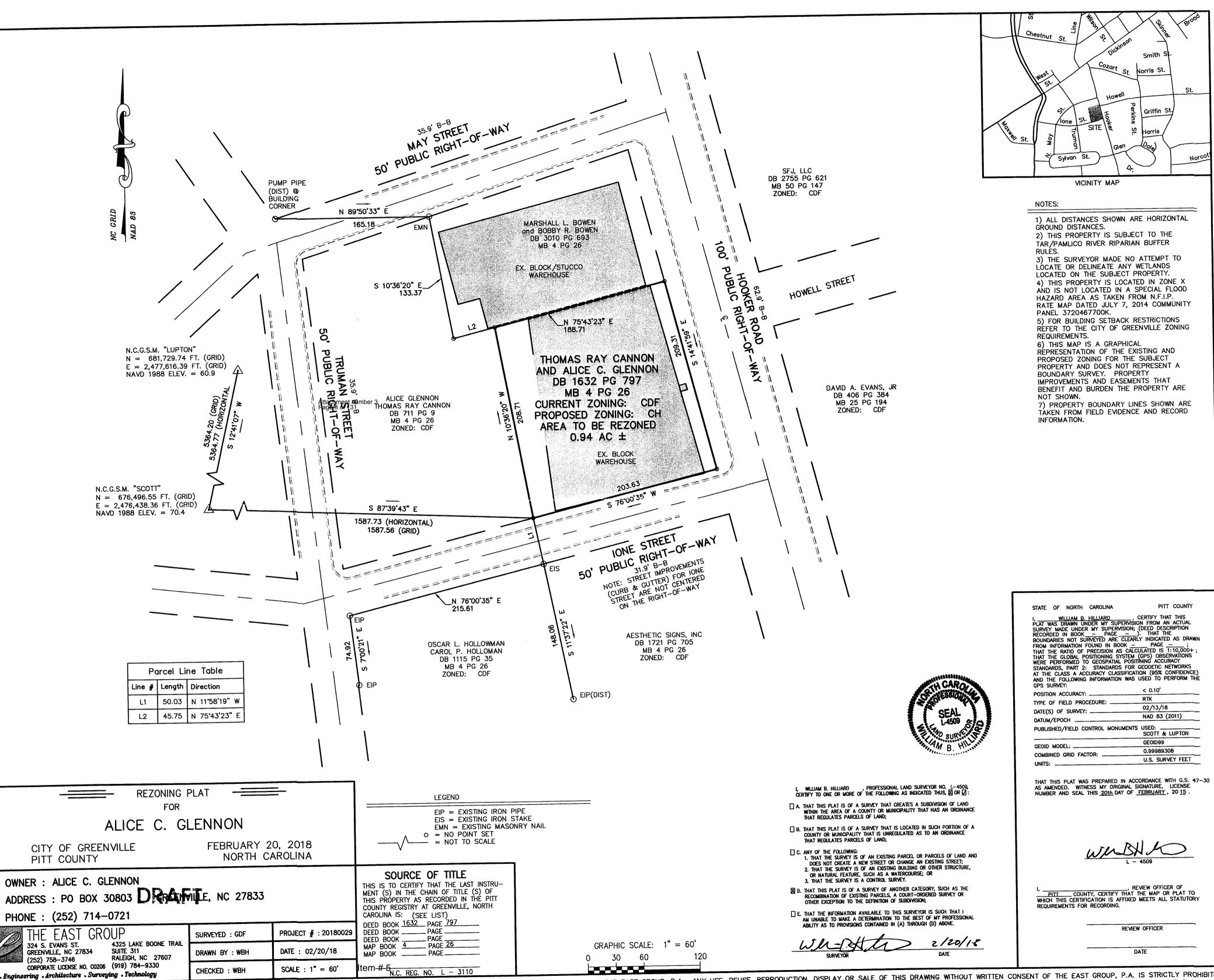
Motion made by Mr. Wilson, seconded by Ms. Reid, to recommend approval of the proposed amendment to advise that it is consistent with the Comprehensive Plan and to adopt the staff report which addresses plan consistency and other matters. Motion passed unanimously.

Attachment number 3 Page 1 of 13



Attachment number 3 Page 2 of 13

Alice C. Glennon From: CDF E To: CH Acres: 0.94 March 6, 2018 030 10 MOTEBU PERKINS ST COZART ST HOWELL ST -----A IONE ST 6 HOOKER RD MAY GLENDALEDR -N SYLVAN DR S SYLVAN DR Legend Rezoning Item # 5



PLAT WAS DRAWN UNDER MY SUF SURVEY MADE UNDER MY SUFFRY RECORDED IN BOOK — PAGE BOUNDARIES NOT SURVEYED ARE FROM INFORMATION FOUND IN BO THAT THE GLOBAL POSITIONING S' WERE PERFORMED TO GEOSPATIAL STANDARDS, PART 2: STANDARDS AT THE CLASS A ACCURACY CLAS AND THE FOLLOWING INFORMATION GPS SURVEY: POSITION ACCURACY:	ASION; (DEED DESCRIPTION -). THAT THE CLEARLY INDICATED AS DRAWN OK - PAGE - ; S CALCULATED IS 1:10,000+; YSTEM (GPS) OBSERVATIONS POSITINING ACCURACY S FOR GEODETIC NETWORKS ISIFICATION (95% CONFIDENCE) WAS USED TO PERFORM THE < 0.10'
DATE(S) OF SURVEY:	
DATUM/EPOCH	NAD 83 (2011)
PUBLISHED/FIELD CONTROL MONU	
GEOID MODEL:	GEOID99
GEOID MODEL:	0.99989308

	EXISTING ZONING
CDF (DOWNTOWN COMMERCIAL FRINGE) - PERMITTED USES
(1) General	
а	Accessory use or building
b	Internal service facilities
C	On-premise signs per Article N
е	. Temporary uses; of listed district uses
f	Retail sales; incidental
g	Incidental assembly of products sold at retail or wholesale as an accessory to
	principal uses
(2) Residential	
a	Single-family dwelling
	Two-family attached dwelling (duplex)
	Multi-family development per Article I
	Family care homes (see also 9-4-103)
	Room renting
(3) Home Occupations - Nor	
(4) Governmental	
b	
	City of Greenville municipal government building or use (see also section 9-4-103)
C	County or state government building or use not otherwise listed; excluding
	outside storage and major or minor repair
	Federal government building or use
	Liquor store, state ABC
5) Agricultural/Mining	
	Farming; agricultural, horticulture, forestry (see also section 9-4-103)
ŭ	Beekeeping; minor use (see also section 9-4-103)
(6) Recreational/Entertainm	
f	Public park or recreational facility
g	Private noncommercial park or recreational facility
-	Theater; movie or drama, indoor only
(7) Office/Financial/Medical	
	Office; professional and business, not otherwise listed
	Office; customer service, not otherwise listed, including accessory service
	delivery vehicle parking and indoor storage
d	
	Medical, dental, ophthalmology or similar clinic, not otherwise listed
e (8) Services	
	Funeral home
C	
e	Barber or beauty salon Manicura, padicura or facial salon
	Manicure, pedicure or facial salon
g	
	School; elementary (see also section 9-4-103)
i.	School; nursery and kindergarten (see also section 9-4-103)
	Business or trade school
n	Auditorium

 c. Lurch or place of worship (see also section 9-4-103) p. Library q. Museum r. Art gallery S. Hotel, motel bed and breakfast inn; limited stay lodging (see also residential quarters for resident manager, supervisor or caretaker and section 9-4-103) u. Art studio including art and supply sales v. Photography studio including photo and supply sales v. Photography studio including photo and supply sales a. Art studio including art and supply sales w. Recording studio a. Catering service including food preparation (see also restaurant; conventional and fast food) kk. Launderette; household users II. Dry cleaners; household users Commercial laundries; linen supply co. Colothes alteration or shoe repair shop p. Automobile wash (9) Repair d. Upholsterer; furniture f. Appliance; household and office equipment repair g. Jewelry, watch, eyewear or other personal item repair (10) Retail Trade e. Convenience store (see also gasoline sales) f. Office and school supply, equipment sales g. Fish market; excluding processing or packing h. Restaurant; torventional k. Restaurant; tordentional k. Restaurant; store Appliance; household use, sales and accessory repair, excluding outside storage p. Furniture and home furnishing sales not atterwise listed q. Floor covering, carpet and wall covering sales g. Floor or usic store; new stand v. Video or music store; news stand v. Video or music store; news stand v. Video or music store; neords, tape, Co and the like sales g. Floristmas tree sales lot; themorary only (see also section 9.4-103) (11) Wholesale/Rental/Vehicle-Mobile Home Trade c. Rental of clothes and accessories; formal wear, and the like 		
q. Museum r. Art galery s. Hotel, motel bed and breakfast inn; limited stay lodging (see also residential guarters for resident manager, supervisor or caretaker and section 9-4-103) u. Art studio including art and supply sales w. Photography studio including photo and supply sales w. Photography studio including graphic art, maps, newspapers, magazines and books aa. Catering service including food preparation (see also restaurant; conventional and fast food) kk. Launderette; household users II. Dry cleaners; household users II. Dry cleaners; household users mm. Commercial laundries; linen supply oo. Clothes alteration or shoe repair shop p. Automobile wash (9) Repair Upholsterer; furniture f. Appliance; household and office equipment repair (10) Retail Trade Miscellaneous retail sales; non-durable goods, not otherwise listed d. Pharmacy e. Convenience store (see also gasoline sales) f. Office and school supply, equipment sales g. Fish market; excluding processing or packing h. Restaurant; fast food		Church or place of worship (see also section 9-4-103)
r. Art gallery S. Hotel, motel bed and breakfast inn; limited stay lodging (see also residential quarters for resident manager, supervisor or caretaker and section 9-4-103) u. Art studio including art and supply sales V. Photography studio including photo and supply sales W. Recording studio Z. Printing or publishing service including graphic art, maps, newspapers, magazines and books aa. Catering service including food preparation (see also restaurant; conventional and fast food) kk. Launderette; household users II. Dry cleaners; household users II. Dry cleaners; household users II. Dry cleaners; household users (Appliance; household and office equipment repair g. Jewelry, watch, eyewear or other personal item repair (10) Retail Trade Amtext, excluding processing or packing h. Restaurant; conventional I. Restaurant; fast food I. Electronic; stere, radio, computer, TV, etc sales and accessory repair Appliance; household use, sales and accessory repair, excluding outside storage Appliance; nousehold use, sales and accessory repair, excluding outside storage Appliance; commercial use, sales and accessory repair, excluding outside storage Appliance; commercial use, sales and accessory repair, excluding outside storage Appliance; nousehold use, sales and accessory repair, excluding outside storage Appliance; commercial use, sales and accessory repair, excluding outside storage Appliance; commercial use, sales and accessory repair, excluding outside storage Appliance; commercial use, sales and accessory repair, excluding outside storage Appliance; commercial use, sales and accessory repair, excluding outside storage Appliance; commercial use, sales and accessory repair, excluding outside storage Appliance; commercial use, sales and accessory repair, excluding outside storage Appliance; nousehold use, sales and accessory repair, excluding outside storage Appliance; commercial use, sales and accessory repair, excluding outside storage Appliance; nousehold use, sales and accessory repair, excluding outside		
 si Hotel, motel bed and breakfast inn; limited stay lodging (see also residential quarters for resident manager, supervisor or caretaker and section 9-4-103) u. Art studio including art and supply sales v. Photography studio including photo and supply sales w. Recording studio z. Printing or publishing service including graphic art, maps, newspapers, magazines and books aa. Catering service including food preparation (see also restaurant; conventional and fast food) kk. Launderette; household users III. Dry cleaners; household users Ommercial laundries; linen supply Oc. Clothes alteration or shoe repair shop pp. Automobile wash (9) Repair d. Upholsterer; furniture f. Appliance; household and office equipment repair g. Jewelry, watch, eyewear or other personal item repair (10) Retail Trade e. Convenience store (see also gasoline sales) f. Office and school supply, equipment sales g. Fish market; excluding processing or packing h. Restaurant; fast food Letertonic; stered, radio, computer, TV, etc sales and accessory repair m. Appliance; household use, sales and accessory repair, excluding outside storage p. Furniture and home furnishing sales not otherwise listed d. Piblance; commercial use, sales and accessory repair, excluding outside storage p. Furniture and home furnishing sales and accessory repair, excluding outside storage p. Furniture and home furnishing sales not otherwise listed d. Piblance; household use, sales and accessory repair, excluding outside storage p. Furniture and home furnishing sales not otherwise listed d. Piblance; news stand v. Video or musis store; records, tape, CD and the like sales w.	· · ·	
Hotel, motel bed and breakfast inn; limited stay lodging (see also residential quarters for resident manager, supervisor or caretaker and section 9-4-103) u. Art studio including art and supply sales v. Photography studio including photo and supply sales w. Recording studio z. Printing or publishing service including graphic art, maps, newspapers, magazines and books aa. catering service including food preparation (see also restaurant; conventional and fast food) k.k. Launderette; household users II. Dry cleaners; household users mm. Contreation or shoe repair shop oo. Clothes alteration or shoe repair shop pp. Automobile wash (9) Repair . d. Upholsterer; furniture f. Appliance; household and office equipment repair g. Jewelry, watch, eyewear or other personal item repair (10) Retail Trade . d. Upholsterer; furniture e. Convenience store (see also gasoline sales) f. Grifice and school supply, equipment sales g. jewelry, watch, eyewear or other personal item repair f. Restaurant; conventitonal d. <		Art gallery
quarters for resident manager, supervisor or caretaker and section 9-4-103) u. Art studio including art and supply sales v. Photography studio including photo and supply sales w. Recording studio z. Printing or publishing service including graphic art, maps, newspapers, magazines and books aa. Catering service including food preparation (see also restaurant; conventional and fast food) kk. Launderette; household users III. Dry cleaners; household users Op, cleaners; household users commercial laundries; linen supply oo. Clothes alteration or shoe repair shop p. Automobile wash (9) Repair d. Upholsterer; furniture f. Appliance; household and office equipment repair g. Jewelry, watch, eyewear or other personal item repair (10) Retail Trade e. Convenience store (see also gasoline sales) f. Office and school supply, equipment sales g. Fish market; excluding processing or packing h. Restaurant; conventional i. Restaurant; corventional i. Restaurant; fast food l. Electronic; stereo, radio, computer, TV, etc sales and accessory repair m. Appliance; commercial use, sales and accessory repair, excluding outside storage<	S.	
 u. Art studio including art and supply sales v. Photography studio including photo and supply sales w. Recording studio 2. Printing or publishing service including graphic art, maps, newspapers, magazines and books aa. Catering service including food preparation (see also restaurant; conventional and fast food) kk. launderette; household users li. Dry cleaners; household users commercial laundries; linen supply oo. Clothes alteration or shoe repair shop pp. Automobile wash (9) Repair d. Upholsterer; furniture f. Appliance; household and office equipment repair g. Jewelry, watch, eyewear or other personal item repair (10) Retail Trade d. Viscellaneous retail sales; non-durable goods, not otherwise listed d. Pharmacy e. Convenience store (see also gasoline sales) f. Office and school supply, equipment sales g. Fish market; excluding processing or packing h. Restaurant; fast food L. Electronic; stereo, radio, computer, TV, etc sales and accessory repair m. Appliance; household use, sales and accessory repair, excluding outside storage p. Furniture and home furnishing sales not otherwise listed q. Floor covering, carpet and wall covering sales f. Appliance; commercial use, sales and accessory repair, excluding outside storage p. Furniture and home furnishing sales not otherwise listed q. Floor covering, carpet and wall covering sales g. Book or card store, news stand v. Video or music store; records, tape, CD and the like sales w. Florist x. Sporting goods sales and accessory repair) e. Christmas tree sales lot; temporary only (see also section 9-4-103) (11) Wholesale/Rentl/Vehi		
 Photography studio including photo and supply sales Recording studio Printing or publishing service including graphic art, maps, newspapers, magazines and books Catering service including food preparation (see also restaurant; conventional and baoks Launderette; household users Dry cleaners; household users Dry cleaners; household users Dry cleaners; household users Dry cleaners; household users Automobile wash Qommercial laundries; linen supply Contex alteration or shoe repair shop pp. Automobile wash Upholsterer; furniture f. Appliance; household and office equipment repair g. Jewelry, watch, eyewear or other personal item repair g. Jewelry, watch, eyewear or other personal item repair g. Jewelry, watch, eyewear or other personal item repair f. Appliance; household supply, equipment sales f. Office and school supply, equipment sales g. Fish market; excluding processing or packing h. Restaurant; fast food l. Electronic; stereo, radio, computer, TV, etc sales and accessory repair Appliance; household use, sales and accessory repair, excluding outside storage p. Furniture and home furnishing sales not otherwise listed g. Flor oravering, carpet and wall covering sales r. Antique sales, excluding vehicles g. Book or card store, news stand v. Video or music store; records, tape, CD and the like sales w. Floristt x. Sporting goods sales and rental shop<!--</td--><td></td><td></td>		
 w. Recording studio 2. Printing or publishing service including graphic art, maps, newspapers, magazines and books aa. (Catering service including food preparation (see also restaurant; conventional and fast food) kk. Launderette; household users II. Dry cleaners; household users mm. Commercial laundries; linen supply oo. Clothes alteration or shoe repair shop pp. Automobile wash (9) Repair d. Upholsterer; furniture f. Appliance; household and office equipment repair g. Jewelry, watch, eyewear or other personal item repair g. Jewelry, watch, eyewear or other personal item repair e. Convenience store (see also gasoline sales) f. Office and school supply, equipment sales g. Fish market; excluding processing or packing h. Restaurant; conventional i. Restaurant; fast food I. Electronic; stereo, radio, computer, TV, etc sales and accessory repair m. Appliance; household use, sales and accessory repair, excluding outside storage n. Appliance; commercial use, sales and accessory repair, excluding outside storage p. Furniture and home furnishing sales not otherwise listed q. Floor covering, carpet and wall covering sales r. Antique sales, excluding vehicles s. Book or card store, news stand v. Video or music store; records, tape, CD and the like sales w. Florist x. Sporting goods sales and rental shop y. Auto part sales (see also major and minor repair) ee. Christmas tree sales lot; temporary only (see also section 9-4-103) (11) Wholesale/Rental/Vehicle-Mobile Home Trade 		
 z. Printing or publishing service including graphic art, maps, newspapers, magazines and books aa. Catering service including food preparation (see also restaurant; conventional and fast food) kk. Launderette; household users II. Dry cleaners; household users Commercial laundries; linen supply oo. Clothes alteration or shoe repair shop pp. Automobile wash (9) Repair Upholsterer; furniture f. Appliance; household and office equipment repair g. Jewelry, watch, eyewear or other personal item repair (10) Retail Trade Miscellaneous retail sales; non-durable goods, not otherwise listed d. Pharmacy e. Convenience store (see also gasoline sales) f. Office and school supply, equipment sales g. Fish market; excluding processing or packing h. Restaurant; conventional i. Restaurant; conventional i. Restaurant; fast food Lectronic; stereo, radio, computer, TV, etc sales and accessory repair m. Appliance; household use, sales and accessory repair, excluding outside storage p. Furniture and home furnishing sales not otherwise listed q. Floor covering, carpet and wall covering sales r. Antique sales, excluding vehicles s. Book or card store; news stand v. Video or music store; records, tape, CD and the like sales w. Florist x. Sporting goods sales and recessories; formal war, and the like 		
and books aaa Catering service including food preparation (see also restaurant; conventional and fast food) kk. Launderette; household users ll. Dry cleaners; household users mm. Commercial laundries; linen supply oo. Clothes alteration or shoe repair shop pp. Automobile wash (9) Repair d. Upholsterer; furniture f. Appliance; household and office equipment repair (10) Retail Trade Jewelry, watch, eyewear or other personal item repair (10) Retail Trade Amiscellaneous retail sales; non-durable goods, not otherwise listed d. Pharmacy e. Convenience store (see also gasoline sales) f. Office and school supply, equipment sales g. Fish market; excluding processing or packing h. Restaurant; fost food l. Electronic; stereo, radio, computer, TV, etc sales and accessory repair m. Appliance; household use, sales and accessory repair, excluding outside storage n. Appliance; commercial use, sales and accessory repair, excluding outside storage p. Furniture and home furnishing sales not otherwise listed f. Floor covering, carpet and wall covering sales f. Antique sales, excluding vehicles s. Book or card store, news stand v. Video or music store; records, tape, CD and the like sales w. Florist Sporting goods sales and rental shop y. Auto part sales (see also major and minor repair) e. Christmas tree sales lot; temporary only (see also section 9-4-103) (11) Wholesale/Rental/Vehicle-Mobile Home Trade c. Rental of clothes and accessories; formal wear, and the like		
aa. Catering service including food preparation (see also restaurant; conventional and fast food) kk. Launderette; household users mm. Commercial laundries; linen supply oo. Clothes alteration or shoe repair shop pp. Automobile wash (9) Repair d. Upholsterer; furniture f. Appliance; household and office equipment repair g. Jewelry, watch, eyewear or other personal item repair (10) Retail Trade a. Miscellaneous retail sales; non-durable goods, not otherwise listed d. Pharmacy e. Convenience store (see also gasoline sales) f. Office and school supply, equipment sales g. Fish market; excluding processing or packing h. Restaurant; conventional i. Restaurant; fast food l. Electronic; stereo, radio, computer, TV, etc sales and accessory repair m. Appliance; household use, sales and accessory repair, excluding outside storage p. Furniture and home furnishing sales not otherwise listed q. Floor covering, carpet and wall covering sales r. Antique sales, excluding vehicles s. Book or card store, news stand v. Video or music store; records, tape, CD and the like sales w. Florist x. Sporting goods sales and erntal shop y. Auto part sales (see also major and minor repair) y. Auto part sales (see also major and minor repair) y. Auto part sales (see also major and minor repair) y. Auto part sales (see also major and minor repair) y. Auto part sales (see also major and minor repair) y. Auto part sales (see also major and minor repair) y. Auto part sales (see also major and minor repair) y. Auto part sales (see also major and minor repair) y. Auto part sales (see also major and minor repair) k. Sporting goods sales and accessories; formal wear, and the like c. Rental of clothes and accessories; formal wear, and the like	Ζ.	
and fast food) kk. Launderette; household users II. Dry cleaners; household users mm. Commercial laundries; linen supply oo. Clothes alteration or shoe repair shop pp. Automobile wash (9) Repair d. d. Upholsterer; furniture f. Appliance; household and office equipment repair g. Jewelry, watch, eyewear or other personal item repair (10) Retail Trade Miscellaneous retail sales; non-durable goods, not otherwise listed d. Pharmacy e. Convenience store (see also gasoline sales) f. Office and school supply, equipment sales g. Fish market; excluding processing or packing h. Restaurant; conventional i. Restaurant; fast food I. Electronic; stereo, radio, computer, TV, etc sales and accessory repair m. Appliance; household use, sales and accessory repair, excluding outside storage n. Appliance; commercial use, sales and accessory repair, excluding outside storage n. Appliance; cormercial use, sales and accessory repair, excluding outside storage n. Appliance; corphomercial use,		
kk. Launderette; household users II. Dry cleaners; household users mm. Commercial laundries; linen supply oo. Clothes alteration or shoe repair shop pp. Automobile wash (9) Repair Upholsterer; furniture f. Appliance; household and office equipment repair g. Jewelry, watch, eyewear or other personal item repair (10) Retail Trade Miscellaneous retail sales; non-durable goods, not otherwise listed d. Pharmacy e. Convenience store (see also gasoline sales) f. Office and school supply, equipment sales g. Fish market; excluding processing or packing h. Restaurant; conventional i. Restaurant; fast food l. Electronic; stereo, radio, computer, TV, etc sales and accessory repair m. Appliance; commercial use, sales and accessory repair, excluding outside storage n. Appliance; commercial use, sales and accessory repair, excluding outside storage n. Appliance; commercial use, sales and accessory repair, excluding outside storage n. Appliance; commercial use, sales and accessory repair, excluding outside storage p.	aa.	
II. Dry cleaners; household users mm. Commercial laundries; linen supply oo. Clothes alteration or shoe repair shop pp. Automobile wash (9) Repair Upholsterer; furniture f. Appliance; household and office equipment repair g. Jewelry, watch, eyewear or other personal item repair (10) Retail Trade a. Miscellaneous retail sales; non-durable goods, not otherwise listed d. Pharmacy e. Convenience store (see also gasoline sales) f. Office and school supply, equipment sales g. Fish market; excluding processing or packing h. Restaurant; fast food i. Restaurant; fast food i. Restaurant; fast food n. Appliance; household use, sales and accessory repair, excluding outside storage n. Appliance; commercial use, sales and accessory repair, excluding outside storage n. Appliance; commercial use, sales and accessory repair, excluding outside storage n. Appliance; commercial use, sales and accessory repair, excluding outside storage p. Furniture and home furnishing sales not otherwise listed q.		
mm. Commercial laundries; linen supply oo. Clothes alteration or shoe repair shop pp. Automobile wash (9) Repair . d. Upholsterer; furniture f. Appliance; household and office equipment repair g. Jewelry, watch, eyewear or other personal item repair (10) Retail Trade . d. Miscellaneous retail sales; non-durable goods, not otherwise listed d. Pharmacy e. Convenience store (see also gasoline sales) f. Office and school supply, equipment sales g. Fish market; excluding processing or packing h. Restaurant; food i. Restaurant; fast food i. Electronic; stereo, radio, computer, TV, etc sales and accessory repair m. Appliance; household use, sales and accessory repair, excluding outside storage n. Appliance; commercial use, sales and accessory repair, excluding outside storage n. Appliance; commercial use, sales and accessory repair, excluding outside storage n. Appliance; commercial use, sales and accessory repair, excluding outside storage p. Furniture and home furnishing sales not otherwise listed		
oo. Clothes alteration or shoe repair shop pp. Automobile wash (9) Repair		
pp. Automobile wash (9) Repair . (9) Repair . (10) Retail Trade . (10) Retail Trade . (10) Retail Trade . Miscellaneous retail sales; non-durable goods, not otherwise listed . . <		
(9) Repair d. Upholsterer; furniture f. Appliance; household and office equipment repair g. g. Jewelry, watch, eyewear or other personal item repair (10) Retail Trade a. Miscellaneous retail sales; non-durable goods, not otherwise listed d. Pharmacy e. Convenience store (see also gasoline sales) f. Office and school supply, equipment sales g. Fish market; excluding processing or packing h. Restaurant; conventional i. Restaurant; fast food l. Electronic; stereo, radio, computer, TV, etc sales and accessory repair m. Appliance; household use, sales and accessory repair, excluding outside storage n. Appliance; commercial use, sales and accessory repair, excluding outside storage n. Appliance; commercial use, sales and accessory repair, excluding outside storage n. Appliance; commercial use, sales and accessory repair, excluding outside storage n. Appliance; commercial use, sales and accessory repair, excluding outside storage n. Appliance; commercial use, sales and accessory repair, excluding outside storage v. Video or music store; records, tape, CD and the like sales v.		
d. Upholsterer; furniture f. Appliance; household and office equipment repair g. Jewelry, watch, eyewear or other personal item repair (10) Retail Trade		Automobile wash
f. Appliance; household and office equipment repair g. Jewelry, watch, eyewear or other personal item repair (10) Retail Trade . (10) Retail Trade . Miscellaneous retail sales; non-durable goods, not otherwise listed d. Pharmacy e. Convenience store (see also gasoline sales) f. Office and school supply, equipment sales g. Fish market; excluding processing or packing h. Restaurant; conventional i. Restaurant; fast food l. Electronic; stereo, radio, computer, TV, etc sales and accessory repair m. Appliance; household use, sales and accessory repair, excluding outside storage n. Appliance; commercial use, sales and accessory repair, excluding outside storage n. Appliance; commercial use, sales and accessory repair, excluding outside storage p. Furniture and home furnishing sales not otherwise listed q. Floor covering, carpet and wall covering sales r. Antique sales, excluding vehicles s. Book or card store, news stand v. Video or music store; records, tape, CD and the like sales w. Florist		
g. Jewelry, watch, eyewear or other personal item repair (10) Retail Trade a. Miscellaneous retail sales; non-durable goods, not otherwise listed d. Pharmacy e. Convenience store (see also gasoline sales) f. Office and school supply, equipment sales g. Fish market; excluding processing or packing h. Restaurant; conventional i. Restaurant; fast food l. Electronic; stereo, radio, computer, TV, etc sales and accessory repair M. Appliance; household use, sales and accessory repair, excluding outside storage n. Appliance; commercial use, sales and accessory repair, excluding outside storage p. Furniture and home furnishing sales not otherwise listed g. Floor covering, carpet and wall covering sales r. Antique sales, excluding vehicles s. Book or card store, news stand v. Video or music store; records, tape, CD and the like sales w. Florist x. Sporting goods sales and rental shop y. Auto part sales (see also major and minor repair) ee. Christmas tree sales lot; temporary only (see also section 9-4-103) (11) Wholesale/Rental/Vehicle-Mobile Home Trade c. Rental of clothes and accessories; formal wear, and the like		
(10) Retail Trade a. Miscellaneous retail sales; non-durable goods, not otherwise listed d. Pharmacy e. Convenience store (see also gasoline sales) f. Office and school supply, equipment sales g. Fish market; excluding processing or packing h. Restaurant; conventional i. Restaurant; fast food I. Electronic; stereo, radio, computer, TV, etc sales and accessory repair m. Appliance; household use, sales and accessory repair, excluding outside storage n. Appliance; commercial use, sales and accessory repair, excluding outside storage p. Furniture and home furnishing sales not otherwise listed q. Floor covering, carpet and wall covering sales r. Antique sales, excluding vehicles s. Book or card store, news stand v. Video or music store; records, tape, CD and the like sales w. Florist x. Sporting goods sales and rental shop y. Auto part sales (see also major and minor repair) ee. Christmas tree sales lot; temporary only (see also section 9-4-103) (11) Wholesale/Rental/Vehicle-Mobile Home Trade c. Rental of clothes and accessories; formal wear, and the like		
 a. Miscellaneous retail sales; non-durable goods, not otherwise listed d. Pharmacy e. Convenience store (see also gasoline sales) f. Office and school supply, equipment sales g. Fish market; excluding processing or packing h. Restaurant; conventional i. Restaurant; fast food I. Electronic; stereo, radio, computer, TV, etc sales and accessory repair m. Appliance; household use, sales and accessory repair, excluding outside storage n. Appliance; commercial use, sales and accessory repair, excluding outside storage p. Furniture and home furnishing sales not otherwise listed q. Floor covering, carpet and wall covering sales r. Antique sales, excluding vehicles s. Book or card store; news stand v. Video or music store; records, tape, CD and the like sales w. Florist x. Sporting goods sales and rental shop y. Auto part sales (see also major and minor repair) ee. Christmas tree sales lot; temporary only (see also section 9-4-103) 		Jewelry, watch, eyewear or other personal item repair
d. Pharmacy e. Convenience store (see also gasoline sales) f. Office and school supply, equipment sales g. Fish market; excluding processing or packing h. Restaurant; conventional i. Restaurant; fast food l. Electronic; stereo, radio, computer, TV, etc sales and accessory repair m. Appliance; household use, sales and accessory repair, excluding outside storage n. Appliance; commercial use, sales and accessory repair, excluding outside storage p. Furniture and home furnishing sales not otherwise listed q. Floor covering, carpet and wall covering sales r. Antique sales, excluding vehicles s. Book or card store, news stand v. Video or music store; records, tape, CD and the like sales w. Florist x. Sporting goods sales and rental shop y. Auto part sales (see also major and minor repair) ee. Christmas tree sales lot; temporary only (see also section 9-4-103) (11) Wholesale/Rental/Vehicle-Mobile Home Trade c. c. Rental of clothes and accessories; formal wear, and the like		
e. Convenience store (see also gasoline sales) f. Office and school supply, equipment sales g. Fish market; excluding processing or packing h. Restaurant; conventional i. Restaurant; fast food I. Electronic; stereo, radio, computer, TV, etc sales and accessory repair m. Appliance; household use, sales and accessory repair, excluding outside storage n. Appliance; commercial use, sales and accessory repair, excluding outside storage p. Furniture and home furnishing sales not otherwise listed q. Floor covering, carpet and wall covering sales r. Antique sales, excluding vehicles s. Book or card store, news stand v. Video or music store; records, tape, CD and the like sales w. Florist x. Sporting goods sales and rental shop y. Auto part sales (see also major and minor repair) ee. Christmas tree sales lot; temporary only (see also section 9-4-103) (11) Wholesale/Rental/Vehicle-Mobile Home Trade c. Rental of clothes and accessories; formal wear, and the like		
f. Office and school supply, equipment sales g. Fish market; excluding processing or packing h. Restaurant; conventional i. Restaurant; fast food l. Electronic; stereo, radio, computer, TV, etc sales and accessory repair m. Appliance; household use, sales and accessory repair, excluding outside storage n. Appliance; commercial use, sales and accessory repair, excluding outside storage p. Furniture and home furnishing sales not otherwise listed q. Floor covering, carpet and wall covering sales r. Antique sales, excluding vehicles s. Book or card store, news stand v. Video or music store; records, tape, CD and the like sales w. Florist x. Sporting goods sales and rental shop y. Auto part sales (see also major and minor repair) ee. Christmas tree sales lot; temporary only (see also section 9-4-103) (11) Wholesale/Rental/Vehicle-Mobile Home Trade c. Rental of clothes and accessories; formal wear, and the like		· · ·
g. Fish market; excluding processing or packing h. Restaurant; conventional i. Restaurant; fast food l. Electronic; stereo, radio, computer, TV, etc sales and accessory repair m. Appliance; household use, sales and accessory repair, excluding outside storage n. Appliance; commercial use, sales and accessory repair, excluding outside storage p. Furniture and home furnishing sales not otherwise listed q. Floor covering, carpet and wall covering sales r. Antique sales, excluding vehicles s. Book or card store, news stand v. Video or music store; records, tape, CD and the like sales w. Florist x. Sporting goods sales and rental shop y. Auto part sales (see also major and minor repair) ee. Christmas tree sales lot; temporary only (see also section 9-4-103) (11) Wholesale/Rental/Vehicle-Mobile Home Trade c. Rental of clothes and accessories; formal wear, and the like		
 h. Restaurant; conventional Restaurant; fast food Restaurant; fast food Electronic; stereo, radio, computer, TV, etc sales and accessory repair Appliance; household use, sales and accessory repair, excluding outside storage Appliance; commercial use, sales and accessory repair, excluding outside storage Furniture and home furnishing sales not otherwise listed Floor covering, carpet and wall covering sales Antique sales, excluding vehicles Book or card store, news stand Video or music store; records, tape, CD and the like sales Florist Sporting goods sales and rental shop Auto part sales (see also major and minor repair) Christmas tree sales lot; temporary only (see also section 9-4-103) 		
 i. Restaurant; fast food i. Electronic; stereo, radio, computer, TV, etc sales and accessory repair M. Appliance; household use, sales and accessory repair, excluding outside storage n. Appliance; commercial use, sales and accessory repair, excluding outside storage p. Furniture and home furnishing sales not otherwise listed q. Floor covering, carpet and wall covering sales r. Antique sales, excluding vehicles s. Book or card store, news stand v. Video or music store; records, tape, CD and the like sales w. Florist x. Sporting goods sales and rental shop y. Auto part sales (see also major and minor repair) ee. Christmas tree sales lot; temporary only (see also section 9-4-103) (11) Wholesale/Rental/Vehicle-Mobile Home Trade c. Rental of clothes and accessories; formal wear, and the like 	•	
I. Electronic; stereo, radio, computer, TV, etc sales and accessory repair m. Appliance; household use, sales and accessory repair, excluding outside storage n. Appliance; commercial use, sales and accessory repair, excluding outside storage p. Furniture and home furnishing sales not otherwise listed q. Floor covering, carpet and wall covering sales r. Antique sales, excluding vehicles s. Book or card store, news stand v. Video or music store; records, tape, CD and the like sales w. Florist x. Sporting goods sales and rental shop y. Auto part sales (see also major and minor repair) ee. Christmas tree sales lot; temporary only (see also section 9-4-103) (11) Wholesale/Rental/VeHicle-Mobile Home Trade c. c. Rental of clothes and accessories; formal wear, and the like		
 m. Appliance; household use, sales and accessory repair, excluding outside storage n. Appliance; commercial use, sales and accessory repair, excluding outside storage p. Furniture and home furnishing sales not otherwise listed q. Floor covering, carpet and wall covering sales r. Antique sales, excluding vehicles s. Book or card store, news stand v. Video or music store; records, tape, CD and the like sales w. Florist x. Sporting goods sales and rental shop y. Auto part sales (see also major and minor repair) ee. Christmas tree sales lot; temporary only (see also section 9-4-103) (11) Wholesale/Rental/Vehicle-Mobile Home Trade c. Rental of clothes and accessories; formal wear, and the like 		
Appliance; household use, sales and accessory repair, excluding outside storage n. Appliance; commercial use, sales and accessory repair, excluding outside storage p. Furniture and home furnishing sales not otherwise listed q. Floor covering, carpet and wall covering sales r. Antique sales, excluding vehicles Book or card store, news stand Video or music store; records, tape, CD and the like sales w. Florist Sporting goods sales and rental shop Y. y. Auto part sales (see also major and minor repair) ee. Christmas tree sales lot; temporary only (see also section 9-4-103) (11) Wholesale/Rental/Vehicle-Mobile Home Trade c. c. Rental of clothes and accessories; formal wear, and the like		Electronic; stereo, radio, computer, TV, etc sales and accessory repair
n. Appliance; commercial use, sales and accessory repair, excluding outside storage p. Furniture and home furnishing sales not otherwise listed q. Floor covering, carpet and wall covering sales r. Antique sales, excluding vehicles s. Book or card store, news stand v. Video or music store; records, tape, CD and the like sales w. Florist x. Sporting goods sales and rental shop y. Auto part sales (see also major and minor repair) ee. Christmas tree sales lot; temporary only (see also section 9-4-103) (11) Wholesale/Rental/Vehicle-Mobile Home Trade c. Rental of clothes and accessories; formal wear, and the like	m.	
Appliance; commercial use, sales and accessory repair, excluding outside storagep.Furniture and home furnishing sales not otherwise listedq.Floor covering, carpet and wall covering salesr.Antique sales, excluding vehicless.Book or card store, news standv.Video or music store; records, tape, CD and the like salesw.Floristx.Sporting goods sales and rental shopy.Auto part sales (see also major and minor repair)ee.Christmas tree sales lot; temporary only (see also section 9-4-103)(11) Wholesale/Rental/Vehicle-Mobile Home Tradec.c.Rental of clothes and accessories; formal wear, and the like		Appliance; nousehold use, sales and accessory repair, excluding outside storage
 p. Furniture and home furnishing sales not otherwise listed q. Floor covering, carpet and wall covering sales r. Antique sales, excluding vehicles s. Book or card store, news stand v. Video or music store; records, tape, CD and the like sales w. Florist x. Sporting goods sales and rental shop y. Auto part sales (see also major and minor repair) ee. Christmas tree sales lot; temporary only (see also section 9-4-103) (11) Wholesale/Rental/Vehicle-Mobile Home Trade c. Rental of clothes and accessories; formal wear, and the like 	n.	
q. Floor covering, carpet and wall covering sales r. Antique sales, excluding vehicles s. Book or card store, news stand v. Video or music store; records, tape, CD and the like sales w. Florist x. Sporting goods sales and rental shop y. Auto part sales (see also major and minor repair) ee. Christmas tree sales lot; temporary only (see also section 9-4-103) (11) Wholesale/Rental/Vehicle-Mobile Home Trade c. c. Rental of clothes and accessories; formal wear, and the like		
r. Antique sales, excluding vehicles s. Book or card store, news stand v. Video or music store; records, tape, CD and the like sales w. Florist x. Sporting goods sales and rental shop y. Auto part sales (see also major and minor repair) ee. Christmas tree sales lot; temporary only (see also section 9-4-103) (11) Wholesale/Rental/Vehicle-Mobile Home Trade c. Rental of clothes and accessories; formal wear, and the like	· · ·	
 s. Book or card store, news stand v. Video or music store; records, tape, CD and the like sales w. Florist x. Sporting goods sales and rental shop y. Auto part sales (see also major and minor repair) ee. Christmas tree sales lot; temporary only (see also section 9-4-103) (11) Wholesale/Rental/Vehicle-Mobile Home Trade c. Rental of clothes and accessories; formal wear, and the like 		
 v. Video or music store; records, tape, CD and the like sales w. Florist x. Sporting goods sales and rental shop y. Auto part sales (see also major and minor repair) ee. Christmas tree sales lot; temporary only (see also section 9-4-103) (11) Wholesale/Rental/Vehicle-Mobile Home Trade c. Rental of clothes and accessories; formal wear, and the like 		
 w. Florist x. Sporting goods sales and rental shop y. Auto part sales (see also major and minor repair) ee. Christmas tree sales lot; temporary only (see also section 9-4-103) (11) Wholesale/Rental/Vehicle-Mobile Home Trade c. Rental of clothes and accessories; formal wear, and the like 		
 x. Sporting goods sales and rental shop y. Auto part sales (see also major and minor repair) ee. Christmas tree sales lot; temporary only (see also section 9-4-103) (11) Wholesale/Rental/Vehicle-Mobile Home Trade c. Rental of clothes and accessories; formal wear, and the like 		
y. Auto part sales (see also major and minor repair) ee. Christmas tree sales lot; temporary only (see also section 9-4-103) (11) Wholesale/Rental/Vehicle-Mobile Home Trade c. Rental of clothes and accessories; formal wear, and the like		
ee. Christmas tree sales lot; temporary only (see also section 9-4-103) (11) Wholesale/Rental/Vehicle-Mobile Home Trade c. Rental of clothes and accessories; formal wear, and the like		
(11) Wholesale/Rental/Vehicle-Mobile Home Trade c. Rental of clothes and accessories; formal wear, and the like		
c. Rental of clothes and accessories; formal wear, and the like		
Item # 5		
	<u> </u>	Item # 5

d.	Rental of automobiles, noncommercial trucks or trailers, recreational vehicles,
	motorcycles and boats
f.	Automobiles, truck, recreational vehicle, motorcycles and boats sales and
	services (see also major and minor repair)
(12) Construction	
a.	Licensed contractor; general electrical, plumbing, mechanical, etc excluding
	outside storage
C.	Construction office; temporary, including modular office (see also section 9-4-
	103)
e.	Building supply; lumber and materials sales, plumbing and/or electrical supply
	excluding outdoor sales
f.	Hardware store
(13) Transportation	
	Bus station; passenger and related freight
	Taxi or limousine service
	Parcel delivery service
	Ambulance service
(14) Manufacturing/Wareho	
	Bakery; production, storage, and shipment facilities
	nerwise listed - all categories) - None
· · ·	· · ·
	(DOWNTOWN COMMERCIAL FRINGE) - SPECIAL USES
(1) General - None	
(2) Residential	
	Land use intensity multi-family (LUI) development rating 50 per Article K
e.	Land use intensity multi-family (LUI) development rating 67 per Article K
i.	Residential quarters for resident manager, supervisor or caretaker; excluding
	mobile home
	Shelter for homeless or abused (see also section 9-4-103)
n.	Retirement center or home
0.	Nursing, convalescent or maternity home; major care facility
o(1).	Nursing, convalescent or maternity home; minor care facility
r.	Fraternity or sorority house
(3) Home Occupations	
а.	Home occupation; not otherwise listed
b.	Home occupation; barber and beauty shop
C.	Home occupation; manicure, pedicure or facial salon
(4) Governmental	
	Public utility building or use
(5) Agricultural/Mining - Nor	
(6) Recreational/Entertainm	
	Game center
i	Commercial recreation; indoor and outdoor, not otherwise listed
i	Billiard parlor or pool hall
	Public or private club
	Dining and entertainment establishment (see also section 9-4-103)
S.	Athletic club; indoor only

(7) Office/Financial/Medical	- None	
(8) Services		
a.	Child day care facilities	
b.	Adult day care facilities	
Ι.	Convention center; private	
Х.	Dance studio	
bb.	Civic organizations	
CC.	Trade or business organization	
ff(1).	Mental health, emotional or physical rehabilitation day program facility	
hh.	Exercise and weight loss studio; indoor only	
(9) Repair		
a.	Major repair; as an accessory or principal use	
b.	Minor repair; as an accessory or principal use	
(10) Retail Trade		
b.	Gasoline or automotive fuel sales; accessory or principal use, retail	
С.	Wine shop; including on-premise consumption (see also section 9-4-103)	
g.	Fish market; excluding processing or packing	
j.	Restaurant and/or dining and entertainment establishment; regulated outdoor	
	activities	
t.	Hobby or craft shop	
u.	Pet shop (see also animal boarding; outside facility)	
ff.	Tobacco shop (Class 1) (see also section 9-4-103)	
hh.	hh. Hookah café (see also section 9-4-103)	
(11) Wholesale/Rental/Vehic	cle-Mobile Home Trade - None	
(12) Construction		
d.	Building supply; lumber and materials sales, plumbing and/or electrical supply	
	including outdoor sales	
(13) Transportation		
h.	Parking lot or structure; principal use	
(14) Manufacturing/Wareho	using	
g.	Cabinet, woodwork or frame shop; excluding furniture manufacturing or	
	upholstery	
(15) Other Activities (not oth	erwise listed - all categories)	
a.	Other activities; personal services not otherwise listed	
b.	Other activities; professional services not otherwise listed	
С.	Other activities; commercial services not otherwise listed	
d.	Other activities; retail sales not otherwise listed	
	PROPOSED ZONING	
	CH (HEAVY COMMERCIAL) - PERMITTED USES	
(1) General		
	Accessory use or building	
b.	Internal service facilities	
C.	On-premise signs per Article N	
	Off-premise signs per Article N	
	Temporary uses; of listed district uses	
	Retail sales; incidental	

a	Incidental assembly of products sold at retail or wholesale as an accessory to
g.	
(2) Decidential Name	principal uses
(2) Residential - None	
(3) Home Occupations - Non	e
(4) Governmental	
	Public utility building or use
b.	
	City of Greenville municipal government building or use (see also section 9-4-103)
C.	County or state government building or use not otherwise listed; excluding
	outside storage and major or minor repair
	Federal government building or use
	County government operation center
g.	Liquor store, state ABC
(5) Agricultural/Mining	
a.	Farming; agricultural, horticulture, forestry (see also section 9-4-103)
b.	Greenhouse or plant nursery; including accessory sales
d.	Farmers market
e.	Kennel (see also section 9-4-103)
h.	Animal boarding not otherwise listed; outside facility, as an accessory or principal
	use
١.	Beekeeping; minor use (see also section 9-4-103)
(6) Recreational/Entertainm	
	Golf course; par three
	Golf driving range
	Tennis club; indoor and outdoor facilities
	Miniature golf or putt-putt course
	Public park or recreational facility
	Commercial recreation; indoor only, not otherwise listed
	Commercial recreation; indoor and outdoor, not otherwise listed
······································	Bowling alley
j.	Dining and entertainment establishment (see also section 9-4-103)
	Theater; movie or drama, indoor only
0.	Theater; movie or drama, including outdoor facilities Circus, carnival, or fair, temporary only (see also section 9-4-103)
1	
	Athletic club; indoor only
	Athletic club; indoor and outdoor facilities
(7) Office/Financial/Medical	Office, professional and business, and other with the second
	Office; professional and business, not otherwise listed
	Operation/processing center
C.	Office; customer service, not otherwise listed, including accessory service
	delivery vehicle parking and indoor storage
	Bank, savings and loans or other savings or investment institutions
	Medical, dental, ophthalmology or similar clinic, not otherwise listed
f.	Veterinary clinic or animal hospital (see also animal boarding; outside facility,
	kennel and stable)
g.	Catalogue processing center
(8) Services	

	E-maral home				
	Funeral home				
	Barber or beauty salon				
	Manicure, pedicure or facial salon				
n.	Auditorium				
0.	Church or place of worship (see also section 9-4-103)				
q.	Museum				
r.	Art gallery				
S.					
	Hotel, motel bed and breakfast inn; limited stay lodging (see also residential				
	quarters for resident manager, supervisor or caretaker and section 9-4-103)				
u.	Art studio including art and supply sales				
V.	Photography studio including photo and supply sales				
у.					
	TV and/or radio broadcast facilities, including receiving and transmission				
	equipment and towers or cellular telephone and wireless communication towers				
7.	Printing or publishing service including graphic art, maps, newspapers, magazines				
	and books				
	Catering service including food preparation (see also restaurant; conventional				
aa.	and fast food)				
	· · · · · · · · · · · · · · · · · · ·				
	Civic organizations				
	Trade or business organizations				
	Exercise and weight loss studio; indoor only				
	Launderette; household users				
	Dry cleaners; household users				
	Commercial laundries; linen supply				
	Clothes alteration or shoe repair shop				
	Automobile wash				
(9) Repair					
b.	Minor repair; as an accessory or principal use				
C.	Upholsterer; automobile, truck, boat, or other vehicle, trailer or van				
d.	Upholsterer; furniture				
f.	Appliance; household and office equipment repair				
g.	Jewelry, watch, eyewear or other personal item repair				
(10) Retail Trade					
	Miscellaneous retail sales; non-durable goods, not otherwise listed				
b.	Gasoline or automotive fuel sales; accessory or principal use, retail				
C.	Wine shop; including on-premise consumption (see also section 9-4-103)				
	Pharmacy				
	Convenience store (see also gasoline sales)				
	Office and school supply, equipment sales				
g.	Fish market; excluding processing or packing				
	Restaurant; conventional				
	Restaurant; fast food				
	Medical supply sales and rental of medically-related products including uniforms				
К.	and related accessories				
L I.	Electronic; stereo, radio, computer, TV, etc sales and accessory repair				

r	
n	
	Appliance; household use, sales and accessory repair, excluding outside storage
(. Appliance; household, commercial or industrial use, sales and accessory repair,
	including outside storage
F	5
(Floor covering, carpet and wall covering sales
	r. Antique sales, excluding vehicles
	s. Book or card store, news stand
	t. Hobby or craft shop
	I. Pet shop (see also animal boarding; outside facility)
	V. Video or music store; records, tape, CD and the like sales
	/. Florist
	x. Sporting goods sales and rental shop
	Auto part sales (see also major and minor repair)
	a. Pawnbroker
bl	
	Lawn and garden supply and household implement sales and accessory service
	c. Farm supply and commercial implement sales
	e. Christmas tree sales lot; temporary only (see also section 9-4-103)
(11) Wholesale/Rental/Veh	
	a. Wholesale; durable and nondurable goods, not otherwise listed
ł	. Rental of home furniture, appliances or electronics and medically-related
	products (see also division (10k.)
	. Rental of clothes and accessories; formal wear, and the like
(I. Rental of automobiles, noncommercial trucks or trailers, recreational vehicles,
	motorcycles and boats
6	e. Rental of tractors and/or trailers, or other commercial or industrial vehicles or
	machinery
	f. Automobiles, truck, recreational vehicle, motorcycles and boats sales and
	services (see also major and minor repair)
	g. Mobile home sales including accessory mobile home office
(12) Construction	
ł	b. Licensed contractor; general electrical, plumbing, mechanical, etc including
	outside storage
	c. Construction office; temporary, including modular office (see also section 9-4-
	103) e. Building supply; lumber and materials sales, plumbing and/or electrical supply
,	excluding outdoor sales
	f. Hardware store
(13) Transportation	
· · · · ·	z. Taxi or limousine service
	e. Parcel delivery service f. Ambulance service
	n. Parking lot or structure; principal use
(14) Manufacturing/Wareh	
	a. Ice plant and freezer lockers
	Dairy; production, storage, and shipment facilities Item # 5

	Dekery production storage and chipment facilities		
	Bakery; production, storage, and shipment facilities		
g.	Cabinet, woodwork or frame shop; excluding furniture manufacturing or uphaleton.		
	upholstery		
	Engraving; metal, glass or wood		
i.	Moving and storage of nonhazardous materials; excluding outside storage		
	Iini-storage warehouse, household; excluding outside storage		
m.	Warehouse; accessory to approved commercial or industrial uses within the		
	district; excluding outside storage		
	Tire recapping or retreading plant		
(15) Other Activities (not oth	erwise listed - all categories) - None		
	CH (HEAVY COMMERCIAL) - SPECIAL USES		
(1) General - None			
(2) Residential			
i.	Residential quarters for resident manager, supervisor or caretaker; excluding		
	mobile home		
j.	Residential quarters for resident manager, supervisor or caretaker; including		
	mobile home		
(3) Home Occupations - Non	e		
(4) Governmental - None			
(5) Agricultural/Mining			
m.	Beekeeping; major use		
(6) Recreational/Entertainme	ent		
d.	Game center		
l.	Billiard parlor or pool hall		
m.	Public or private club		
r.	Adult uses		
u.	Internet sweepstakes business (see also section 9-4-103)		
(7) Office/Financial/Medical	- None		
(8) Services			
a.	Child day care facilities		
b.	Adult day care facilities		
l.	Convention center; private		
dd.	Massage establishment		
ff(1).	Mental health, emotional or physical rehabilitation day program facility		
(9) Repair			
а.	Major repair; as an accessory or principal use		
(10) Retail Trade			
j.	Restaurant and/or dining and entertainment establishment; regulated outdoor		
	activities		
n.			
	Appliance; commercial use, sales and accessory repair; excluding outside storage		
Ζ.	Flea market		
ff.	Tobacco shop (Class 1) (see also section 9-4-103)		
	Tobacco shop (Class 2) (see also section 9-4-103)		
	Hookah café (see also section 9-4-103)		
	cle-Mobile Home Trade - None		

(12) Construction - None			
(13) Transportation - None			
(14) Manufacturing/Wareho	using		
d.	Stone or monument cutting, engraving		
j.	Moving and storage; including outside storage		
l.	Warehouse or mini-storage warehouse, commercial or industrial; including		
	outside storage		
у.	Recycling collection station or facilities		
(15) Other Activities (not otherwise listed - all categories)			
a.	Other activities; personal services not otherwise listed		
b.	Other activities; professional services not otherwise listed		
C.	Other activities; commercial services not otherwise listed		
d.	Other activities; retail sales not otherwise listed		

04/30/07

BUFFERYARD SETBACK AND VEGETATION SCREENING CHART

For Illustrative Purposes Only

PROPOSED LAND USE CLASS (#)	ADJACENT PERMITIED FAND USE CLASS (#)					ACANT ZONE OR FORMING USE	PUBLIC/PRIVATE STREETS OR R.R.	
	Single-Family Residential (1)	Multi-Family Residential (2)	Office/Institutional, light Commercial, Service (3)	Heavy Commercial, Light Industry (4)	Heavy Industrial (5)	Residential (1) - (2)	Non-Residential (3) - (5)	
Multi-Family Development (2)	C	В	Β.	В	В	С	В	A
Office/Institutional, Light Commercial, Service (3)	D	D	В	В	В	D	В	A
Heavy Commercial, Light Industry (4)	E	E	В	В	в	E	В	А
Heavy Industrial (5)	F	F	В	В	В	F	В	A

Bufferyard A (street yard)					
Lot Size	Width	For every 100 linear feet			
Less than 25,000 sq.ft.	4' 🔨	2 large street trees			
25,000 to 175,000 sq.ft.	6'	2 large street trees			
Over 175,000 sq.ft.	10'	2 large street trees			
Street tree	s may count tow	ard the minimum acreage.			

screen required)
Width
4'
6'
10'

E	Bufferyard C (screen required)	
Width	For every 100 linear feet	
10'	3 large evergreen trees 4 small evergreens 16 evergreen shrubs	

Where a fence or evergreen hedge (additional materials) is provided, the bufferyard width may be reduced to eight (8) feet.

	Bufferyard E (screen required)
Width	For every 100 linear feet
30'	6 large evergreen trees 8 small evergreens 26 evergreen shrubs
	th may be reduced by fifty (50%) percent if a en hedge (additional material) or earth berm is provided.

E	Bufferyard D (screen required)	
Width	For every 100 linear feet	
20'	4 large evergreen trees 6 small evergreens 16 evergreen shrubs	

Bufferyard width may be reduced by fifty (50%) percent if a fence, evergreen hedge (additional material) or earth berm is provided.

	Bufferyard F (screen required)
Width	For every 100 linear feet
50'	8 large evergreen trees 10 small evergreens 36 evergreen shrubs
	d width may be reduced by fifty (50%) percent if a rgreen hedge (additional material) or earth berm is provided.

Parking Area: Thirty (30) inch high screen required for all parking areas located within fifty (50) feet of a street right-of-way.



City of Greenville, North Carolina

Meeting Date: 4/12/2018 Time: 6:00 PM

<u>Title of Item:</u> Recommendation by the Historic Preservation Commission to update the Facade Improvement Grant Guidelines

Explanation: Abstract: The City's Façade Improvement Program has not been updated in 10 years. The Historic Preservation Commission and city staff have been working over the last several months updating the Guidelines and request City Council approval.

Background: The Historic Preservation Commission at its March 27, 2018 meeting recommended numerous updates throughout the guidelines of the Façade Improvement Grant. The Commission also recommended expanding the geographic area eligible for grant applications southwest to include a portion of Dickinson Avenue and other properties in the Dickinson Avenue area. Updating the guidelines and expanding the area eligible for grant applications will have a positive visual and economic impact on the Uptown Greenville area.

Following is a summary of recommended revisions in the updated version:

- Added a definitions section with frequently used terms;
- Replaced the map of eligible areas;
- Clarified that only property owners may apply for grants, not tenants;
- Limited number of grants for vertically-subdivided buildings;
- Removed grant eligibility of government-owned buildings;
- Expanded voting procedures of Historic Preservation Commission Members;
- Added important stipulations from the separate FIG grant contracts to raise awareness;
- Increased the timeframe for repeat grant applicants from 2 to 3 years; and
- Added the ability to promote the program in the future with plaques to mount on walls of buildings which were improved with FIG grants.

Attached is a copy of the updated FIG Guidelines approved by the HPC and recommended to City Council for approval. Also attached is a mark-up showing the changes that were incorporated into the updated guidelines.

<u>Fiscal Note:</u>	This request does not change the current funding level for the Façade Improvement Grant program. Between 1997 and 2017, \$307,246 in FIG grants has been awarded and \$1,580,712 of private investment has been spent by FIG grant recipients.
Recommendation:	Approve the recommendation from the Historic Preservation Commission to update the Façade Improvement Grant guidelines

Viewing Attachments Requires Adobe Acrobat. <u>Click here</u> to download.

Attachments / click to download

- Mark-Up Showing Changes to Guidelines
- HPC Approved FIG to City Council 1077702



1.0 INTRODUCTION:

The architectural quality of Greenville's historic core is important to the entire city, its history, image, and economy. Proper improvements to the exterior appearances of individual buildings are encouraged and will help develop an appropriate image and foster revitalization. Therefore, it is important that an organized and coordinated approach to exterior improvements be followed. The Façade Improvement Grant ("FIG") Program is an opportunity for qualifying building owners to obtain grant funds to facilitate and accomplish these goals.

The City of Greenville has developed the following FIG Program Information and Guidelines ("Guidelines") to assist applicants in their efforts to improve or rehabilitate the exterior façades of buildings in the FIG Program eligibility area. The Guidelines will also be used by staff of the City's Community Development Department in evaluating applications for grants. Applicants who follow these Guidelines can ensure that their projects are eligible to utilize available City rehabilitation incentives and enhance the image of Greenville as a special place to work, shop, and socialize. This FIG Program is available to eligible property owners within the bounds of the FIG Program "eligibility area"; the designated area highlighted in the map on page 4.

Applications will be considered on the basis of available funds and compliance with the FIG Design Guidelines (see page 8). FIG applications are considered under an "open cycle" program, meaning that interested parties may submit applications at any time during the year provided that funds are available. All applications for the FIG Program must be received by the City of Greenville Community Development Department at least twenty (20) business days prior to the next regular meeting of the Historic Preservation Commission at which the application is to be considered. Applications and any questions should be directed to the City of Greenville, Community Development Department, Planning Division either in person at 201 West Fifth Street, Greenville, NC 27834 or by phone: (252) 329-4486, email: hpc@greenvillenc.gov, or mail: P.O. Box 7207 Greenville, NC 27835.

1.1 PURPOSE:

The purpose of the FIG Program is to provide an economic incentive to:

- a) Assist in the completion of substantial renovations to building façades within the core of the City's central business district;
- b) Encourage good design projects that capitalize on rehabilitation of the original fabric or design of existing properties; and
- c) Preserve the unique character of Greenville's Commercial Historic District and the Dickinson Avenue Historic District.

1.2 DEFINITIONS:

As used throughout these Guidelines, unless otherwise specified, the following definitions apply regardless of word capitalization:

Alteration

Any change because of construction, repair, maintenance or otherwise to a building located within a historic district or designated as a historic landmark.

Building

Any structure, place or any other construction built for the shelter or enclosure of persons, animals or chattels, or any part of such structure when subdivided by division walls or party walls extending to or above the roof and without openings in the separate walls.

Certificate of Appropriateness or COA

A document evidencing approval of the Commission for work proposed by an applicant in a lawfully designated historic district or landmark.

City The City of Greenville, North Carolina.

Commission or HPC The City's Historic Preservation Commission.

Eligibility Area

The designated geographical area defined by City Council wherein applicants are eligible to apply for and receive FIG Program proceeds as represented in the FIG Program Eligibility Area Map on page 4. See also FIG Boundary. Eligibility area and FIG Boundary are synonymous.

Exterior Architectural Features

The architectural style, general design, and general arrangement of the exterior of a building or other structure, including the color, the kind, and texture of the building material, and the type and style of all windows, doors, light fixtures, signs, and other appurtenant fixtures. In the case of outdoor advertising signs, "exterior architectural features" shall be construed to mean the style, material, size, and location of all such signs.

Façade

The face of a building; that is, the front, side, or rear elevation of a building.

Façade Grant Coordinator

The City employee from the Community Development Department who is in charge of coordinating the FIG Program.

Façade Improvement Grant Program or FIG Program

The qualifying reimbursement grant offered to an eligible applicant by the City promoting exterior rehabilitation to a building within the eligibility area.

FIG Boundary

See eligibility area. Eligibility area and FIG Boundary are synonymous.

FIG Design Guidelines

The criteria that are considered by the Commission when considering and deciding upon an

applicant's proposed change to a building in a FIG application.

FIG Program Information and Guidelines or Guidelines The entirety of this document.

Grant Workshop

A public meeting organized by City staff to review with multiple applicants the Guidelines and/or FIG Program application process. Grant workshop shall also mean a pre-application meeting between an applicant and City staff organized by City staff to review the Guidelines and/or FIG Program application process.

Historic District

An area containing buildings, structures, or places which have a character and ambience being of special significance in terms of its history, prehistory, architecture, or cultural importance; and possesses integrity of design, setting, material, feeling, and association; and is lawfully designated as an historic district by an ordinance of the City Council.

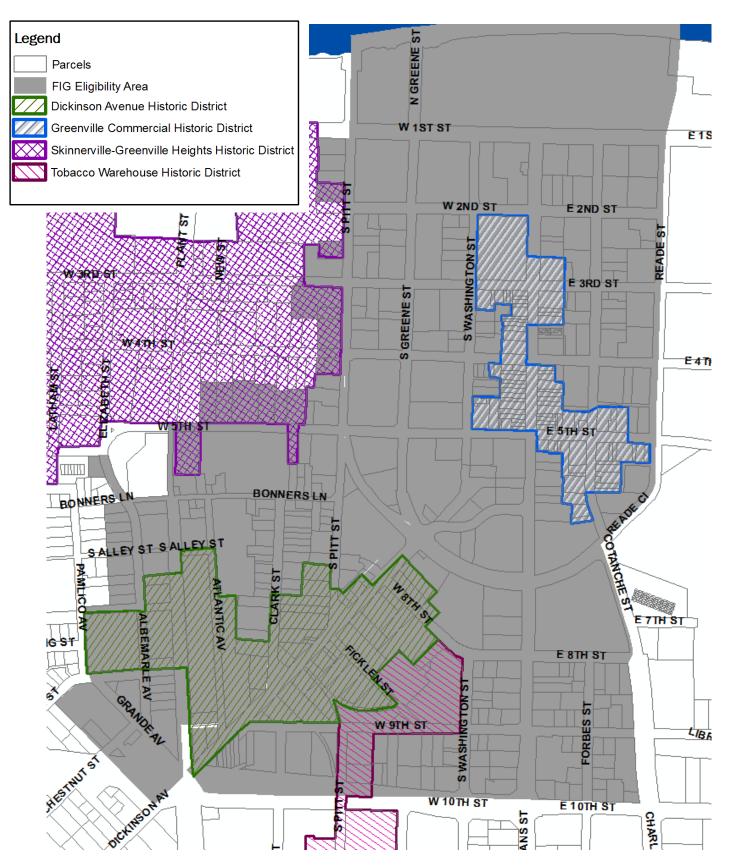
Historic Landmark

Any site, landmark, structure, or artifact which is found to be of special significance in terms of its historical, prehistorical architectural, or cultural importance; possesses integrity of design, setting, workmanship, material, feeling, and association; and is lawfully designated as a historic landmark by ordinance of the City Council.

Public Right-of-Way

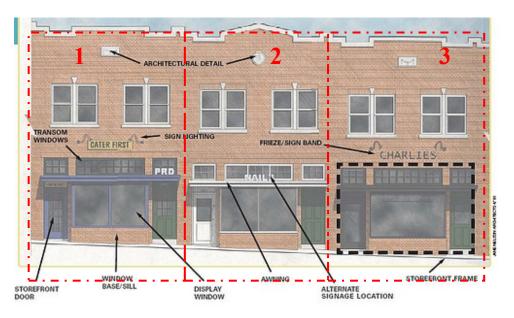
A public roadway, sidewalk, alley, parking deck, etc.

FAÇADE IMPROVEMENT GRANT: ELIGIBLE AREA (Shaded Gray)



1.3 ELIGIBILITY:

- 1.3.1 The intent of this grant is to provide an incentive for property owners to rehabilitate historic structures within the described target area (see page 3). Any structure that was built 50 (fifty) years or greater from the date of the application is eligible to receive a FIG award. It is a prerequisite that an applicant prove that their structure meets this requirement. Any owner of a building that meets this criteria is eligible for the FIG program. Buildings that are solely used as a private dwelling are not eligible to receive a Façade Improvement Grant unless originally functioning as a commercial building and later converted to residential use.
- 1.3.2 Building façades along the public right-of-way within Greenville's historic core are eligible to receive grant funds. Priority will be given to the street and/or public parking area fronts of buildings and to those structures that are located in the Commercial Historic District, Dickinson Avenue Historic District, or Tobacco Warehouse Historic District, as shown on page 3. Facades that are not readily visible from a public right-of-way will not be eligible for funding. Only one application per façade is eligible for approval. Historically whole-block or multiple bay buildings that have been subdivided into individual, addressed units will be reviewed by address according to building code specifications. Only one (1) FIG may be awarded to a vertically subdivided building (see drawing below).



One building, three eligible individually addressed bays.

- 1.3.3 The grant portion of the project must be for the exterior renovation of an existing building **only**.
- 1.3.4 All rehabilitation design proposals must:
 - a) Meet code requirements of the City of Greenville;
 - b) Meet construction and material guidelines established by the City's Community Development Department; and
 - c) Adhere to the U.S. Secretary of the Interior's Standards for Rehabilitation.

See section 1.3.5 below for eligible and ineligible activities. The construction and material

guidelines and the U.S. Secretary of the Interior's Standards for Rehabilitation can be found in section 1.7 below.

- 1.3.5 Any exterior renovation proposal—from an entire façade rehabilitation to maintenance items, such as repainting or the replacement of building parts—is eligible for FIG Program funding, but top priority will be given to projects that will make a highly visible contribution to the enhancement of the FIG eligibility area. Simple sign or awning changes are not eligible to receive FIG Program proceeds.
 - A) Examples of projects eligible for FIG Program funding include:
 - 1) Cleaning of brick store fronts (chemical stripping, water wash, scraping);
 - 2) Painting;
 - 3) Repair/replacement of non-historic doors and/or windows;
 - 4) Installation of awnings as part of larger project (required encroachment agreement with City as applicable);
 - 5) Repointing of brick;
 - 6) Structural repairs;
 - 7) Installation of appropriate signs as part of an overall project;
 - 8) Authentic reconstruction and replacement of original architectural details;
 - 9) Removal of false fronts.
 - B) Examples of projects that <u>cannot</u> be funded, either in whole or part by the FIG Program:
 - 1) Sandblasting of exterior bricks and painting previously unpainted bricks, which causes the bricks to deteriorate;
 - 2) Removal of historic features;
 - 3) Roof repairs;
 - 4) Personalized awnings (e.g. the graphics, branding, or wording advertising a particular business) or awnings as a standalone project.

FIG Program funds will not be provided to one component of a façade renovation if another component of the same renovation is architecturally inappropriate as determined by the FIG Design Guidelines and U.S. Secretary of Interior's Standards for Rehabilitation.

- 1.3.6 An owner's City and/or county taxes cannot be delinquent.1
- 1.3.7 Corporate and non-profit entities are eligible to participate in this program. Government owned structures are not eligible to receive a FIG Program award.
- 1.3.8 The façade improvement must remain in place for three (3) full years from the date of completion. If altered or removed (excepting through natural disaster or other act of God), the awarded grant amount must be repaid to the City of Greenville on the following scaled system: If removed within one year, the full grant amount must be repaid. If removed in the second year, 60% of the awarded grant amount must be repaid. If removed in the third year, 30% of the awarded grant amount must be repaid. If, during this time, a property owner leases to a new tenant that desires to make changes to the façade, the City Manager will have final determination on whether the change substantially alters the façade as completed and/or if repayment is substantiated.

 $^{^{\}rm 1}$ Amended as of 1/25/05 (approved by City Manager & City Council)

1.3.9 If a member of the Commission has or may have a personal or financial interest in a FIG application, the member will recuse himself or herself prior to the application being heard and will refrain from participating or voting on the application.

In some situations recusal may not be enough. Per N.C.G.S. § 14-234, no public officer, an individual who is elected or appointed to serve or represent a public agency, who is involved in making or administering a contract on behalf of a public agency may derive a direct benefit from a contract. A direct benefit occurs when the public officer and/or his or her spouse: (i) has more than a ten percent (10%) ownership or other interest in an entity that is a party to the contract; (ii) derives any income or commission directly from the contract; or (iii) acquires property under the contract.

1.4 FUNDING:

Based on the availability of funds, FIG Program recipients will receive a maximum \$1.00 matching grant for each \$2.00 expended by the owner on approved façade improvements consistent with the goals of the FIG Program. Depending on the availability of funds, the maximum grant that may be awarded per façade is \$5,000.00 on a minimum of \$10,000.00 of expended façade improvements/repairs by the owner.²

1.5 PROCESS FOR RECEIVING GRANT:

- 1.5.1 The applicant must attend a Grant Workshop sponsored by the City's Community Development Department for each new application (attendance at a Grant Workshop more than one year before the current application attempt will not satisfy this requirement).
- 1.5.2 The applicant must complete the application with the property owner's signature (or duly authorized agent) and return the completed application to the Façade Grant Coordinator. The applicant must also complete and sign the IRS W-9 and other financial forms attached to the application. The applicant is encouraged to seek the services of the North Carolina State Historic Preservation Office ("SHPO"), including restoration consultations, before an application is completed and designs are formulated. The SHPO office is located at 117 West Fifth Street, Greenville, North Carolina 27858. Appointments are recommended and can be arranged by calling (252) 830-6580.
- 1.5.3 Application—Required Submission Items:
 - a) Completed FIG Program application packet.
 - b) Two (2) professional estimates of proposed project costs.
 - c) Photographs: A minimum of two (2) color photographs of the façade under consideration. At least one (1) photograph must show the entire façade. Photographs should show details of all proposed renovations and project work.
 - d) Diagram(s) or rendering(s) of the proposed work.
 - e) A detailed written description of the proposed work.
 - f) Documentation showing current ad valorem tax status.
 - g) City Vendor Number Request Form.

² Amended as of 8/11/08 (approved by City Manager & City Council)

- h) IRS W9.
- i) Completed COA or Minor Works COA ("MWCOA") application, if necessary.

Estimates must be itemized for each repair and on contractor's letterhead. If applying for more than one façade, separate applications shall be filed for <u>each</u> additional façade with unique professional estimates provided for <u>each</u> façade.

- 1.5.4 Applications will be reviewed by staff of the City's Community Development Department to ensure completeness. The Commission's Design Review Committee will review all FIG Program applications and make recommendations to the HPC. The entire HPC will make recommendations to the City Manager regarding approval. Those applications will be forwarded to the City Manager's Office for final approval or denial. The City Manager reserves the right to determine the number of applications per structure. The improvements must adhere to the FIG Design Guidelines and the U.S. Secretary of the Interior's Standards for Rehabilitation (see section 1.7). This review may include a credit check on the applicant.
- 1.5.5 A notification letter will be sent to the applicant concerning the approval or denial of the application. A contract form will be included with the approval letter. Applicants have thirty (30) days from the date of the contract to apply for a building permit or have a plan in the Site Plan Review process, if required, for the approved work. Applicants <u>must</u> provide a copy of their building permit to the City's Community Development Department. Grant applications for Locally Designated Landmarks should include an application for a COA or a MWCOA. COAs and MWCOAs are required for any type of exterior work on Locally Designated Landmarks. The <u>FIG Design Guidelines</u> provide a list of exterior work that qualifies as a MWCOA. If the proposed grant work is not listed as a MWCOA, a COA is required.
- 1.5.6 Contracts must be signed <u>BEFORE</u> any work begins. Any work that starts prematurely before a contract is fully executed by both the City and the applicant will render the FIG award null and void. In such cases, funds used by the applicant will not be reimbursed by the City.
- 1.5.7 All approved work must be completed within one (1) year of the date on the contract. Failure to meet this date may result in the loss of the grant. See Section 1.6 below for extension requirements.
- 1.5.8 Upon project completion, copies of paid statements and canceled checks, color photographs of the completed work, and a copy of the final Certificate of Occupancy must be submitted to the City to claim reimbursement. Failure to submit a reimbursement request along with paid statements and canceled checks, etc., within six (6) months of the date of project completion may result in forfeiture of potential reimbursement funds.
- 1.5.9 The Façade Grant Coordinator, Community Development Department employee, or consultant, and the SHPO staff (upon request) will inspect work completed and request checks to be issued for the amount of the grant or one-half the actual cost of the project, whichever is less, provided the work is accomplished in accordance with the agreement.
- 1.5.10 A building or qualified unit may receive no <u>more</u> than two (2) grant awards for the same façade within three (3) consecutive fiscal years (July 1 June 30), thereafter, applicants may apply for grant funds for the same façade after five (5) years. For example, the front façade of a building receives a grant award for removal of a false front in January 2015, and in June 2017 the same façade of the same building receives a grant award to paint and install a

canvas awning. This façade of the building is not eligible for additional grant funds until July 2022, the expiration of a five (5) year period from the date of the last award.

- 1.5.11 The HPC will not participate in negotiations between the applicant and the contractor employed by the applicant. The applicant agrees to hold the HPC and City of Greenville harmless of any defects in workmanship, liability, damages, or any other costs relevant to this project.
- 1.5.12 All decisions made by the City Manager are final.

1.6 REQUESTING AN EXTENSION:

- **1.6.1** Applicants may be granted an extension, upon written request, if they have a compelling reason(s) based on extenuating circumstances for why they were unable to complete the work within the contracted period.
- 1.6.2 Upon transfer of a property from one owner to another, the new property owner is eligible to assume an <u>active</u> façade grant award attached to that property, upon written request indicting that said property owner understands the terms of the FIG Program contract and will assume all responsibilities therein. Transfer of ownership of a property is not sufficient grounds, by itself, for an extension to be granted. If the previous owner failed to complete the work within the contracted period and the new property owner cannot provide a compelling reason(s) based on extenuating circumstances for why the work was not completed, an extension will not be granted. However, the new property owner would be encouraged to resubmit a grant proposal for the façade.
- 1.6.3 In the event that an application is granted an extension, the façade associated with that application will be considered to have received a grant award in the same grant cycle in which the extension was granted for purposes of determining whether a façade is eligible for additional future grants. For example, if an application was originally awarded funding in spring 2018 and then was granted an extension through spring 2019, the façade associated with that award would be considered to have effectively received its FIG Program award during the spring 2019 grant cycle. During the following Fiscal Year (which would begin July 1, 2019), the applicant who had received the extension would then be eligible to apply for another façade grant for the same façade, but it would be considered the second grant within two consecutive fiscal years (see above: Process for Receiving Grant, Section 1.5).

1.7 FIG DESIGN GUIDELINES:

The following standards are to be applied to specific rehabilitation projects in a reasonable manner, taking into consideration economic and technical feasibility.

1.7.1 <u>The Secretary of the Interior's Standards for Rehabilitation</u> (36 CFR 67):

1) A property shall be used for its historic purpose or be placed in a new use that requires minimal change to the defining characteristics of the building and its site and environment.

- 2) The historic character of a property shall be retained and preserved. The removal of historic materials or alteration of features and spaces that characterize a property shall be avoided.
- 3) Each property shall be recognized as a physical record of its time, place, and use. Changes that create a false sense of historical development, such as adding conjectural features or architectural elements from other buildings, shall not be undertaken.
- 4) Most properties change over time; those changes that have acquired historic significance in their own right shall be retained and preserved.
- 5) Distinctive features, finishes, and construction techniques or examples of craftsmanship that characterize a historic property shall be preserved.
- 6) Deteriorated historic features shall be repaired rather than replaced. Where the severity of deterioration requires replacement of a distinctive feature, the new feature shall match the old in design, color, texture, and other visual qualities and, where possible, materials. Replacement of missing features shall be substantiated by documentary, physical, or pictorial evidence.
- 7) Chemical or physical treatments, such as sandblasting, that cause damage to historic materials shall not be used. The surface cleaning of structures, if appropriate, shall be undertaken using the gentlest means possible.
- 8) Significant archeological resources affected by a project shall be protected and preserved. If such resources must be disturbed, mitigation measures shall be undertaken.
- 9) New additions, exterior alterations, or related new construction shall not destroy historic materials that characterize the property. The new work shall be differentiated from the old and shall be compatible with the massing, size, scale, and architectural features to protect the historic integrity of the property and its environment.
- 10) New additions and adjacent or related new construction shall be undertaken in such a manner that if removed in the future, the essential form and integrity of the historic property and its environment would be unimpaired.

1.7.2 Construction Methods and Materials of the Community Development Department

Rehabilitation of a structure in the FIG eligibility area should be considered a contemporary solution, which respects the architectural and historical integrity of the entire building while retaining those elements that enhance the building.

- 1) Remodeling of existing buildings should maintain established proportion and spacing of window openings.
- 2) The quality of building materials varies widely, and it is the quality of the finish materials and their application that determines compatibility. Use the highest quality facing materials possible. Materials that are compatible in quality, color, texture, finish, and dimension to those existing in the project area are encouraged.

- 3) Color should coordinate with neighboring buildings. More intense hues of a color are discouraged. The use of more than one vivid color per building is discouraged. The use of colors that are disharmonious with other colors used on the building or found on the adjacent buildings is discouraged. Contrasting colors that accent architectural details and entrances are encouraged.
- 4) The retention and repair of existing cornices is strongly encouraged whenever possible. The re-creation of missing cornices should be done with care, using historic photographs as a guide.
- 5) Sign regulations for the City of Greenville have been developed to prevent visual clutter and to improve general visual quality. These regulations can be found in Title 9, Chapter 4, Article N of the City Code of Ordinances. Signs should relate to each other through quality, not necessarily through the use of uniform materials, lettering, Acceptable signs have the following characteristics: legibility, clarity, or size. attractiveness, durability, and good placement. Most buildings are designed with a defined sign space. The location of signs of appropriate size in these spaces is strongly encouraged. Plastic illuminated signs are strongly discouraged. Consider attached, flat, or hanging signs lit with outside direct lighting. All signs should meet code requirements for materials, size, projection, etc. Hanging or projecting signs or hand-painted window signs of good quality are encouraged. While signs must meet City Code requirements, individuality and creativity are still encouraged. (A sign permit may be required-check with a City zoning official).
- 6) Awnings should be related to the shape and color of the building. First floor awnings should terminate no higher than one (1) foot below the second floor windows. Metal canopies are strongly discouraged, and their removal and replacement with fabric awnings are strongly encouraged. If installed or retained, they should be designed or treated in a manner that adds to the visual quality of the building. Business related graphics or wording on awnings will be ineligible for funding. Business related but are not eligible for funding. All awnings must meet code requirements for size, materials, projection, etc.

1.7.3 Diagram of Façade Components

DECORATIVE CORNICE MASONRY WALL UPPER FACADE WINDOW HOODS		
FACADE		
WINDOW		
HOODS		
REGULARLY		
SPACED		
WINDOWS		
STOREFRONT		
CORNICE		
TRANSOM	000000000000000000000000000000000000000	00000000
MASONRY PIER		
STOREFRONT		
STOREFRONT	100 miles	
DISPLAY		
WINDOW		
BULKHEAD		

1.8 GRANT FUND AVAILABILITY NOTIFICATION:

An advertisement will be placed in the City Page of <u>The Daily Reflector</u>, and fliers or postcards will be distributed to businesses within the grant area and Uptown Greenville to notify potential recipients that grant funds are available as provided for in the adopted city budget.

1.9 GRANT RECIPIENT PLAQUE OR SIGN:

At such time as the City develops a program to promote awareness of the FIG Program, the City may provide FIG Program award recipients with plaques to affix to the FIG-funded façade.

This document illustrates recommended revisions to the existing Facade Improvement Grant Guidelines. Red underlined text denotes new text to add while red stricken text denotes existing text to delete. Substantive revisions are noted in the right margin.

1.0

INTRODUCTION:

The architectural quality of Greenville's <u>historic corecenter city area</u> is important to the entire city, its history, image, and economy. Proper improvements to the exterior appearances of individual buildings <u>are encouraged and</u> will help develop <u>anthe</u> appropriate image and foster revitalization. Therefore, it is important that an organized and coordinated approach to exterior improvements be followed. <u>The Facade Improvement Grant ("FIG") Program is an opportunity for qualifying building owners to obtain grant funds to facilitate and accomplish these goals.</u>

The City of Greenville has developed the following <u>FIG Program Information and Guidelines</u> ("Guidelines")guidelines to assist applicantsprovide a coordinated approach to property owners, tenants, architects, and contractors involved in their efforts to improve or rehabilitate the exterior facadesimprovements or rehabilitations of buildings in the <u>FIG Program eligibility-eenter city</u> area. The <u>Guidelinesguidelines</u> will also be used by staff of the <u>City's</u> Community Development Department in evaluating applications for grants. Applicants who follow these <u>Guidelines</u> the <u>guidelines</u> can ensure that their projects are eligible to utilize available <u>Citycenter city</u> rehabilitation incentives and enhance the image of <u>GreenvilleGreenvilleGreenvilleGreenville</u> as a special place to work, shop, and socialize. This <u>FIG Program eligibility area</u>"; the designated areatarget areas highlighted in the map on the following page <u>4</u>.

The Facade Improvement Grant Program (FIG) is an opportunity to obtain grant funds. Applications will be considered on the basis of available funds and compliance with the <u>FIG</u>.Design Guidelines (see page 8). - Both commercial and non profit entities are eligible to participate in this program.

FIG applications are considered under an "open cycle" program, meaning that interested parties may submit applications at any time during the year provided that funds are available. _All applications for the FIG Program <u>must be received byare due in</u> the City of Greenville Community Development Department <u>Office (Phone 252 329 4486), located at least201 W. Fifth Street</u>, twenty (20) <u>businesswork</u> days prior to the next regular meeting of the Historic Preservation Commission at which the application is to be considered. <u>Applications and any questions should be directed to the City of Greenville, Community Development Department, Planning Division either in person at 201 West Fifth Street, Greenville, NC 27834 or by phone: (252) 329-4486, email: hpc@greenvillenc.gov, or mail: P.O. Box 7207 Greenville, NC 27835.</u>

1.1 PURPOSE:

The purpose of the <u>FIGFacade Improvement Grant</u> Program is to provide an economic incentive to:

- <u>Assist in the completion of</u>1) <u>Complete</u> substantial renovations to building <u>facadesfacades</u> within the core of the City's central business district-<u>("facade" is</u> defined as " the face of a building; that is, the front, side or rear elevation of a building"; first priority will be given to the street and or public parking area fronts of buildings) and;
 - <u>b</u>₂) Encourage good design projects that capitalize on rehabilitation of the original fabric

or design of existing properties; and



Preserve the unique character of Greenville's <u>Commercial Historic District and the</u> <u>Dickinson Avenue Historic District.</u>

1.2 DEFINITIONS:

As used throughout these Guidelines, unless otherwise specified, the following definitions apply regardless of word capitalization:

Alteration

Any change because of construction, repair, maintenance or otherwise to a building located within a historic district or designated as a local landmark.

<u>Building</u>

Any structure, place or any other construction built for the shelter or enclosure of persons, animals or chattels, or any part of such structure when subdivided by division walls or party walls extending to or above the roof and without openings in the separate walls.

Certificate of Appropriateness or COA

A document evidencing approval of the Commission for work proposed by an applicant in a lawfully designated historic district or landmark.

City

The City of Greenville, North Carolina.

<u>Commission or HPC</u> <u>The City's Historic Preservation Commission.</u>

Eligibility Area

The designated geographical area defined by City Council wherein applicants are eligible to apply for and receive FIG Program proceeds as represented in the FIG Program Eligibility Area Map on page 4. See also FIG Boundary. Eligibility area and FIG Boundary are synonymous.

Exterior Architectural Features

The architectural style, general design, and general arrangement of the exterior of a building or other structure, including the color, the kind, and texture of the building material, and the type and style of all windows, doors, light fixtures, signs, and other appurtenant fixtures. In the case of outdoor advertising signs, "exterior architectural features" shall be construed to mean the style, material, size, and location of all such signs.

<u>Façade</u>

The face of a building: that is, the front, side, or rear elevation of a building.

Façade Grant Coordinator

Added a definitions section with frequently used terms The City employee from the Community Development Department who is in charge of coordinating the FIG Program.

Façade Improvement Grant Program or FIG Program

The qualifying reimbursement grant offered to an eligible applicant by the City promoting exterior rehabilitation to a building within the eligibility area.

<u>FIG Boundary</u>

See eligibility area. Eligibility area and FIG Boundary are synonymous.

FIG Design Guidelines

The criteria that are considered by the Commission when considering and deciding upon an applicant's proposed change to a building in a FIG application.

<u>FIG Program Information and Guidelines or Guidelines</u> The entirety of this document.

Grant Workshop

A public meeting organized by City staff to review with multiple applicants the Guidelines and/or FIG Program application process. Grant workshop shall also mean a pre-application meeting between an applicant and City staff organized by City staff to review the Guidelines and/or FIG Program application process.

Historic District

An area containing buildings, structures, or places which have a character and ambience being of special significance in terms of its history, prehistory, architecture, or cultural importance; and possesses integrity of design, setting, material, feeling, and association; and is lawfully designated as an historic district by an ordinance of the City Council.

Historic Landmark

Any site, landmark, structure, or artifact which is found to be of special significance in terms of its historical, prehistorical architectural, or cultural importance; possesses integrity of design, setting, workmanship, material, feeling, and association; and is lawfully designated as a historic landmark by ordinance of the City Council.

Public Right-of-Way

A public roadway, sidewalk, alley, parking deck, etc.

1.3 ELIGIBILITY:

1.3.1 The intent of this grant is to provide an incentive for property owners to rehabilitate historic structures 1) Any owner or tenant of a building within the described target area (see page 3). Any structure that was built 50 (fifty) years or greater from the date of the application is eligible to receive a FIG award. It is a prerequisite that an applicant prove that their structure meets this requirement. Any owner of a building that meets this criteria is eligible for the FIG program.is eligible for the facade grant. Buildings that are solely used as a private dwelling are not eligible to receive a Facade Improvement Grant unless originally functioning as a commercial building and later converted to residential use.



- 2 Building façades along the public right-of-way within Greenville's historic core are eligible to receive grant funds. Priority will be given to the street) Owners and/or public parking area fronts of buildings and to those structures that are located in the Commercial Historic District. Dickinson Avenue Historic District, or Tobacco Warehouse Historic District, as shown on page 3. Facades that are not readily visible from a public right-of-way will not be eligible for funding. Only-tenants may request incentive grants separately; however, any tenant must have the owner's written permission attached to the application, and only one application per facadefacade is eligible for approval. Historically whole-block or multiple bay buildings that have been -{subdivided into individual, addressed units buildings will be reviewed by address according to building code specifications. Only one (1) FIG may be awarded to a vertically subdivided)-
- 3) If a building (see drawing below) or qualified unit is occupied by one tenant occupant, themaximum number of applications is one per façade. If a building has multiple independent units, each unit, with a separate entrance, which has a wall that qualifies as an exterior façade, may make separate application on the basis of one application per façade. Where a single tenant occupies multiple qualified units, each unit shall qualify to apply for grant funds. See attached examples. For buildings with multiple tenant spaces and one tenant has applied for FIG funds for a portion of the building, the proposed work should be consistent with the historic fabrie of the building. If a portion of a building has been improved with FIG funds, subsequent applications for the remaining portions of the building should be consistent with the prior grant work.

1.3.3 The grant portion of the project must be for the exterior renovation of an existing building only.

- 1.3.4) All rehabilitation design proposals must:
 - a) Meetwill: meet code requirements of the City of Greenville;
 - b) <u>Meetmeet</u> construction and material guidelines established by the <u>City's</u> Community Development Department; and
 - c) Adhereadhere to the U.S. Secretary of the Interior's Standards for Rehabilitation.

See section 1.3.5 (see below for eligible and ineligible activities. The construction and material; the design guidelines and the U.S. Secretary of the Interior's Standards for Rehabilitationstandards can be found in section 1.7 below.at the end of this program description).

- 1.3.5) Any exterior renovation proposal—from an entire <u>facade</u>facade rehabilitation to maintenance items, such as repainting or the replacement of building parts—is eligible for <u>FIG Program</u> funding, but top priority will be given to projects that <u>willwould</u> make a highly visible contribution to the enhancement of <u>the FIG eligibility area.downtown Greenville</u>. Simple sign <u>or awning</u> changes are not eligible <u>to receive FIG Program proceeds</u>.
 - A) Examples of projects eligible for <u>FIG Program</u> funding include:
 - <u>1)</u> <u>a)</u> Cleaning of brick store fronts (chemical stripping, water wash, scraping);
 - <u>b</u> Painting;
 - <u>e</u>) Repair/replacement of non-historic doors and/or windows;

Clarified that only property owners may apply for grants, not tenants

Limited number of grants for vertically-subdivided buildings

- <u>d</u>)—Installation of <u>approved</u> awnings <u>as part of larger project</u> (required encroachment agreement with City <u>as applicable</u>);
- 5) e) Repointing of brick;
- <u>6)</u>____Structural repairs;
- <u>7</u>) g) Installation of appropriate signs as part of an overall project;
- 9) i) Removal of false fronts.
- <u>B)</u>Examples of projects that <u>cannot</u> be funded, either in whole or part by the <u>FIG</u> <u>Programgrant program</u>:
 - 1)
 a)
 Sandblasting of exterior bricks and painting previously unpainted bricks, which causes the bricksthem to deteriorate;

 2)
 b)
 Removal of historic features; and
 - <u>e</u> Roof repairs; and
 <u>d</u> Personalized awn
 - d) Personalized awnings (<u>e.g.</u> the graphics<u>, branding</u> or wording advertising a <u>particular</u> business<u>) or awnings as a standalone project.).</u>

FIG Program funds will not be provided to one component of a façade renovation if another component of the same renovation is architecturally inappropriate as determined by the FIG Design Guidelines and U.S. Secretary of Interior's Standards for Rehabilitation.

1.3.6 An owner's City and/or county taxes cannot be delinquent.1

¹ Amended as of 1/25/05 (approved by City Manager & City Council) ² Amended as of 1/25/05 (approved by City Manager & City Council)

- 6) <u>1.3.7 Corporate City/county taxes for a building where grant funds are requested cannot be delinquent. For any building with delinquent city/county taxes for years prior to the grant cycle year, the owner(s) must attach a receipt to show ad valorem taxes are current or must attach a copy of the work out agreement with the Pitt County Tax Collector's Office.²</u>
- 7) Commercial and non-profit entities are eligible to participate in this program. <u>Government owned</u> structures are not eligible to receive a FIG Program award.
- 1.3.8 The façade improvement must remain in place for three (3) full years from the date of completion. If altered or removed (excepting through natural disaster or other act of God), the awarded grant amount must be repaid to the City of Greenville on the following scaled system: If removed within one year, the full grant amount must be repaid. If removed in the second year, 60% of the awarded grant amount must be repaid. If removed in the third year, 30% of the awarded grant amount must be repaid. If removed in the third year, 30% of the awarded grant amount must be repaid. If nemoved in the third year, 30% of the awarded grant amount must be repaid. If nemoved in the third year, 30% of the awarded grant amount must be repaid. If during this time, a property owner leases to a new tenant that desires to make changes to the façade, the City Manager will have final determination on whether the change substantially alters the façade as completed and/or if repayment is substantiated.
- 1.3.9 If a member of the Commission has or may have a personal or financial interest in a FIG application, the member will recuse himself or herself prior to the application being heard and will refrain from participating or voting on the application.
 - In some situations recusal may not be enough. Per N.C.G.S. § 14-234, no public officer, an individual who is elected or appointed to serve or represent a public agency, who is involved

Removed grant eligibility of government-owned buildings

Expanded voting procedures of Historic Preservation Commission Members in making or administering a contract on behalf of a public agency may derive a direct benefit from a contract. A direct benefit occurs when the public officer and/or his or her spouse: (i) has more than a ten percent (10%) ownership or other interest in an entity that is a party to the contract: (ii) derives any income or commission directly from the contract; or (iii) acquires property under the contract.

<u>1.4</u> FUNDING:

Based on the availability of funds, <u>FIG Program</u> recipients of a facade grant will receive a maximum \$1.00 matching grant for each \$2.00 expended by the owner/tenant on approved <u>facadefacade</u> improvements consistent with the goals of the <u>FIG Program</u> facade grant program. Depending on the availability of funds, the maximum grant that may be awarded per <u>facadefacade</u> is \$5,000.00 on a minimum of \$10,000.00 of expended <u>facadefacade</u> improvements/repairs by the owner/tenant.³

<u>1.5</u> PROCESS FOR RECEIVING GRANT:

- <u>1.5.1 The applicant</u><u>1</u>) <u>Applicant</u> must attend a Grant Workshop sponsored by the <u>City's</u> Community Development Department<u>for</u>. Workshops will be scheduled to coincide with each <u>new application (attendance at a Grant Workshop more than one year before the current</u> <u>application attempt will not satisfy this requirement). grant cycle.</u>
- 1.5.2 The applicant must complete the) Applicant completes application with the property owner's signature (consent of mortgage holder or duly authorized agentiicen holder may be required) and return the completed applicationreturns it to the FacadeFacade Grant Coordinator. The applicantApplicant must also complete and sign the IRS W-9 and other financial forms attached to the application. The applicant is encouraged to seek the services of the North Carolina State Historic Preservation Office ("(SHPO").), including restoration consultations, before an application is completed and designs are formulated. _The <u>SHPO</u> office is located at 117 West Fifth Street, Greenville, North Carolina 27858.- Appointments are recommended and can be arranged by calling (252) 830-6580.
- <u>1.5.3</u> Application—Required Submission Items:
 - a) Completed FIG Program application packet.
 - b) _____Two (2) professional estimates of proposed project costs.
 - c) Photographs: A minimum of two (2) color photographson cost, picture of the façade under consideration. At least one (1) photograph must show, a diagram and a paragraph illustrating the entire façade. Photographs should show details of all proposed renovations and project proposed work.
 - d) Diagram(s) or rendering(s) of the proposed work.
 - e) A detailed written description of the proposed work.
 - f) Documentation showing current ad valorem tax status.
 - g) City Vendor Number Request Form.
 - h) IRS W9.

Completed COA or Minor Works COA ("MWCOA") application, if necessary.

Estimates must are to be itemized for each repair and on contractor's letterhead. If applying

³ Amended as of 8/11/08 (approved by City Manager & City Council)

for more than one facade, separate applications shall be filed for each additional facade with unique professional estimates provided for each facade the application.

1.5.4) Applications will be reviewed by staff of the <u>City's</u> Community Development Department to ensure completeness. The <u>Commission's</u> Design Review Committee of the <u>Historic</u> <u>Preservation</u> <u>Commission (HPC)</u> will review all FIG <u>Program</u> applications and make recommendations to the HPC. The entire HPC will make recommendations <u>tofer</u> the <u>City</u> <u>Manager regarding approval</u>. <u>applications</u>. Those applications will be forwarded to the City Manager's Office for final approval or denial. The City Manager reserves the right to determine the number of applications per structure. The improvements must adhere to the <u>FIG Design</u> Guidelines noted above and the <u>U.S.</u> Secretary of <u>the Interior'sInterior</u> Standards_for <u>Rehabilitation (see section 1.7).</u>⁺ This review may include a credit check on the applicant.

<u>1.</u>If a member of the HPC has or may have a personal or financial interest in a FIG application, the member will recuse him or herself from participating or voting on any application.

- 5.5) A notification letter will be sent to the applicantapplicants concerning the approval or denial of the application. A contract form will be included with the approval letter. Applicants have thirty (30) days from the date of the contract to apply for a building permit or have a plan in the Site Plan Review process, if required, for the approved work. Applicants must provide a copy of their building permit to the City's Community Development Department. Grant applications for Locally Designated Landmarks should include an application(s) for a Certificate of Appropriateness (COA) or a Minor Work Certificate of Appropriateness (MWCOA. COAs). COA's and MWCOAs MWCOA's are required for any type of exterior work on Locally Designated Landmarks. The FIG Design Guidelines provide a list of exterior work that qualifies as a MWCOA. If the proposed grant work is not listed as a MWCOA, a COA is required.
- 1.5.6) Contracts must be signed **<u>BEFORE</u>** any work begins. <u>Any work that starts prematurely before</u> a contract is fully executed by both the City and the applicant will render the FIG award null and void. In such cases, funds used by the applicant will not be reimbursed by the City.
- <u>1.5.7</u>) All approved work must be completed within <u>one (1) yearnine (9) months</u> of the date on the contract. Failure to meet this date may result in the loss of the grant. <u>See Section 1.6 below</u> for extension requirements.
- <u>1.5.8</u>) Upon project completion, copies of paid statements and canceled checks, <u>color photographs</u> along with photos of the completed work, <u>and a copy of the final Certificate of Occupancy</u> must be submitted to the City<u>of Greenville</u> to claim reimbursement. Failure to submit a reimbursement request along with paid statements and canceled checks, etc., within <u>six (6)</u>-months of the date of project completion may result in forfeiture of potential reimbursement funds.
- <u>1.5.9</u> The <u>FacadeFacade</u> Grant Coordinator, <u>(Community Development Department employee, or consultant,) and the SHPO staff (upon request) will inspect work completed and request checks to be issued for the amount of the grant or one-half the actual cost of the project, whichever is less, provided the work is accomplished in accordance with the agreement.</u>

<u>1.5.10</u> A building or qualified unit may receive no <u>more</u> than two (2) grant awards for the same façade within <u>three (3)</u> two consecutive fiscal years (July 1 – June 30), thereafter, applicants may apply

Increased the timeframe for repeat grant applicants from 2 to 3 years for grant funds for the same façade after <u>five (5)</u>two years.- For example, the front façade of a building receives a grant award for removal of a false front in January <u>2015</u>2000, and in <u>June</u> <u>2017</u>September 2000 the same façade of the same building receives a grant award to paint and install a canvas awning. This façade of the building is not eligible for additional grant funds until <u>July 2022</u>, the expiration of a <u>five (5)</u> - year period from the date of the last award.

1.5.11 The HPC will not participate in negotiations between the applicant and the contractor employed by the applicant. The applicant agrees to hold the HPC and City of Greenville harmless of any defects in workmanship, liability, damages, or any other costs relevant to this project.

1.5.12 All decisions made by the City Manager are final.

1.6 REQUESTING AN EXTENSION:

- 1.6.1) Applicants may be granted an extension, upon written request, if they have a compelling reason(s) based on extenuating circumstances for why they were unable to complete the work within the contracted period.
- 1.6.2) Upon transfer of a property or business from one <u>ownerparty</u> to another, the new property or business owner is eligible to assume an <u>active</u> façade grant award attached to that property, upon written request indicting that said property or business owner understands the terms of the FIG <u>Program</u> contract and will assume <u>allany</u> responsibilities <u>pertaining</u> therein. _Transfer of ownership of a property or business is not sufficient grounds, by itself, for an extension to be granted. <u>If; if</u> the previous owner failed to complete the work within the contracted period and the new property or business owner cannot provide a compelling reason(s) based on extenuating circumstances for why the work was not completed, an extension will not be granted. _However, the new property or <u>business</u>-owner would be encouraged to resubmit a grant proposal for the <u>facade.facade.facade.</u>

<u>1.6.</u> 3)

In the event that an application is granted an extension, the façade associated with that application will be considered to have received a grant award in the same grant cycle in which the extension was granted for purposes of determining whether a façade is eligible for additional future grants. For example, if an application was originally awarded funding in spring 20182008 and then was granted an extension through spring 20192009, the façade associated with that award would be considered to have effectively received its FIG ProgramFaçade Improvement Grant award during the spring 20192009 grant cycle. During the following Fiscal Year (which would begin July 1, 20192009), the applicant who had received the extension would then be eligible to apply for another façade grant for the same façade, but it would be considered the the second grant within two consecutive fiscal years (see above: Process for Receiving Grant, Section 1.5Item 10).

<u>1.7 FIGFACADE IMPROVEMENT</u> DESIGN GUIDELINES:

The following standards are to be applied to specific rehabilitation projects in a reasonable manner, taking into consideration economic and technical feasibility.

1.7.1 The Secretary of the Interior's Standards for Rehabilitation (36 CFR 67):

- 1) A property shall be used for its historic purpose or be placed in a new use that requires minimal change to the defining characteristics of the building and its site and environment.
- _____2) The historic character of a property shall be retained and preserved. The removal of historic materials or alteration of features and spaces that characterize a property shall be avoided.
- 3) Each property shall be recognized as a physical record of its time, place, and use. Changes that create a false sense of historical development, such as adding conjectural features or architectural elements from other buildings, shall not be undertaken.
- _____4) Most properties change over time; those changes that have acquired historic significance in their own right shall be retained and preserved.
- ____5) Distinctive features, finishes, and construction techniques or examples of craftsmanship that characterize a historic property shall be preserved.
- _____6) Deteriorated historic features shall be repaired rather than replaced. Where the severity of deterioration requires replacement of a distinctive feature, the new feature shall match the old in design, color, texture, and other visual qualities and, where possible, materials. Replacement of missing features shall be substantiated by documentary, physical, or pictorial evidence.
- 7) Chemical or physical treatments, such as sandblasting, that cause damage to historic materials shall not be used. The surface cleaning of structures, if appropriate, shall be undertaken using the gentlest means possible.
- 8) Significant archeological resources affected by a project shall be protected and preserved. If such resources must be disturbed, mitigation measures shall be undertaken.
- 9) ______New additions, exterior alterations, or related new construction shall not destroy historic materials that characterize the property. The new work shall be differentiated from the old and shall be compatible with the massing, size, scale, and architectural features to protect the historic integrity of the property and its environment.
 - _10) New additions and adjacent or related new construction shall be undertaken in such a manner that if removed in the future, the essential form and integrity of the historic property and its environment would be unimpaired.

1.7.2 Construction Methods and Materials of the Community Development Department

 Rehabilitation of a structure in the FIG eligibility area should be considered a contemporary solution, which respects the architectural¹)

 New construction, additions, and historical integrity of the entire building while retaining those elements that enhance the building.

 1)
 Remodelingremodeling of existing buildings should maintain established proportion

and spacing _____of window openings.

- ____2) The quality of building materials varies widely, and it is the quality of the finish materials and their application that determines compatibility. Use the highest quality facing materials possible. Materials that are compatible in quality, color, texture, finish, and dimension to those existing in the project area are encouraged.
- ____3) Color should coordinate with neighboring buildings. <u>MoreThe more</u> intense hues of a color are discouraged. The use of more than one vivid color per building is discouraged. The use of colors that are disharmonious with other colors used on the building or found on the adjacent buildings is discouraged. Contrasting colors that accent architectural details and entrances are encouraged.
- 4) The retention and repair of existing cornices is strongly encouraged whenever possible. The re-creation of missing cornices should be done with care, using historic photographs as a guide.
- Sign <u>regulations</u> for the <u>City of Greenville</u> central business district have been 5) developed to prevent visual clutter and to improve general visual quality. These regulations can be found in Title 9. Chapter 4. Article N of the City Code of OrdinancesWithin these guidelines, individuality and creativity are encouraged. Signs should relate to each other through quality, not necessarily through the use of uniform materials, lettering, or size. AcceptableAll signs are controlled by the City of Greenville's sign ordinance. Good signs have the following characteristics: legibility, clarity, attractiveness, _durability, and good placement. Most buildings are designed with a defined sign space. The location of signs of appropriate size in these spaces is strongly encouraged. Plastic, illuminated signs are strongly discouraged. Consider attached, flat, or hanging signs lit with outside direct lighting. All signs should meet code requirements for materials, size, projection, etc. Hanging or projecting signs or hand-painted window signs of good quality are encouraged. While signs must meet City Code requirements, individuality and creativity are still encouraged. (A sign(Sign permit may be required____check with a City zoning official).
- 6) Awnings should be related to the shape and color of the building. First floor awnings should terminate no higher than one (1) foot below the second floor windows. Metal canopies are strongly discouraged, and their removal and replacement with fabric awnings are strongly encouraged. If installed or retained, they should be designed or treated in a manner that adds to the visual quality of the building. Business related graphics or wording on awnings will be ineligible for funding. Business related graphics or wording located on a detachable valance or removable patch are allowed but are not eligible for funding. All awnings must meet code requirements for size, materials, projection, etc.

<u>1.8</u> GRANT FUND AVAILABILITY NOTIFICATION:

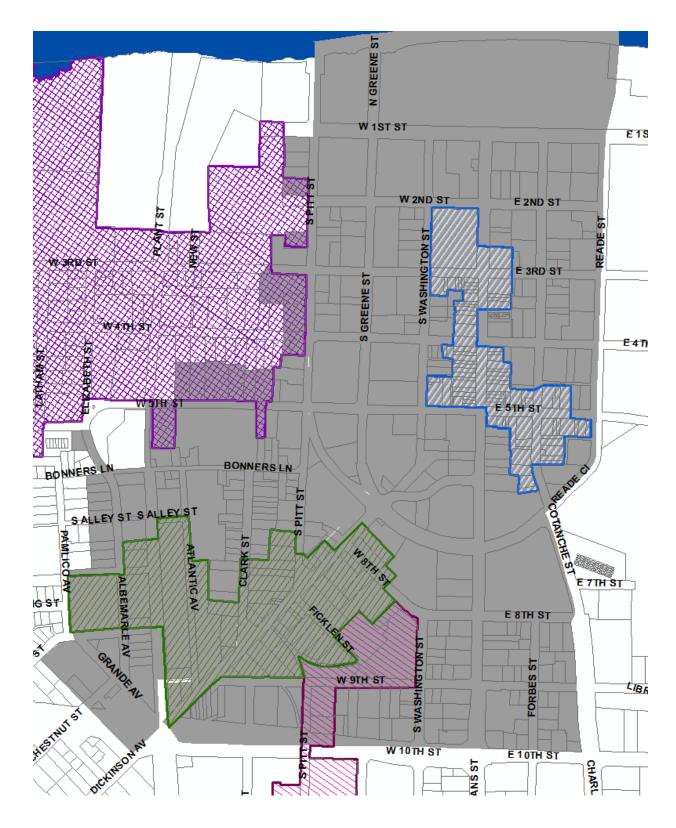
An advertisement will be placed in the City Page of <u>The Daily Reflector</u>, and fliers or postcards will be distributed to businesses within the grant area and Uptown Greenville to notify potential recipients that grant funds are available as provided for in the adopted city budget.

1.9 GRANT RECIPIENT PLAQUE OR SIGN:

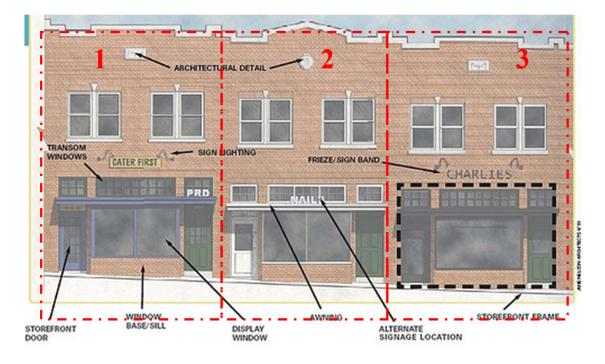
At such time as the City develops a program to promote awareness of the FIG Program, the City may provide FIG Program award recipients with plaques to affix to the FIG-funded façade. Added the ability to promote the program in the future with plaques to mount on walls of buildings which were improved with FIG grants



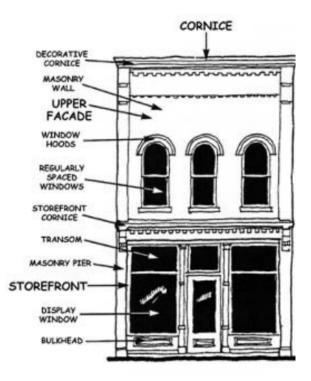
This is the new map showing the expanded eligible area.



Façade Improvement Grant: Eligible Areas (Shaded Gray)



One building, three eligible individually addressed bays.





City of Greenville, North Carolina

Meeting Date: 4/12/2018 Time: 6:00 PM

Title of Item: Discussion of Pr

Discussion of Process to bid out City's banking services

Explanation: Abstract: The City of Greenville uses Wells Fargo for the City's primary banking services. In order to explore new banking partners, the City would have to issue a Request for Proposals (RFP) and receive proposals from interested partners.

Explanation: Mayor P.J. Connelly requested an item be added to the agenda to discuss establishing an RFP to explore the City's current banking relationship. The City currently utilizes Wells Fargo for the majority of banking services. This includes, but is not limited to, General Banking, Investment Safekeeping, Purchase Cards, Online Transfers and Wires, and Check Issues. The City last issued an RFP in 2011 with a contract awarded to Wells Fargo. Periodically issuing RFPs for banking services helps the City insure that it receives the most value from their banking partner. The RFP process begins with the City establishing the criteria they want the banking partner to meet. Criteria will include operational needs such as which accounts the City will require, as well as services such as Remote Deposit Capture. The City also requires non-operational criteria such as Customer Service Level and Community Involvement. Once proposals are received, the selection committee will score all proposals and select the most qualified banking partner. Once the partner is selected and the contract approved by Council, the City will begin integrating with the new banking partner. The entire process is estimated to take 3-6 months and approximately 150 manhours.

Fiscal Note: Switching banking partners is not expected to have a fiscal impact.

<u>Recommendation:</u> Council discussion of the agenda item, as requested by Mayor Connelly.

Viewing Attachments Requires Adobe Acrobat. <u>Click here</u> to download.

Attachments / click to download



City of Greenville, North Carolina

Meeting Date: 4/12/2018 Time: 6:00 PM

Title of Item:	Discussion of removing small cell towers application fee
Explanation:	Abstract: Council Member William Litchfield requested that an item be added to the agenda to discuss removal of the small cell towers application fee.
	Explanation: According to Council Member Litchfield, this technology will provide better access for Greenville businesses and citizens. Additionally, Mr. Litchfield believes that the economic benefit from being an early adopter of this technology from the major wireless providers far outweighs the minimal fees associated with the application process.
	Should Council wish to eliminate the application fee for a Distributed Antenna System (DAS) equipment permit, the attached ordinance would accomplish this.
Fiscal Note:	No direct cost to discuss the issue.
	To date, \$8,700 in application fees have been collected. Under the current fee schedule, Mobility has paid \$700 for 2 nodes. Before the fee was changed in November 2017, fees were paid by FiberTech (\$6,000 for 12 nodes) and Mobility/Michael Hicks (\$2,000 for 4 nodes).
<u>Recommendation:</u>	Discuss removal of the small cell towers application fee as requested by Council Member Litchfield.

Viewing Attachments Requires Adobe Acrobat. Click here to download.

Attachments / click to download

Crdinance Repealing Small Cell Tower Application Fee from Manual of Fees 1077739

ORDINANCE NO. 18-

AN ORDINANCE REPEALING ORDINANCE NO. 17-060 (Captioned, "AN Ordinance AMENDING THE MANUAL OF FEES RELATING TO the APPLICATION FOR DISTRIBUTED ANTENNA SYSTEM (DAS) EQUIPMENT PERMIT")

WHEREAS, North Carolina General Statute § 160A-400.54 authorizes the City, in its discretion, to charge an application fee to process and review applications for collocated small wireless facilities for placement within City rights-of –way;

WHEREAS, Council adopted ORDINANCE NO. 17-060 imposing such an application fee on November 13, 2017 which reads as follows;

"That the Manual of Fees of the City of Greenville, North Carolina, be and is hereby amended by amending the fee for Application for a Distributed Antenna System (DAS) Equipment Permit in the Public Works Fees - Engineering section, which amendment reads as follows:

PUBLIC WORKS FEES

Account Number	Code	Service	Fee
010-01-55-00-000-000- 477003	ER	Fee for Application for a Distributed Antenna System (DAS) Equipment Permit	\$100.00 per facility for the first 5 facilities in an application, plus \$50 for each additional facility in an application, plus \$500 as a technical consulting fee for each application"

WHEREAS, Council, in its discretion, chooses to repeal the above referenced ordinance imposing the application fee;

NOW, THEREFORE, BE IT ORDAINED BY THE CITY COUNCIL OF THE CITY OF GREENVILLE, NORTH CAROLINA:

Section 1. Ordinance No. 17-060 is repealed in its entirety. To the extent the application fee imposed by Ordinance No. 17-060 has been placed in the City's Manual of Fees, such fee shall be removed from the Manual of Fees, and is of no effect.

ENGINEERING

Section 2: That all ordinances and clauses of ordinances in conflict with this ordinance are hereby repealed.

Section 3: Any part or provision of this ordinance found by a court of competent jurisdiction to be in violation of the Constitution or laws of the United States or North Carolina is hereby deemed severable and shall not affect the validity of the remaining provisions of the ordinance.

Section 4. This ordinance shall become effective immediately upon adoption.

This the 12th day of April, 2018.

P.J. Connelly, Mayor

ATTEST:

Carol L. Barwick, City Clerk



City of Greenville, North Carolina

Meeting Date: 4/12/2018 Time: 6:00 PM

<u>Title of Item:</u>	Discussion of additional funds for workforce development initiatives at Pitt Community College
Explanation:	Council Member Kandie Smith requested an item be added to the agenda to consider the appropriation of additional funds for workforce development initiatives at Pitt Community College (PCC). Currently, \$6,500 is identified for workforce development. Council Member Smith would like an additional \$3,500 appropriated, for a total amount of \$10,000.
Fiscal Note:	If Council wishes to add \$3,500 for workforce development initiatives at PCC, the funds are available in the 2017-2018 Contingency Funds, which has a current balance of \$30,000.
<u>Recommendation:</u>	Discuss the issue as requested by Council Member Smith.

Viewing Attachments Requires Adobe Acrobat. <u>Click here</u> to download.

Attachments / click to download